

POLICY REPORT DEVELOPMENT AND BUILDING

Report Date:February 24, 2014Contact:Brian JacksonContact No.:604.873.7034RTS No.:010175VanRIMS No.:08-2000-20Meeting Date:March 12, 2014

TO:	Standing Committee on City Finance and Services
FROM:	General Manager of Planning and Development Services
SUBJECT:	Downtown Eastside Local Area Plan

RECOMMENDATION

- A. THAT Council approve the *Downtown Eastside Local Area Plan* ("the Plan") as contained in Appendix A, and thank the Co-chair organizations (Building Community Society and Downtown Eastside Neighbourhood Council) and the Local Area Plan Process Committee members for their outstanding commitment and support over many voluntary hours to help create the Plan.
- B. THAT Council direct staff to proceed with the implementation of the Plan, including the implementation strategies and Action Plan described in the Plan and contained in Appendix B.
- C. THAT Council direct the Managing Director of Social Policy and Projects to report back in three years on the Social Impact Assessment (SIA) indicators, as outlined in Chapter 18 Implementation of the Plan, to monitor the pace and impact of neighbourhood change in the DTES;

FURTHER THAT Council thank the more than 600 low-income, vulnerable residents and more than 16 community organizations, along with the SIA Reference Group of the DTES LAPP Committee for their assistance in conducting the SIA that includes a community asset mapping study.

D. THAT Council approve the *Rezoning Policy for the Downtown Eastside*, as contained in Appendix C, to provide guidance for the intensification of the Downtown Eastside to meet the long term need for housing, job space, and the provision of public benefits and amenities, and rescind the *Interim Rezoning Policy during the Preparation of the DTES LAP*.

- E. THAT the General Manager of Planning and Development Services be instructed to make application to amend the *Downtown Official Development Plan*, generally in accordance with Appendix D, as follows:
 - i. Replace the definition of "social housing" to align with the definition in the Vancouver Development Cost Bylaw (see Appendix N)
 - ii. Strike the definition of "low-cost" housing;
 - iii. Add the definitions of "secured market rental housing" and "micro dwelling unit";,
 - iv. Increase ground floor commercial ceiling heights, and provide height and density incentives for social and secured market rental housing in Victory Square at the discretion of the Director of Planning or the Development Permit Board.

AND FURTHER THAT the application and By-law be referred to a Public Hearing;

AND FURTHER THAT the Director of Legal Services be instructed to prepare the necessary By-law for consideration at the Public Hearing.

- F. THAT the General Manager of Planning and Development Services be instructed to make application to amend the *Downtown Eastside Oppenheimer Official Development Plan* (DEOD ODP), generally in accordance with Appendix E, as follows:
 - i. Update the ODP preamble and goals to reflect the Plan;
 - ii. Replace the definition of "social housing" to align with the definition in the Vancouver Development Cost Bylaw (see Appendix N);
 - iii. Add the definitions of "secured market rental housing" and "micro dwelling unit";
 - iv. Update the existing bonus density mechanism to:
 - (a) Consider bonus density over the base of a floor space ratio (FSR) of 1 for 60% social housing units, with the balance to be 40% secured market rental housing units, with additional bonus density over current maximums in sub-area 1 for corner sites, and in sub-areas 2, 3 and 4 for projects where all residential units are social housing.
 - (b) Allow a moderate amount of bonus density in all sub-areas for expansion of existing industrial and commercial uses without requiring social housing.
 - v. Update FSR exclusions for exterior walls in sub-areas 2, 3 and 4, to address previous omissions related to updates to the Vancouver Building By-law.

AND FURTHER THAT the application and By-law be referred to a Public Hearing;

AND FURTHER THAT the Director of Legal Services be instructed to prepare the necessary Bylaws for consideration at the Public Hearing.

G. THAT the General Manager of Planning and Development Services be instructed to make application to amend the *Single Room Accommodation Bylaw*, generally in accordance with Appendix F, to delegate Council authority to the Chief Housing Officer for certain types of applications and to improve administration of the By-law through various housekeeping amendments.

AND FURTHER THAT the application and By-law be referred to a Public Hearing;

AND FURTHER THAT the Director of Legal Services be instructed to prepare the necessary By-law for consideration at the Public Hearing.

- H. THAT Council support the implementation of the Single Room Occupancy Hotel Strategy as aligned with the recommendations of the SRO Task Force as follows:
 - Reaffirm the program to provide grants (\$5,000 per door) to non-profit societies to upgrade rooms designated under the Single Room Accommodation By-law to include private bathrooms and cooking facilities (\$200,000 was approved as part of the 2014 Capital Budget).
 - ii) Direct staff to implement an information campaign to educate tenants and landlords on their rights and responsibilities in relation to City By-laws and the Residential Tenancy Act.
 - iii) Approve in principle a \$40,000 for a one time grant to a non-profit society with expertise in mediating landlord/tenant conflict (source of funds: 2014 Community Services operating budget) and to provide assistance to SRO tenants through the Residential Tenancy Act arbitration process. (The approval of such grant to a non-profit society will be the subject of a future report to Council.)
 - iv) Direct staff to request the Residential Tenancy Branch to create a separate SRA category under the Residential Tenancy Act to provide for:
 - (a) Enhanced requirements related to guest fees.
 - (b) A review of the process and procedures related to evictions under the governance of "program agreements" used in SRO supportive housing projects in relation to the Residential Tenancy Act.
 - (c) Consideration of aligning rent increases to the room as opposed to the tenant.
 - v) Direct staff across the City to continue using an integrated enforcement approach to achieving compliance with City By-laws, including the Single Room Accommodation By-law and pursue prosecution and injunctions for owners and operators that do not comply in a timely manner.
- THAT the General Manager of Planning and Development Services be instructed to make application to amend the Zoning and Development Bylaw to permit, at the discretion of the Director of Planning, consideration of micro dwelling units that are new, selfcontained and secured rental in the Downtown Eastside Oppenheimer District, HA-1 and HA-1A (Chinatown), HA-2 (Gastown), Downtown District C-2 (Victory Square), FC-1 (North of National Avenue), RT-3, and areas C, D and E in the Rezoning Policy for the Downtown Eastside and generally in accordance with Appendix G;

AND FURTHER THAT the application and By-law be referred to a Public Hearing;

AND FURTHER THAT the Director of Legal Services be instructed to prepare the necessary By-law for consideration at the Public Hearing; AND FURTHER THAT staff be directed to evaluate the feasibility, opportunities and impacts of expanding micro dwelling units, as well as opportunities to expand housing diversity for family units (e.g. 3-bedroom units), in other areas of the city.

- J. THAT Council approve the *Micro Dwelling Unit Policies and Guidelines*, generally as outlined in Appendix H.
- K. THAT Council approve the Policies and Guidelines for Upgraded Rooms Designated Under the Single Room Accommodation By-law as generally outlined in Appendix I.
- L. THAT Council approve the text amendment to the *Parking By-law* to permit, at the discretion of the Director of Planning, pay-in-lieu for residential parking in HA-1A (Chinatown South), generally in accordance with Appendix J.
- M. THAT Council extend the Interim Liquor Policy for the Downtown Eastside, generally as outlined in Appendix K.

REPORT SUMMARY

This report provides an overview of the Downtown Eastside Local Area Plan ("the DTES Plan") and amendments to other City bylaws and guidelines to implement the Plan. This neighbourhood has experienced transformation, development change and associated social, health and economic pressures as a result of many complex and compounding local, regional and national factors. In light of these pressures, Council directed staff in 2012 to prepare a plan that builds on the past 20 years of social and development policy and guides future private and City investment and partnerships towards achieving integrated developments that meet the needs and priorities of the whole community.

The Plan provides a clear but flexible framework to guide positive change, development and public benefits in the Downtown Eastside, in consideration of long-range and shorter-term goals. It strategically aligns core community values, city objectives, and sound planning principles to provide clarity and certainty about where and how new growth will be managed using an innovative approach that has been supported by the community.

The Plan will provide a framework that maintains the Downtown Eastside's distinct character, improves housing choice and current housing conditions, encourages supports to individuals living with mental health and addictions, helps to revitalize local business areas, makes it easier to get around, protects important heritage assets, begins to better support local creativity and cultural expression, and puts in place a strategy for renewing and upgrading cherished community facilities.

COUNCIL AUTHORITY/PREVIOUS DECISIONS

- 2003: Single Room Accommodation Bylaw
- 2005: Council Approved DTES Housing Plan
- 2005: Homelessness Action Plan
- 2007: Supportive Housing Strategy
- 2010: Council Requested Community Plans Review
- 2010: Council Directed Social Impact Assessment to assess the effects of new developments on the existing low-income community in the Downtown Eastside

- 2011: Council Approved Historic Area Height Review: Policy Implementation (except for the DTES portion outside Chinatown), and establishes a Local Area Planning Process Committee and requests the Social Impact Assessment be conducted
- 2011: Greenest City 2020 Action Plan
- 2011: Housing and Homelessness Strategy (2012-2021)
- 2012: Council Approved Downtown Eastside Local Area Plan Framework, Interim Rezoning Policy, and Development Management Guidelines
- 2012: Council Approved Chinatown Neighbourhood Plan and Economic Revitalization Strategy
- 2012: Mayor's Task Force on Housing Affordability: Bold Ideas Towards An Affordable City
- 2012: Transportation 2040 Plan
- 2103: Mayor's Task Force on Mental Health and Addictions
- 2013: Council directed staff to proceed with the completion of the Downtown Eastside Local Area Plan process with an extended timeline to January 31st, 2014 (further extended by the City Manager to March 12th), extended the Downtown Eastside Interim Rezoning Policy and Development Management Guidelines until the adoption of the Plan, and enactment of related zoning and bylaw amendments.

CITY MANAGER'S/GENERAL MANAGER'S COMMENTS

The Plan is the second of four new community plans to be considered by Council, preceded by the West End and to be followed by Marpole and Grandview-Woodland. These new plans are being prepared using a new approach guided by four themes:

- 1. Addressing global, regional and city wide challenges.
- 2. Shaping development and setting public amenity priorities.
- 3. Enhancing and diversifying public involvement.
- 4. Quicker, more flexible planning and consultative processes.

The planning process offered an innovative approach to meaningful and broad based consultation to ensure the engagement of low-income community and other vulnerable groups. The Plan was prepared with the input from a Local Area Planning Process (LAPP) Committee, which was representative of the rich diversity of DTES residents and community stakeholders and co-chaired at the request of Council by two leading organizations in the DTES - Building Communities Society and the Downtown Eastside Neighbourhood Council. The planning process involving the committee volunteering over 470 person hours, with a variety of opportunities and new ways to share opinions. The hard work and commitment by the committee over the last two years are applauded and sincerely appreciated.

This plan advances Council's intent, established in the approved Planning Framework, to establish a 30 year vision and the related plan that provides clarity and certainty about where new growth will occur, what the growth will look like, and how it contributes back to the community. The plan is aligned to the framework of the Healthy City Strategy which includes strategic themes based on internationally recognized population health outcomes including: adequate income, housing, food, vocational opportunities, and healthy environments that are necessary for optimal health and well-being.

The Plan is innovative and proposes an inclusive approach to improve the lives of all those who currently live in the area, including low-income and middle-income residents, the

homeless, seniors, women, children and families. The Plan is an opportunity to provide solutions to some of the city's most challenging issues, and some of the city's most vulnerable residents who are living with mental health and addictions. The Plan is also intended "to enhance and accelerate a strategy to implement the Council's 2005 DTES Housing Plan" thereby improving the diversity of affordable market and non-market housing options in the neighbourhood.

The Plan seeks to create more housing choice through achievable and aggressive housing targets and policies (both inside and outside the neighbourhood), while protecting the heritage character and scale of this part of the city, allowing height in specific locations to support public benefits. Local economic development strategies are focussed on retention of existing business, enhancement of social enterprise, enabling the success of growing clusters of small innovative businesses competing in the global tech economy, and enhancing opportunities for local job growth particularly for DTES residents. These initiatives will also be linked to strengthening commercial corridors (particularly Hastings Street) as a mixed-use corridor and a locally-serving retail street, connecting neighbourhoods across the city.

The General Manager of Planning and Development Services RECOMMENDS approval of the foregoing.

REPORT

Background

In January 2011, City Council created the DTES LAPP Committee co-chaired by the Building Community Society (BCS) and the Downtown Eastside Neighbourhood Council (DNC) with twenty-nine representatives from a broad range of stakeholders, including Aboriginal, community, and business groups, housing and social service providers, as well as low-income and middle income residents. A key guideline for the process was the Terms of Reference for the LAPP Committee, setting out roles and responsibilities of the members and city staff. (The Terms of Reference are appended to the Plan).

The purpose of the LAPP Committee was to enhance and accelerate the planning process, to help staff prepare the Plan, including a strategy to implement the DTES Housing plan. The LAPP co-chairs were required to ensure all sectors of the community had an opportunity to participate. Extensive efforts were taken to reach out to the broader community, general public and stakeholder organizations outside the LAPP Committee.

On January 24, 2012, Council approved the Planning Framework for the Downtown Eastside Local Area Plan. Planning work was initiated in March of that year and unfolded in four phases over a total of 25 months:

Phase 1 - Values (March to December 2012)

• Identifying community ideas, interests and opportunities for the Plan, which formed the core community values (see below).

Phase 2 - Plan Directions (January to August 2013)

- Gathering input on the emerging plan directions.
- Refining plan directions.

Phase 3 - Drafting the Plan (September 2013 to January 2014)

- Further refining directions with additional community input.
- Creating the draft Plan

Phase 4 - Plan to Council (February to March 2014)

• Presenting the draft plan for final public consideration and to Council for approval.

The public process related to the development of the Plan has involved more than 5,065 participants (note: this number includes participants that may have attended multiple events), and intensive engagement with the LAPP Committee with members investing over 470 hours of volunteer time. A wide range of representation was achieved during the extensive consultation and roundtables including youth, seniors, low income and middle income, families and single residents. The input from the LAPP Committee involved intense and extensive conversations about the challenges and key issues affecting residents, including focussing on the social, health, economic circumstances and safety of the vulnerable groups.

In parallel to the actual Plan, a Social Impact Assessment study (SIA) was also carried out on the instruction of Council and supported by the LAPP Committee Terms of Reference as a priority of the planning process. During the community input phase participants identified places and things that were most important to them (assets) and things they felt the neighbourhood lacked (gaps). The physical assets were mapped and the intangible assets and gaps were listed. The participants also expressed their hopes and fears about development and change. The consultation was made possible through the participation of over 600 lowincome residents from vulnerable groups and partnership with 16 community organizations. The SIA was most helpful in shaping the plan's strategies and policies towards meeting the needs of the community and achieving their desired future. Key outcomes of this process are the Social Impact Objectives, the Social Impact Management Framework, identification of community assets and the SIA Monitoring Indicators (see Chapter 18.0 Implementation in the SIA Plan) which are essential for guiding the management of change and development going forward in the DTES.

Downtown Eastside Planning Process



In creating the Plan, the traditional approach to planning was used with the first stage involving the review of input from the LAPP Committee and the public about the existing situation, identifying key issues and important assets. This was followed by several planning workshops and Round Tables with committee members, stakeholders and public to formulate emerging directions with alternative proposals to address the key issues. Finally the draft policies and action plan were prepared as a draft plan for feedback from the LAPP Committee and public. Staff utilised a number of traditional and innovative engagement techniques to facilitate public involvement over the 25 month planning process. A summary of comments and input received from the communities is outlined in section 3 below.

"Action while Planning" Initiatives

Staff partnered with community-based organizations, local businesses, post-secondary institutions, and stakeholders to undertake six 'Action While Planning' initiatives. These social and economic development initiatives got underway during development of the plan and will create employment opportunities for DTES residents in local industries; facilitate cross-cultural food education; foster connections between seniors and youth; improve food security for seniors and low-income residents; increase access to indoor arts and cultural performances; create opportunities for local artists; provide skills training for local residents; provide affordable kitchen access and culinary food experience for low-income residents and students; increase access to green space/the outdoors and provide recreational activities. The various initiatives are described below:

DTES Commercial Corridor Retail Strategy

In partnership between the DTES team, the SFU Centre for Sustainable Community Development and SFU Urban Studies program is coordinating a workshop series on what a retail revitalization strategy for commercial corridors like Hastings Street could look like and how it could be achieved. Commercial corridors like Hastings, Main, and Powell Streets, and adjacent industrial lands play a vitally important role in the innercity communities and will be pivotal sites for the implementation of the LAP especially in light of revitalization efforts and development pressures.

Carnegie Centre Theatre upgrades

The grant for renovations and upgrades to the Carnegie Community Centre theatre enables continued engagement and accessible arts and cultural services in the DTES. The theatre in the 110-year-old heritage building is the heart of a wide spectrum of uses, including community-based and professional arts and cultural performances, workshops and ongoing programs, educational and political forums, town hall meetings, memorials, presentations of all kinds, film showings, annual World AIDS Day and other health education events, etc.

Chinatown Keefer Community Garden Project

The Keefer Community Garden Project is reducing the intergenerational gap between Chinese-Canadian seniors and youth by inviting Chinese elders to share their agricultural and culinary knowledge with a growing community of engaged Chinese-Canadian youth. This project involves the construction and programming of a community-garden, as a collaboration of community-based organizations and

local business, and will include interpretation and programming related to growing and cooking with traditional Chinese vegetables.

Vancouver Buddhist Temple Vertical Garden Project

This initiative seeks to create a vertical garden on the side of the Vancouver Japanese Buddhist Temple and providing programming to bring members of the community together to install the garden, plant, care for and harvest crops, and prepare the resulting produce. Many of the Vancouver Buddhist Temple members are elderly and their involvement with temple is their primary social interaction with their peers and other members of the community. Involvement in the vertical garden reduces social isolation, while providing educational opportunities, and increase food security for participants.

Vancouver Community College Incubator Kitchen Project

The initiative was developed in partnership with City staff, Vancouver Community College, and local business. It leverages existing relationships and coordinates activities within a central and underutilized facility to create an innovative "incubator kitchen", supporting culinary education and emerging food services business development along with









providing training opportunities for low-income residents.

DTES Street Market

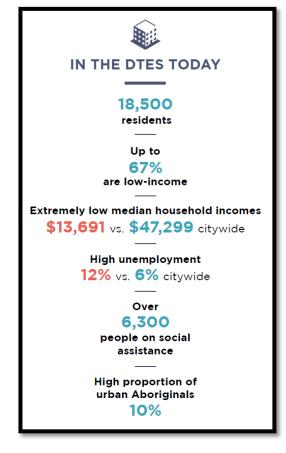
The capital funding was allocated to the DTES Street Market to assist with site upgrades on a future new site. The DTES Street Market provides opportunities for low-income residents to earn a survival livelihood through safer vending opportunities and part-time employment. This significant weekly event also builds community capacity by bringing residents together to coordinate the operations of the market and vendors.



Strategic Analysis

1.0 Community Context

With some of Vancouver's oldest neighbourhoods and the historic heart of the city, the DTES has a unique and diverse character, with mixed income residents living in several areas that are rich in history. The DTES is also strongly connected to its founding Aboriginal communities (including the Musqueam, Tsleil-Wauthuth and Squamish First Nations), Japanese Canadians, Chinese Canadians, and other ethnic and cultural groups. The uniqueness of DTES also stems from the early settlements in the areas of Gastown, Powell Street (Japantown) Oppenheimer, Chinatown and Strathcona, with their distinctive lowto medium-rise buildings and smaller scale architecture linked to the diverse communities and their cultural aspirations over time. The DTES is located on land that Aboriginal communities consider unceded Coast Salish territory and has been the urban home of many Aboriginal communities for generations. Many elements of Canadian history are rooted in the diverse communities of the DTES - the Chinese Head Tax, the displacement and internment of the Japanese Canadian community during World War II, the displacement of First Nations and the residential school policy.



1.1 A Community of Diverse People

The community has considerable diversity; there are residents on social welfare, seniors on pension, children and youth, working poor and middle income families, couples and singles of all ages living in a range of housing. Residents are proud and value the sense of belonging and feelings of acceptance experienced in the area. Many residents struggle with complex challenges, including homelessness and affordable housing, unemployment, physical disabilities, mental health and addictions issues. The area has numerous non-profit organizations, faith-based and spiritual organizations, service agencies, and community groups offering critical support to these communities.

It was estimated in 2011 that 18,477 people lived in the neighbourhood. Based on the 2006 Census, the Oppenheimer District accommodated 6,108 (33%) people, followed by 5,760 (31%) living in Strathcona, 2,457 (13%) in Gastown, 2,103 (12%) in Victory Square, 1,277 (7%) in Chinatown, 552 (3%) in the Industrial Lands and 220 (1%) in Thornton Park. Further details are set out in the Local Area Profile prepared in 2013.

More than half of the residents of the DTES are lowincome, dependent on welfare support, pensions, charitable and social services. Rising rents and living expenses directly affect the nutrition and health of residents. There are several vulnerable groups including Aboriginal communities, children, women, youth, drug users, homeless, people affected by mental health and addictions, disabled, seniors and sex workers. Adding to this is the high percentage of

seniors and a majority of the residents over the age of 45 years. The population includes

many creative people engaged in the arts and cultural fields, with many employment opportunities existing in the creative industries.

The population has grown by 10% over the last 10 years (at the same rate as the rest of the city). Through the changes proposed in the Plan, and if this trend continues, there is potential for growth which will drive need across a range of housing types for a


future population of approximately 28,000 to 30,000 by the year 2041 (from the current population of 18,500). The ability to meet the housing needs will be dependent on a number of considerations, including support from senior levels of government to enable housing development and the future housing market.

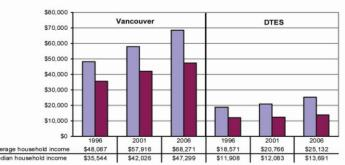
According to 2006 census data, 52% of DTES residents, some 9,600 people are aged 45 or older compared to 39% and 224,915 in the whole city. Seniors make up a significant group with 4,000 (22%) aged 65+ or more, compared to 75,990 (13%) in Vancouver as a whole. Some 1955 (or approximately 10%) of residents are children and youth compared to 103,415 (18%) in Vancouver as a whole.

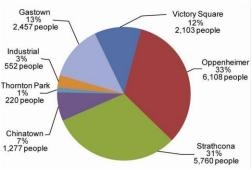
The people of the DTES have the lowest median household income (\$13,691 per annum) in the city - for the rest of the city the median household income is \$47,299 per annum. This is a reflection of the large proportion of DTES residents on welfare, pensions and other forms of assistance. Poverty and safety present significant challenges to the community's health, social wellbeing and resilience as a whole.

Over half of DTES residents speak English as their primary language, and Chinese (including both Cantonese and Mandarin) is the next most frequent language spoken at home.

1.2 A Community of Diverse Neighbourhoods







And a bit of the state state

DTES comprises seven distinct sub-areas, including Chinatown, Gastown, Oppenheimer District, Victory Square, Strathcona, Thornton Park and the Industrial Lands (see map below).

Map of DTES Sub-areas

The diversity is reflected in the unique housing characteristics of the neighbourhoods ranging from Single Room Occupancy (SRO) hotels to social housing, market condominiums and single family homes. As well, diversity is apparent in heritage character, built form and the complex economic mix from informal to formal small and global scale businesses and industries. In addition, the area has many faith-based spiritual organizations, social, health and housing service providers, and agencies providing valuable support and assistance to the residents.

The neighbourhood also has a complex local 'informal economy' related to the survival livelihoods of at least half of its residents who are dependent on welfare and pensions. Limited skills and barriers to employment are being experienced by those who would like to have more meaningful employment or start their own business ventures. This is particularly the case for Aboriginal youth who traditionally secure part-time, low paying work and find it difficult to secure opportunities in more stable, higher-paying administrative, technological or professional-oriented sectors.

The DTES local economy is increasingly linked to the regional and global economy with opportunities presented by its proximity to downtown, industrial premises, and road, rail and adjacent port infrastructure. In addition, the relatively low rents and the older, unique spaces are very attractive to small start-up entrepreneurs in the new economy. Added to this high accessibility is the significant heritage value of the oldest neighbourhoods which provides potential to promote the mixed-use commercial environment, digital and animation activities, creative economy, retail products and services in an authentic heritage context (Gastown, Chinatown, Railtown, Strathcona and Japantown).

1.3 A Community of Diverse Values

The future vision is that the DTES will continue to be a neighbourhood of communities providing sustainable, safe and healthy places for everyone to live and work. These communities will continue to value and cherish unique characteristics, including diversity, economic mix, culture and heritage. The neighbourhood will be made up of mixed-income

communities with a range of affordable housing options (including social housing) for all residents, local serving commerce, social services and cultural activities where all feel welcome, valued and at home.

To achieve this vision, the Plan strives to ensure that the uniqueness of the DTES is recognized, and special tools and approaches are created to achieve a healthy neighbourhood for all. The Plan also endeavours to maintain the existing neighbourhood character and revitalize the area without displacement of residents, particularly low-income residents. Additional principles provide the overall foundation for the Downtown Eastside Local Area Plan.

- 1. **Neighbourhood Development:** Ensure that the neighbourhoods maintain their distinct character.
- 2. Housing: Provide more affordable housing choices for residents, both inside the DTES and across the City.
- 3. Local Economy: Assist the formal economy connect to local needs and local livelihoods with special emphasis on community economic development.
- 4. **Health and Well-being:** Enable residents' access to primary health and social support needs to improve community and individual safety (particularly vulnerable children and for women involved in sex work), access to nutrition, mental health, addiction and other health supports.
- 5. Art, Culture and Heritage: Ensure that the arts, cultural, and heritage assets of the area are identified, recognized, celebrated and protected and the creative economy is strengthened with opportunities for local art and artists.
- 6. **Transportation:** Promote accessibility, efficiency, and safety for all (especially for those who are disabled and physically challenged), with improved access to transit.
- 7. **Parks and Public Open Space:** Enable all residents to feel at home in their neighbourhood.

2.0 Summary of the Local Area Plan

The Plan policies are designed to achieve a thoughtful balance that supports the continued development of a mixed-income community in the DTES without displacing Vancouver's most vulnerable citizens. The proposals for each neighbourhood are shown on the map below.

2.1 Well-being:

The well-being of DTES residents is central to this plan. The Plan works to create an enhanced sense of inclusion and belonging and safety for all, with a focus on greater safety for women, children and seniors. In the short-term (within five to ten years), access to mental health and addictions supports will be improved. Over the next 30 years, new childcare spaces will be created along with a renewal strategy for social facilities and non-profit space and liveability and community accessibility improved. The Plan also prioritizes securing critical community assets (including affordable healthy food, showers, social service agencies, safe and friendly gathering spaces and shelter) that the existing residents need to thrive.

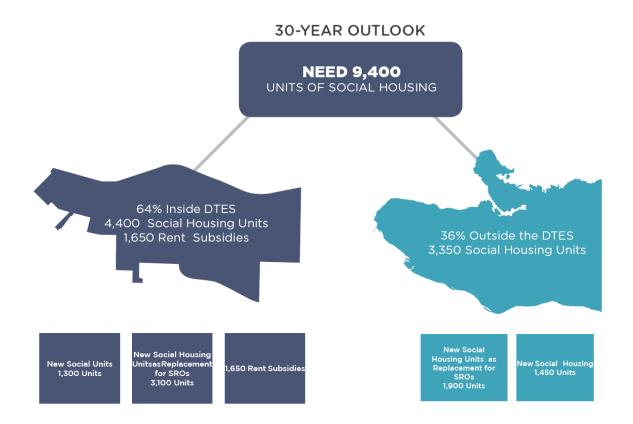
2.2 Housing:

Strongly connected to well-being and health is the affordability, choice and condition of housing in the DTES which will be improved over the next thirty years. The DTES has the

highest housing need of any community in Vancouver due to high numbers of homeless, lowincome singles living in SRO rooms in poor condition and other low-income singles and families paying more for rent than they can afford in the private rental sector. The table below shows the need for social and supportive housing in the DTES is approximately 9,400 units over the life of the Plan, reflecting both existing need and a share of future growth.

Homeless Population	730
Single Room Occupancy Rooms Needing Replacement	5,000
Core Need Singles not in SRO	1,000
Core Need Families not in SRO	650
Core Need Households through Population Growth	7,400
TOTAL SOCIAL AND SUPPORTIVE HOUSING NEED	9,400 UNITS

Over the next 30 years, approximately two-thirds of the need will be met within the DTES and one-third outside. This need will be achieved through the construction of new units, replacing the City's and other non-profit SRO rooms with self-contained social housing units, and working with senior governments to provide income and health supports to individuals in the private rental sector. Creating housing both inside and outside the community will maximize housing choice.



The Plan will achieve housing diversity and social sustainability through the provision of a range of affordable housing choices for all incomes in the DTES, including social housing, secure market rental and affordable homeownership options. Each of the DTES sub-areas has a unique contribution to make to the housing objectives. In particular, the DEOD which has traditionally been a rental area will continue this role and the new requirements which are designed to enable the ability to address the current and future affordable housing needs: requirements for 60% social housing and 40% secured market development above current zoning permissions and the allowance for new smaller units to a minimum of 250 square feet (subject to ensuring the design adheres to guidelines and policies to ensure livability).

Given the high number of individuals that are homeless in the DTES, it is also important to maintain shelter capacity to ensure individuals are able to come inside and maintain their connection to services. The Plan will provide housing choice inside and outside the DTES community for the homeless and other low-income singles and families, and connect provincially-funded income sources and mental health and addiction supports to vulnerable DTES residents, so they can live in their choice of housing and neighbourhood. This plan provides a platform for senior governments to contribute funding to build social housing, improve social and health conditions and affordability.

SROs will also continue to play an important role in the community. Poor conditions and increasing rents are well documented not only by City staff, but also by community-based organizations (for example see the Carnegie Community Action Project's latest report "*No Place to Go: Losing Affordable Housing and Community*"). To better understand the impact on tenants, SRO Task Force members directed staff to conduct eleven SRO tenant workshops with over 160 tenants that highlighted the key challenges facing tenants. In addition, staff

conducted interviews with over 700 tenants as part of the SRO demographic survey including a landlord survey to better understand SRO rents and vacancies. The Task Force findings shaped the SRO and SRA By-law recommendations in this report, which aim to maintain or improve livability through the upgrading of the existing stock while minimizing room loss and maintaining or improving affordability. This will be achieved, in part, by not requiring a minimum room size for upgrades that include cooking facilities and private bathrooms.

2.3 Local Economy:

The Plan strives to enable an inclusive, mixed local economy focused on retaining existing businesses, attracting new businesses which fit into the neighbourhood and creating local employment opportunities. It emphasizes the need for enhanced local-serving retail, training and support for youth and job seekers and innovative social enterprise. In the next thirty years, vibrant retail centres with new business opportunities will be created along commercial corridors and the livelihoods of residents will be strengthened and community assets retained.

Victory Square will be a focus area for commercial activity and educational institutions with the continued encouragement of retail activities along main shopping streets. The existing mixed-use nature of Gastown will be strengthened within a vision of a complete 'live-work' community, and a focus on specialty retail and restaurants. In Chinatown, the focus will remain on economic revitalization particularly in retail centres along Pender and Keefer (as per the Chinatown Economic Revitalization Strategy, 2012). In the DEOD, there will be a focus on retaining community assets and securing affordable local-serving retail and food outlets while guiding retail and restaurant investment toward local neighbourhood fit.

Powell Street (Japantown) will be revitalized as a retail centre to reflect the unique heritage character of the area. In Strathcona, along the Hastings Street corridor, new development will contribute towards mixed-use, locally-serving retail centres. Local corner stores will be encouraged in residential areas where appropriate.

Industrial lands in the DTES will continue to be conserved for industrial uses and job creation, with an aim to maximize opportunities for existing and new enterprise, and support the Port as a key economic driver for the region. As a unique part of the industrial area, Railtown zoning will be reviewed for potential changes to support additional office use, in order to align with the evolving cluster of high-tech and digital technology related small businesses in the area.

2.4 Transportation:

The plan will make walking more convenient and safe, especially for seniors, school children and residents with mobility challenges. Walking and cycling routes will be added and connections improved. Transit and transit amenities will be prioritized. Efficient goods movement and loading facilities will also contribute to the local economy. Access to parks, open space, public gathering spaces and nature are also important aspect of this plan.

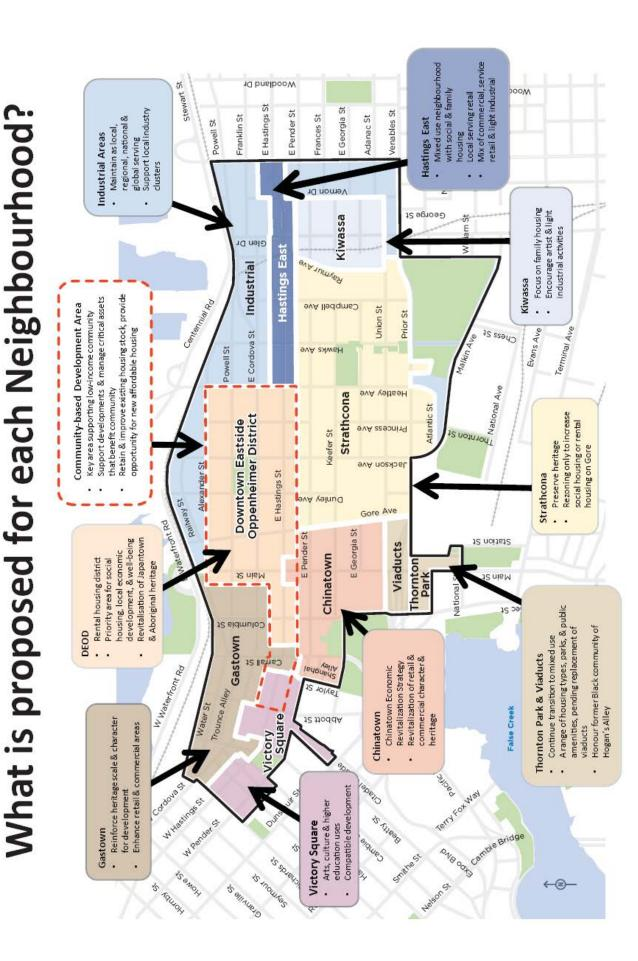
2.5 Arts and Culture:

The DTES has a significant creative community and arts and culture are very important to residents of the DTES. The Plan will create more affordable, accessible cultural spaces and community events. Opportunities for local artists and their ability to participate in the creative economy will also be improved.

2.6 Heritage:

The neighbourhood is rich with heritage resources and assets which include not only buildings and places but people as well. Policies to further identify, conserve and celebrate physical and intangible heritage assets are a priority. Community initiatives to conserve Aboriginal, Japanese-Canadian, and Chinese-Canadian heritage will be supported and enhanced.

2.7 *Place-making and Built Form:* Finally, the Plan encourages well-managed growth and development with necessary community place-making and public realm improvements. An innovative Social Impact Management Framework is proposed, primarily linked to a Community-based Development Area to conserve identified community assets, and incentivize a good neighbourhood fit for new developments and businesses. The following map summarizes the overall objectives in the Plan for each neighbourhood.



3.0 Consultation Summary

3.1 Public Engagement

In order to ensure broad participation across the neighbourhood, the staff and LAPP Committee worked together to hold engagement events, meetings and open houses. These public engagement activities have included:

- Open Houses thirteen, including sharing information, emerging plan directions, and most recently, the proposed plan.
- LAPP Committee meetings fifty-eight bi-weekly meetings served as a platform where members provided unique insight into the neighbourhood and shared ideas about its future.
- 'What are we Hearing' event to share the wealth of ideas generated by the LAPP Committee, stakeholder organizations, and the public with the broader Downtown Eastside community using display Strathcona Community Centre boards and other materials.
- Roundtables nine roundtable planning sessions where the LAPP Committee and representatives from stakeholder organizations discussed key issues. The sessions focussed on four themes: Our Places, Our Livelihoods, Our Homes, and Our Well-being.
- Attending community events outreach and information sharing at events such as Powell Street Festival, McLean Park Canada Day Celebrations, Strathcona Harvest Festival, and the ALIVE women and children's Festival.
- Aboriginal Place-making workshop -Design workshop with Aboriginal community members to sketch and visualise an Aboriginal focal point initiative (Salish Sea concept) to celebrate First Nations' history and heritage.
- Workshops and "walkshops" covering a variety of plan themes (e.g. neighbourhood character, shopping streets, heritage, health, asset mapping, etc.). Generally the sessions started with a walking tour led by City staff who provided an overview of the theme, asked questions to participants, and recorded the discussions along the way. At the end of each walk was a

discussion/workshop to highlight and summarize the key ideas or principles that emerged.

- Meetings and events with seniors, youth, the Aboriginal community, businesses and BIAs, residents groups, government partners, as well as arts and culture, social, and health service providers.
- Learning sessions a series of small group sessions that provided an opportunity to learn about the draft plan, understand how it will help shape the future of the community, and ask guestions.
- Paper and online guestionnaires to gather input into the planning process.
- Email list-serv to provide information and updates throughout the planning process.
- Three community-wide postcard mail outs at key moments in the process.

Strathcona built form 'walkshop'

LAPP Committee meeting at the



Aboriginal place-making workshop

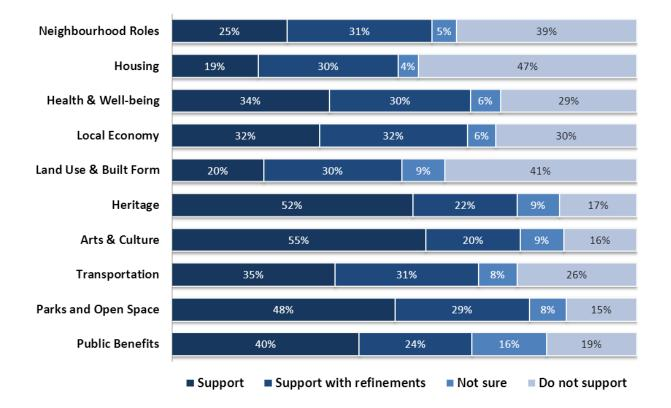


• During the SIA study an estimated 600 residents aged from 7 to 97 (primarily low-income people, seniors, children, youth and women) took part in a total of 38 workshop sessions and 168 individual interviews conducted in neighbourhood facilities, at community events, on the street and in people's homes.

A list of engagement events and participant contact numbers is contained in Appendix L.

3.2 Public Comments on the "Emerging Directions" for the Plan (Summer 2013)

In the summer of 2013, public consultation and engagement events were held on the "emerging directions" of the Plan. A variety of methods were used to promote events and encourage participation, including direct emails, print and online advertising, mailed and hand-delivered postcards, including to SRO hotels, and posters throughout the neighbourhood, community centres, libraries, and local shops. A questionnaire was available online and at the events to collect public comments and feedback. The following table summarizes the responses provided in the 318 questionnaires that were submitted.



This above noted feedback received from the public resulted in numerous revisions and refinements to directions in the Plan, particularly around the heights and densities proposed for Hastings East. A revised draft plan was published online in December 2013, with additional meetings and workshops held with the public. Input from these sessions, together with input from the LAPP committee, led to further clarifications being made in the Plan in Appendix A, recommended for approval to Council.

3.3 LAPP Committee Comments on the Draft Plan (November 2013)

Over the course of the planning process, the LAPP Committee has provided staff with input on the planning process, the DTES Social Impact Assessment, the "emerging directions" and

ultimately the draft policies, strategies and actions. The draft has been shared with the committee members for their input in numerous working groups, collective workshops and individual meetings.

Staff have received comments from most of the committee members, reflecting a range of input, which is indicative of the differences of views and interests across the committee. However, most members generally appear to agree that they can support the overall policies and principles outlined in the Plan. There is clear support for the principle of rental housing in the DEOD with 60% social housing and 40% secured market rental, along with the concept of a Community Based Development area, strategies to protect community assets, manage change, preserve the built form character and achieve enhanced social wellbeing. Members appear to generally agree that the Local Economy policies will assist the Business Improvement Associations to achieve a more vibrant local economy, create more inclusive local employment and opportunities for diverse businesses including social-enterprise.

The committee and Strathcona residents requested adjustments to proposed heights and densities for Hastings East and the cancellation of the proposed Pender Street transition zone in Strathcona and staff made these changes. The committee members acknowledge that the Plan creates opportunities to improve the public realm environment along Hastings Street and creates local serving retail centres with improved amenities and community facilities for existing and new residents. The committee also had a positive response concerning creating opportunities for local artists, with access to arts and culture facilities and increased creative enterprise. Broadening of heritage values to support community heritage initiatives and updating the heritage register are supported by all members.

Committee input has involved requests for detailed amendments and corrections to text in the various chapters, which staff has addressed as much as possible. Overall though, members still appear to feel there is a general lack of detail or specifics throughout the Plan, especially concerning detailed statistics and pro-forma data on the housing policies. There is uncertainty about how future implementation actions and strategies will be carried out and whether or not resources will be committee to ensure the Plan is implemented. There has also been concern around the committee process and the level of partnership achieved over the last two years between the committee and the City. The Plan has been amended wherever possible to reflect the suggested text amendments and a summary has been created of some of the significant comments and the ways in which staff has responded to them (see Appendix M).

4.0 Summary of Recommended Policies, Strategies and Bylaw Amendments to Implement the Plan

If Council adopts the Plan, several new policies, amendments to existing policies, an SRO strategy, and text amendments to bylaws are recommended. The following briefly describes these recommendations, with details found in the associated appendices.

4.1 Rezoning Policy for the DTES

For the past number of years there has been growing need for clear guidance with respect to rezoning applications in the DTES. The proposed *Rezoning Policy for the Downtown Eastside* (see Appendix C) will provide clarity as to where rezoning applications will be considered by Council and under what circumstances, while ensuring consistency with the overall DTES Plan. This policy provides guidance for developments that will help meet the long-term need for affordable social or rental housing, job space, and the provision of public benefits and amenities. In general, the policy address the following key areas:

- (i) Overall policy direction for the "industrial let-go" lands (Hastings East and Kiwassa), as per the Industrial Land Policies.
- (ii) Implementation of Council's previous decisions around higher buildings in the Historic Area stemming from the Historic Area Height Review (HAHR). The HAHR included detailed urban design analysis and extensive public consultation, prior to Council's decision on appropriate locations for higher buildings in the Historic Area. http://former.vancouver.ca/ctyclerk/cclerk//20100119/documents/rr2a.pdf.
- (iii) Guidance on rezonings in all sub-areas of the DTES.

4.2 Text Amendments to the Downtown Official Development Plan for Victory Square (see Appendix D)

Intent of Amendments:

- 1. Align definitions with City-wide DCL definition:
 - i. Strike "low-cost" housing definition and replace with "social housing"
 - ii. update "social housing" definition
 - iii. add definition for "secured market rental" and "micro dwelling"
- 2. Minor increase to heights for the Victory Square area (to support larger commercial floor to ceiling heights).
- 3. Provide height and density incentives for secured market rental housing through the development permit process, at the discretion of the Director of Planning or the Development Permit Board.

The decision about whether an application proceeds to the Development Permit Board will be made in consideration of the scale, complexity and neighbourhood impact of the proposal.

4.3 Text Amendments to the Downtown Eastside Oppenheimer Official Development Plan (see Appendix E)

Intent of Amendments:

- 1. Update the ODP preamble and goals to reflect the Plan;
- 2. Align the definition of "social housing" with the Vancouver Development Cost Levy Bylaw
- 3. Add definition for "secured market rental" and "micro dwelling"
- 4. Update Bonus Density Mechanism and social housing requirement, at the discretion of the Director of Planning or the Development Permit Board:
 - Bonus density over a floor space ratio (FSR) of 1 to provide 60% social housing units, with the balance 40% as secured market rental housing units, with additional bonus density over current maximums in sub-area 1 for corner sites, and in sub-areas 2,3 and 4 for projects where all residential units are social housing.

- Bonus density up to a total maximum density of 1.5 FSR for expansion of existing commercial and industrial uses, without requiring social housing delivery.
- 5. Update to FSR exclusions in sub areas 2, 3 and 4, previously omitted through Vancouver Building Bylaw amendments.

The decision about whether an application proceeds to the Development Permit Board will be made in consideration of the scale, complexity and neighbourhood impact of the proposal.

- **4.4 Text Amendments to the Single Room Accommodation Bylaw** (see Appendix F) Intent of Amendments:
 - 1. Delegate Council authority to the Chief Housing Officer to approve applications by social housing providers seeking to upgrade existing designated rooms to include private bathroom and cooking facilities
 - 2. Update Schedule A of the By-law to remove certain properties from the By-law which have received an exemption or an SRA Conversion/Demolition Permit.
 - 3. Update Schedule B and C to improve the administration of and compliance with the By-law.

4.5 Text Amendments to the Zoning & Development Bylaw (see Appendix G) Intent of Amendments:

1. Definitions:

2.

- Add definition of "micro dwelling".
- General Regulations:
 - Add a conditional relaxation of minimum floor area requirements for rooms designated under the Single Room Accommodation Bylaw to be upgraded to include private bathrooms and cooking facilities.
 - Policies and guidelines for "micro dwelling" units and upgraded SRA rooms are included in Appendix H and I respectively.
- 3. Additional Regulations:
 - Add new section with regulations for "micro dwelling" in the DTES.
- 4. District Schedules:
 - Add "micro dwelling" as a conditional use in the HA-1 and HA-1A, HA-2, and FC-1 District Schedules.

4.6 Single Room Occupancy Hotel (SRO) Strategy

The City's SRO Strategy is a combination of actions to protect/improve both the affordability and the condition in existing SRO buildings and rooms. Actions include a new City grant to support upgrading rooms to include private bathrooms and cooking facilities for SRO buildings operated by non-profit societies; an education strategy for tenants and landlords on rights and responsibilities; a City-funded pilot project to mediate landlord/tenant conflict and provide assistance through the Residential Tenancy Act arbitration process; and a request to the Province to consider changes to the Residential Tenancy Act for SRA-designated buildings and to consider, for example, enhanced requirements related to guest fees and aligning rent increases to the room as opposed to the tenant.

The SRO Strategy also proposes amendments to the Single Room Accommodation By-law and continues to build on the success of the City of Vancouver Integrated Enforcement Team (a coordinated partnership of Property Use and Building Inspectors, VPD, Fire Services and Housing staff who focus on troubled buildings) to achieve compliance with City by-laws by pursuing prosecution and injunctions for owners and operators that do not comply in a timely

manner. These actions are the result of the work of the SRO Task Force and are supported by the research findings of the 2013 Tenant Demographic and Low-Income Housing surveys conducted by City staff.

The strategy also recognizes the work of SRO Task Force member organizations such the Carnegie Community Action Project and Pivot on the state of SROs and challenges faced by tenants living in these buildings.

4.7 Social Impact Assessment (SIA) Monitoring Strategy

The SIA study identified the community assets that are regarded as critical for the well-being of low-income vulnerable residents, including affordable homes, assisted living, community care, spiritual and faith based support, community facilities, childcare, nutritious food, health and social services and safe spaces and places. Several important SIA indicators were also identified for regular and ongoing monitoring as the Plan is implemented into the future. These indicators include housing affordability, housing conditions, mental health and addiction supports, development permits and rezonings, land and property value changes, mortality, reported crime and the early development index. The SIA Monitoring Strategy will include an assessment of how community assets and vulnerable low-income residents are being affected by development and neighbourhood change, and will include a report back to Council in three years on the SIA indicators, as outlined in Chapter 18 - Implementation of the Plan.

4.8 Micro Dwelling Unit Policies and Guidelines (see Appendix H)

The intent of the Micro Dwelling Unit Policies and Guidelines is to encourage the creation of new livable, affordable micro dwelling rental units, preferably in buildings with a variety of unit sizes and located in close proximity to open green space, commercial, and community and recreational facilities. The aim of these policies and guidelines are to build on design innovation to enhance the feasibility of achieving the City's affordable housing objectives for replacement housing for low-income singles and affordable housing for moderate income renters.

4.9 Policies and Guidelines for the Upgrading of Rooms Designated under the Single Room Accommodation By-law (see Appendix I)

The intent of the Policies and Guidelines for Upgraded Rooms designated under the SRA bylaw is to provide flexibility to improve livability in designated rooms, while minimizing unit loss and maintaining affordability. This helps achieve the City's housing objectives of ending homelessness and improving the existing stock for low-income singles.

4.10 Text Amendments to the Parking Bylaw (see Appendix J)

Intent of Amendments:

2. Housekeeping amendment to extend the option for pay-in-lieu for residential use to HA-1A Chinatown South. This is already shown in the associated map and missed in previous amendments to the Parking Bylaw in 2009, to enable pay-in-lieu in the historic area in order to support small lot developments.

Amendments to the Parking By-law do not require referral to a Public Hearing.

4.11 Interim Liquor Policy for the DTES (see Appendix K)

In March 2012, at the outset of the planning process, Council approved an interim liquor policy for the DTES. This interim policy reaffirmed the existing moratorium on liquor primary licences and extended it to the entire DTES planning area, and added some modest measures

to support existing businesses and live performance venues (e.g. patios and event-based licences).

Council directed that the interim policy expires upon enactment of the bylaws to implement the Plan as it was assumed that a comprehensive review of liquor policy would have been completed by this time. The Citywide liquor policy review, while underway was slowed pending the completion Province's liquor review given their mandate for liquor licensing has significant implications for what the City's bylaws. For this reason, staff recommend that Council extend the *Interim Liquor Policy for the DTES*, as outlined in Appendix K, until the Province clarifies their liquor regulation changes by the end of this year, and the Citywide Liquor Policy Review is completed and approved by Council.

6.0 Ongoing Implementation

The Plan is designed to help guide future decision-making on a broad range of issues that are important to people living and working here. Implementation of the related policies and actions outlined in this plan is essential to making meaningful changes to improve the quality of life for all. Much of the work that will be done will utilise existing City programs and initiatives but new approaches are also outlined. Key to successful implementation will be ongoing community and stakeholder partnerships to ensure the proposals and policies are implemented.

Implementation of the Plan will be carried out using six strategic approaches:

- Land Use and Development Policies
- Bylaw Amendments,
- a Social Impact Management Framework including focused initiatives in the Community-based Development Area,
- Community and Stakeholder Partnerships,
- a Public Benefit Strategy,
- and a set of Quick Start, short, medium and long term actions and projects (see Appendix B).

Effective implementation of the Plan will require regular monitoring and evaluation of how well the objectives and targets are being met and how development may be affecting the low income residents and important community assets in terms of the SIA monitoring strategy (refer to section 4.7 above). This will enable the Plan to be updated over time to meet unexpected events and changing community priorities.

7.0 Public Benefits Strategy

7.1 Strategic Directions

The DTES Public Benefits Strategy (PBS) provides strategic direction for future investments in the community over the long term. It includes six key areas that support livable, healthy and sustainable communities: community facilities, parks and open spaces, affordable housing, public safety, transportation and utilities.

The DTES PBS takes into account the existing network of amenities and infrastructure within the community, as well as district-serving and city-serving amenities located beyond the

community boundaries. It aims to optimize the network of amenities and infrastructure that supports service and program delivery at city-wide, district and local levels.

The DTES PBS comprises projects that renew existing amenities and infrastructure as well as projects that address current gaps or demands anticipated from population and job growth. The key elements of the DTES PBS are to:

- Ensure an adequate supply of affordable housing as part of the 'revitalization without displacement strategy', by delivering additional social housing to replace SRO rooms (30-year target: 4,400 new units of social housing) and upgrading existing SRO rooms to include private bathrooms and cooking facilities (30-year target: 1,100 rooms to be upgraded for SRO buildings operated by non-profit organizations).
- Provide additional childcare for children 0-4 years old, with an emphasis on infants/toddlers and Aboriginal childcare (30-year target: 148 new spaces), and additional out-of-school care spaces for children 5-12 years old (30-year target: 144 spaces).
- Renew aging existing community facilities, including Carnegie Centre, Evelyn Saller Centre, Strathcona Community Centre, and Ray-Cam Co-operative Centre.
- Improve walking and cycling routes in the neighbourhood in order to make these modes of transportation safer and more convenient, guided by the City's Transportation 2040 Plan.

Achieving the above targets, especially for housing, childcare and other community facilities, will require strategic and innovative partnerships and coordination with other governments, private developers, non-profit organizations and the community. Some elements in the PBS represent aspirational goals that are opportunistic in nature and require community-based and/or private fundraising to implement.

7.2 Financial Implications

Public Benefit Strategy - Capital Investments

As currently developed, the overall value of the DTES PBS is estimated to be in the order of one billion dollars over the next 30 years, as noted in the table below. Approximately 30% of the PBS involves the renewal of existing amenities and infrastructure and 70% of the PBS targets upgrading or new amenities.

Renewal of existing amenities and infrastructure are typically funded from property taxes and utility fees ("City contribution"). Provision of new or upgraded amenities and infrastructure are typically funded from "City contributions through developer". These include a combination of Community Amenity Contributions (CACs), City-wide Development Cost Levies (CW-DCLs) and direct contributions from developers toward amenities and infrastructure upgrades, augmented by financial and/or in-kind contributions from other governments and non-profit partners ("Partnership contribution").

Category	Renewal of existing amenities & infrastructure	New or upgraded amenities & infrastructure	TOTAL	,	City contribution	City contribution through developer	Partnership contribution (incl. other gov't & non- profits)
AFFORDABLE HOUSING	\$165 M	\$655 M	\$820 M	78%	\$50 M	\$245 M	\$525 M
Social facilities	\$18-22M	TBD	\$18-22M		\$17-21M	\$0	\$1M
Recreation facilities	\$25-30M	\$0M	\$25-30M		\$25-30M	\$0	\$0
Childcare 0-4 years old	\$6-8M	\$13-17M	\$19-25M		\$9-11M	\$7-11M	\$3M
Childcare	700		4494		60.0.04	\$0.6 M	\$0.2 M
5-12 years old	TBD	\$1M	\$1M		\$0.2 M		
Cultural facilities	TBD ⁺	TBD ⁺	TBD ⁺		TBD ⁺	TBD ⁺	TBD [†]
Libraries	\$0	\$0	\$0		n.a.	n.a	n.a.
COMMUNITY FACILITIES	\$49-60M	\$14-18M	\$63-78M	7%	\$51-62M	\$8-12M	\$4.2M
PARKS AND OPEN SPACES	\$5M	\$6 M	\$11 M	1%	\$5 M	\$6 M	\$0
HERITAGE	\$23M	n.a.	\$23M	2%	\$15M	\$8M	\$0
TRANSPORTATION	\$27-28M	\$37-38M	\$64-66M	6%	\$38-40M	\$24M	\$2M
PUBLIC SAFETY	\$25M	\$15M	\$40M	4%	\$40M	\$0	\$0
UTILITIES	\$13M	\$7 M	\$20 M	2%	\$13M	\$7M	\$0
TOTAL*	~\$315M	~\$735M	~\$1,050M	100%	~\$220M	~\$300M	~\$530 M
Percentage of total	~30%	~70%	100%		~20%	~30%	~50%

Downtown Eastside PBS - Overall Value and Proposed Funding Strategy

*Totals may differ due to rounding.

+TBD - Investment in cultural spaces will be determined at the time opportunities are identified, based on alignment to the City's cultural strategy, needs and operators' viability.

The PBS is an aspirational plan that reflects the needs and desires of the community, and is intended to provide strategic direction to guide the City (including City Council, Park Board and Library Board) in making investment decisions on public amenities and infrastructure in the DTES over the next 30 years. The City's fiscal capacity, emerging opportunities and evolving needs in this neighbourhood and across the city will be determinates of the actual amenity package that will be delivered incrementally over the long-term horizon. As such, the PBS will be reviewed and refined periodically and integrated into the City's 10-year Capital Strategic Outlook, 3-year Capital Plan and annual Capital Budget for prioritization and funding consideration on a city-wide level.

Certain areas like housing, childcare, social and recreational programs that build on innovative partnerships with senior levels of government, charities, and non-profit organizations will require strategic alignment and coordination with partner entities.

Public Benefit Strategy - Ongoing Financial Implications

Capital investments, especially for new/upgraded amenities and infrastructure, often result in ongoing financial implications associated with programming and facility operation, maintenance and rehabilitation. The budget impact will likely be added incrementally over the 30-year period as projects get completed and will be considered as part of the long-term financial plan.

The affordability target identified in the Local Area Plan will ensure that new social housing created as a result of the PBS will be self-sustaining and financially viable over the long term.

Implementation of Single Room Occupancy Hotel Strategy

Included in the 2014 Capital Budget is \$200,000 for a grant program for non-profit organizations to upgrade up to 40 rooms (\$5,000 per door) designated under the Single Room Accommodation Bylaw to include private bathrooms and cooking facilities. Funding for future years will be handled as part of the Capital Plan and annual Capital Budget process.

In addition, the report recommends approval of \$40,000 in pilot funding for a one year grant to a non-profit organization to mediate landlord/tenant conflict, and provide assistance through the Residential Tenancy Act arbitration process. The source of funds for this initiative is the 2014 Community Services operating budget. The award of these grants to non-profit organizations will be addressed in future reports to Council. The pilot will be reviewed and if determined to be beneficial funding for future years, will be addressed as part of the annual Operating Budget process.

CONCLUSION

This report seeks Council approval of the DTES Plan and the associated policy recommendations required to implement the Plan, including the *Rezoning Policy for the DTES*, the *Micro-Dwelling Unit Policies and Guidelines*, the *Polices and Guidelines for Upgraded Rooms Designated under the Single Room Accommodation (SRA) Bylaw*, and the extension of the *Interim Liquor Policy for the Downtown Eastside* and the Parking Bylaw. It also seeks Council's direction to refer to a Public Hearing amendments to the Downtown District Official Development Plan (DD ODP), the Downtown Eastside Oppenheimer District Official Development Plan (DEOD ODP), the Zoning and Development Bylaw, and the SRA Bylaw.

It is emphasised that approving the Plan does not mean that it is the end of the process, in fact it provides the framework on which to build a healthy, balanced and sustainable DTES through ongoing tasks, projects and programmes outlined in Chapter 18 of the plan. Implementation requires ongoing staff resources to achieve a sustained integrated approach between departments and ensure community and stakeholder partnerships are maintained according to the priorities of the Plan.

Together with the Plan itself, as well as ongoing City programs and policies, the DTES Plan is intended to help address issues and guide positive change in the Downtown Eastside over the next 30 years.

* * * * *

Downtown Eastside Local Area Plan

February 26, 2014 Appendix A





Contents

List of N	Иарs	ii
List of F	igures	iv
List of T	ābles	vi
List of A	Acronyms	vii
1.0	Introduction	1
2.0	Plan Principles	8
3.0	Community Context	11
4.0	Planning Process	
5.0	Plan Concept	23
6.0	Places	25
7.0	Built Form	
8.0	Community Well-being	77
9.0	Housing	89
10.0	Local Economy	
11.0	Transportation	115
12.0	Parks, Open Space and Greening	122
13.0	Heritage	127
14.0	Arts and Culture	
15.0	Energy and Climate Change	
16.0	Utilities and Services	
17.0	Public Benefits	150
18.0	Implementation	
19.0	Acknowledgements	194
Glossar	у	198

List of Maps

Map 1.1	Downtown Eastside Local Area Plan sub-areas1
Map 3.1	Downtown Eastside sub-areas and policy area 13
Map 3.2	Business Improvement Associations14
Map 5.1	Downtown Eastside potential development opportunities and policy proposals 24
Map 6.1	Downtown Eastside sub-areas and neighbourhoods
Map 6.2	Victory Square
Map 6.3	Gastown
Map 6.4	Chinatown
Map 6.5	Thornton Park
Map 6.6	Downtown Eastside Oppenheimer District
Map 6.7	Hastings Street
Map 6.8	Strathcona and Kiwassa
Map 6.9	Community-based Development Area 45
Map 6.10	Georgia and Dunsmuir Viaducts (Hogan's Alley) 48
Map 7.1	Victory Square
Map 7.2	Gastown
Map 7.3	Chinatown
Map 7.4	Thornton Park
Map 7.5	Downtown Eastside Oppenheimer District – Sub-area 1 58
Map 7.6	Downtown Eastside Oppenheimer District- Sub-area 2, 3, & 4
Map 7.7	Hastings East
Map 7.8	Strathcona
Map 7.9	Kiwassa West
Map 7.10	Kiwassa West 69
Map 7.11	Industrial Areas
Map 7.12	Higher building sites
Map 9.1	Housing objectives
Map 9.2	Single Room Accommodation By-law boundaries 100
Map 10.1	Local economy strategies
Map 11.1	Walking and cycling improvements
Map 11.2	Transit and road network improvements 119

Map 12.1	Parks, open space, and greening	. 123
Map 13.1	Vancouver Heritage Register sites	. 129
Map 13.2	National Historic Sites	. 131
Map 14.1	Arts and cultural assets	. 136
Map 15.1	Neighbourhood Energy Areas	. 141
Map 15.2	Flood prone areas	. 144
Map 17.1	Existing public facilities and amenities	. 151

List of Figures

Figure 1.1	Community asset mapping exercise	2
Figure 1.2	Healthy City Strategy	3
Figure 1.3	Community identified assets	5
Figure 1.4	Social Impact Assessment key outputs	6
Figure 3.1	Downtown Eastside population (2006)	. 11
Figure 3.2	Population change 2001 - 2006	. 12
Figure 3.3	Age profile	. 12
Figure 3.4	Household income 1996-2006	. 12
Figure 3.5	Language spoken at home	. 13
Figure 4.1	Downtown Eastside Local Area Plan Management Framework	. 16
Figure 4.2	Downtown Eastside Local Area Plan phases	. 17
Figure 4.3	Phase one process	. 18
Figure 4.4	Phase two process	. 19
Figure 6.1	Evolution of place-making opportunities	. 27
Figure 6.2	Conceptual illustration of Powell Street and Jackson Avenue	. 37
Figure 6.3	Conceptual illustration of Hastings and Main Streets	. 38
Figure 6.4	Conceptual rendering showing potential development of Hastings Street	. 40
Figure 6.5	Conceptual illustration of Hastings Street and Hawks Avenue.	. 40
Figure 6.6	Artist impression of an Aboriginal focal point	. 50
Figure 8.1	Range of social development tools	. 78
Figure 8.2	Food purchasing power (2012)	. 83
Figure 9.1	City-wide housing targets 2012 – 2021	. 90
Figure 9.2	Downtown Eastside expected housing unit growth by type, 2003-2043	. 96
Figure 9.3	Continuum of care and Housing continuum	102
Figure 15.1	How the False Creek Energy Centre works	140
Figure 15.2	City-wide C02e emissions by source	143
Figure 17.1	Housing need and opportunities, 30 year outlook	153
Figure 18.1	Key components of the Social Impact Management Framework	173
Figure 18.2	Post-Local Area Plan Internal Review Strategy	175
Figure 18.3	Multi-sectoral arrangements and partnerships	178
Figure 18.4	Downtown Eastside Local Area Plan focus areas for action	180

Downtown Eastside Local Area Plan — DRAFT Version – February 26, 2014	Page v
---	--------

Figure 18.5	Housing timeline	182
Figure 18.6	Monitoring and Evaluation	190

List of Tables

Table 1.1	Health City Strategy: 12 long-term goals 4
Table 7.1	Summary of proposed heights and densities
Table 8.1	DTES licensed childcare: current supply, need, and projected need (2041) 80
Table 9.1	Defining housing need in the Downtown Eastside
Table 16.1	Age of water pipes in the Downtown Eastside146
Table 16.2	Length of sewer pipes in the Downtown Eastside148
Table 17.1	2013 Housing mix
Table 17.2	Summary of identified housing need152
Table 17.3	Childcare space targets to 2041 by age group for the Downtown Eastside 159
Table 17.4	DTES licensed childcare: current supply, need, and projected need (2041) 159
Table 17.5	Value of Public Benefits Strategy170
Table 18.1	Asset Monitoring
Table 18.2	Downtown Eastside Local Area Plan targets191
Table 18.3	Downtown Eastside Local Area Plan indicator monitoring

List of Acronyms

ΑΑΑ	all ages and abilities
APT	Automated Public Toilet
BCS	
	Building Community Society
BIA	Business Improvement Association
CPR	Canadian Pacific Railway
CCAP	Carnegie Community Action Project
CERS	Chinatown Economic Revitalization Strategy
COV	City of Vancouver
CAC	Community Amenity Contribution
CBDA	Community-based Development Area
CRAB	Create a Real Available Beach
DFPS	Dedicated Fire Protection System
DCL	Development Cost Levy
DTES	Downtown Eastside
DNC	Downtown Eastside Neighbourhood Council
DEOD	Downtown Eastside Oppenheimer District
EDI	Early Development Instrument
FSR	Floor Space Ratio
GEZ	Green Enterprise Zone
GHG	Green House Gas
HBRP	Heritage Building Rehabilitation Program
HFRP	Heritage Façade Rehabilitation Program
HAHR	Historic Area Height Review
HILs	Household Income Limits
HELP	Human Early Learning Partnership
JCC	Joint Council on Childcare
LAP	Local Area Plan
LAPP	Local Area Planning Process (committee)
MWh	Megawatt hours
MWCI	Missing Women Commission of Inquiry
NES	Neighbourhood Energy System
ODP	Official Development Plan
PDR	Production Distribution Repair
	· ·

- PBS Public Benefits Strategy
- SFU Simon Fraser University
- SRA Single Room Accommodations
- SRO Single Room Occupancy
- SIA Social Impact Assessment
- VCH Vancouver Coast Health
- VCC Vancouver Community College
- VEC Vancouver Economic Commission
- VPD Vancouver Police Department
- VHR Vancouver Heritage Register
- VSB Vancouver School Board
- UBC University of British Columbia

1.0 Introduction

Background

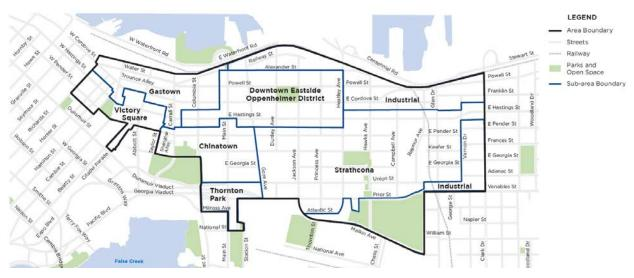
This Local Area Plan for the Downtown Eastside (DTES) was prepared over a two year period by the City and the Local Area Planning Process (LAPP) Committee. The LAPP Committee contains representatives from a number of community groups, low-income and middle income residents, Aboriginal groups, as well as business, non-profit housing and social service organizations.

The plan was prepared in accordance with a Council approved Planning Framework and Terms of Reference for the LAPP Committee (see Appendix 1) and the Council directed DTES Social Impact Assessment (SIA). The Local Area Plan aims to ensure that the future of the DTES improves the lives of all those who currently live in the area, including low-income and middle-income residents, the homeless, seniors, women, children and families. The plan is also intended "to enhance and accelerate a strategy to implement the Council's 2005 DTES Housing Plan" thereby improving the diversity of affordable market and non-market options in the neighbourhood. According to the Terms of Reference, the plan "will seek to describe the desired future" and create a framework of programs, policies and plans to achieve that future.

The plan is supported by several resource documents and information reports:

- DTES Local Area Profile 2013 (containing significant detail on the characteristics of the community, local assets and the economy).
- DTES Social Impact Assessment (SIA) Study.
- All the material generated through the LAPP Committee and public consultation process (explaining what we are hearing from the community consultation process, minutes, workshop outcomes, and submissions from public outreach sessions).
- Public Consultation Summary Report DTES draft LAP Emerging Directions Questionnaire Report.

The DTES local planning area is comprised of seven sub-areas: Chinatown, Gastown, Industrial Area, Oppenheimer District, Strathcona, Thornton Park and Victory Square (see Map 1.1).



Map 1.1 Downtown Eastside Local Area Plan sub-areas

The City of Vancouver has been working to improve the quality of life in the DTES for many years. A number of policies, plans, programs and projects have been undertaken in partnership with residents, businesses, non-profit groups and other levels of government. Many of these past efforts have focussed on specific topics such as housing, substance use, and economic revitalization but they often significantly overlap in their recommendations or directions. It is hoped that the plan will help long range planning and development become more integrated in future. The plan will enable the development of further partnerships and continues to build on all the past plans, policies and programs that have come before.

The overarching goal of this plan is to make the DTES a more livable, safe and supportive place to live for all of its diverse residents, in other words, a healthy neighbourhood for all. Development in the DTES should therefore be founded on the principle of '*people first*' and centred on identified areas of special importance ("community hearts") and clusters of community assets identified by the LAPP Committee and neighbourhood stakeholders (see Figure 1.1) and the SIA asset mapping activities (see DTES SIA Study).



Figure 1.1 Community asset mapping exercise

Innovative approaches are needed to build community capacity and resilience and reduce barriers to social services, housing and economic sustainability. Many committed residents, non-profit agencies, community organizations, faith-based organizations and private sector partners are busy in the area and are involved in resourceful, social and spiritual initiatives that are already showing promising results when it comes to supporting change and alleviating some of the social challenges and barriers to

Mike Harcourt, Building Community Society (BCS) Chairperson, has stated: "Time and again, the people of the DTES, regardless of their economic circumstances, have demonstrated their capacity to bring positive change to their area. The local planning work is building on this record. In the face of enormous challenges, widely diverse interests within the community are working together alongside those from outside who have a stake in the area."

A number of communities have prepared vision statements of how they see the future of their neighbourhoods. Some of these are described below.

In 2008 Carnegie Community Action Project (CCAP) formulated the following DTES Vision:

- "Honour the Coast Salish people on whose unceded traditional territory the DTES resides
- Celebrate our strong community of urban Aboriginal and low income people of many ancestries, abilities, cultures, health conditions, genders, ages and sexual orientations
- Put people first and welcome all who advocate for affordable low income housing and respect our vibrant community values
- Ensure that low income people have affordable homes and have access to resources to meet our needs
- Unite in fair processes and act in peaceful and necessary ways to expand our abilities, overcome adversity and protect our community"

The Strathcona Revitalization Committee (June 2008 to 2012 - A Clear Vision for our Community) describes their vision as "Strathcona - a safe and healthy place for everyone who lives and works in our community: families, seniors, children, immigrants, and the small business owners and their employees." Their purpose is "to promote and enhance the economic, social, and cultural wellbeing of the Strathcona community."

The Chinatown community conducted an extensive grass-roots community process to formulate the following vision statement stating Chinatown will remain *"a place that tells the history with its physical environment, a place that serves the needs of residents, youth and visitors, and a hub of commercial, social and cultural activities."*

These vision statements are considered important contributions to plan and were included in the visioning process during the planning process (see to Chapters 3.0 – Community Context and 5.0 – Plan Concept).

Towards a Healthy Neighbourhood

The plan is all about the people of the DTES and the measures to be taken to help facilitate opportunities for individuals and families to flourish in the context of the Healthy City Strategy (see Figure 1.2). The Healthy City Strategy is an inspirational strategy for all residents of Vancouver regardless of where they live – it is particularly relevant to the diverse neighbourhoods of the DTES. This strategy aspires to the vision of a "Healthy City for All" through three focus areas of "Healthy People" (taking care of basics) "Healthy Communities" (cultivating connections) and "Healthy Environments" (ensuring liveability now and into the future).



Twelve long term goals (see Table 1.1) are important founding goals for the plan. The proposals contained within this plan are aligned to these Healthy City Strategy goals.

1. A Good Start	Vancouver's children have the best chance of enjoying a healthy childhood			
2. A Home for Everyone	A range of affordable housing choices are available for all Vancouverites			
3. Feeding Ourselves Well	Vancouver has a just and sustainable food system			
4. Healthy Human Services	Vancouverites have equitable access to high-quality social, community and health services			
5. Making Ends Meet and Working Well	Our residents have adequate income to cover the costs of basic necessities, and have access to a broad range of healthy employment opportunities			
6. Being and Feeling Safe and Included	Vancouver is a safe city in which residents feel secure			
7. Cultivating Connections	Vancouverites are connected and engaged in the places and spaces that matter to us			
8. Active Living and Getting Outside	Vancouverites have incomparable access to nature and active living opportunities			
9. Lifelong Learning	Vancouverites have access to lifelong learning and development			
10. Expressing Ourselves	Vancouver has a diverse and thriving cultural ecology that enriches the lives of residents and visitors			
11. Getting Around	Vancouverites enjoy safe, active, and accessible ways of getting around the city			
12. Environments to Thrive In	Vancouverites have equitable access to livable environments in which they can thrive			

HEALTHY CITY STRATEGY: 12 LONG TERM GOALS

Table 1.1 Health City Strategy: 12 long-term goals

The DTES SIA was undertaken as a priority of the LAPP work program and identifies possible impacts of development on the existing low-income community, which comprises a majority of residents in the area. The assessment also sought to identify where opportunities for enhanced affordability and livability may be achieved. The assessment utilized historical research, demographic and other relevant data, policy analysis, key informants, and community input.



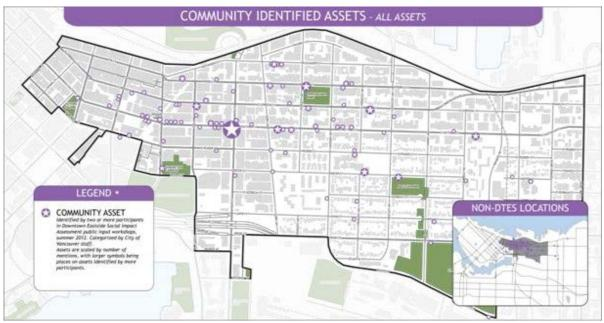
Social Impact Assessment consultation

During the community input phase of the SIA, approximately 600 residents aged from 7 to 97 (primarily low-income people, seniors, children, youth and women) took part in a total of 38 workshop sessions and 168 individual interviews conducted in neighbourhood facilities, at community events, on the street and in people's homes. Participants in these sessions identified places and things that were most important to them (assets) and things they felt the neighbourhood lacked (gaps). The physical assets were mapped (see Figure 1.3) and the intangible assets and gaps were listed (refer to the DTES SIA Study). They also expressed their hopes and fears about development and neighbourhood change. The consultation was made possible through partnership with 16 community organizations. The SIA and the plan were prepared in a parallel and connected process, with the SIA process taking place from October 2011 to March 2013 and the plan starting in March 2012. A DTES LAPP SIA Reference group was formed and provided input on the SIA process and outcomes.

During that time, the SIA process contributed to the plan in three ways:

- Assisted with the development of LAP demographic information (refer to the DTES Local Area Profile);
- Contributed to community engagement activities (refer to the Community Engagement Report); and
- Helped shape the plan, its strategic directions, policies and actions.

The SIA highlighted the fact that the DTES is home to many community assets that are critical for all residents. Some assets were physical buildings, places or people and others were more intangible such as feeling safe and connecting with one's culture. Overall, residents value a sense of belonging, feeling accepted and being at home within the neighbourhood while having essential health and social services close by. The SIA confirmed that there are many vulnerable groups living in the neighbourhood who are struggling with complex challenges including homelessness, poverty, housing issues, unemployment, drug use, crime, loss of affordable retail and restaurants in the neighbourhood, poor nutrition and food insecurity. It also highlighted the fears low-income residents have around gentrification, being displaced, discriminated against and losing their critical connections and assets. However, despite these challenges it also showed that the diverse communities are resilient, caring, friendly, compassionate, and have much hope for their futures.



Research and community input in both the SIA and the plan has shown that development and

Figure 1.3 Community identified assets

neighbourhood change is affecting residents of the DTES in differing ways. Small local retail and service businesses are feeling the effects of change through higher property taxes, rising land values and increasing rent. This has led to concerns about the possible closure of local businesses essential to the daily lives and lifestyle of the majority of residents. People who are living in deteriorating housing with poor and cramped conditions are facing rising rents and fear being displaced. SROs are in poor condition and need replacement, there is an urgent need for self-contained social housing at affordable rents, and homelessness continues to place many people at risk.

At the same time, the DTES is increasingly attractive to new residents and emerging business ventures. Developers are trying to meet the demand for affordable retail/commercial premises, while also seeing the demand for accommodation targeted at middle to upper income residents. The proximity to the core of the downtown is seen as an advantage for both commercial and residential development. Growth is projected for the DTES and the high level of accessibility to transit services and proximity to Downtown is ideal for many who are moving into new market-housing developments. These fundamental contrasts go to the heart of the complicated issues facing the DTES and were highlighted again through the SIA.

The SIA highlights the risk of future developments and land use change for vulnerable residents going forward, but it also proposes ongoing mitigation of these risks, through the implementation of the actions, policies and public benefits strategy associated with the plan, as well as ongoing monitoring and evaluation of change and social impacts. The City and local community will endeavour over coming years to maximize beneficial opportunities for low-income residents which will also benefit the wider community and minimize effects which may reduce their quality of life (see the DTES SIA Study).



Figure 1.4 Social Impact Assessment key outputs

The plan has found the SIA most helpful in shaping strategies and policies towards meeting the needs of the community and achieving their desired future. Key outcomes of this process are the Social Impact Objectives (below), the Social Impact Management Framework and the SIA monitoring indicators (see Figure 1.4 and Chapter 18.0 - Implementation) which are essential for guiding the management of change and development going forward in the DTES.

Social Impact Objectives

These objectives seek to:

- Ensure that developments and businesses fit the DTES neighbourhood context, offer needed, locallyserving uses, and do not significantly exclude or negatively impact the low-income community.
- Encourage a wide range of housing options in the neighbourhood, with a particular focus on new and improved social and affordable housing for the homeless and other low- and moderate-income singles and families.
- Ensure diverse development that is respectful of heritage assets, surrounding scale, urban pattern, and social and community context.
- Improve the overall quality, accessibility and inclusiveness of the public realm in the DTES, recognizing the uniqueness of each sub-area.
- Maintain the diversity of existing businesses and commercial uses and support affordable commercial spaces for social enterprises, micro enterprises and small businesses providing low-cost goods and services for residents.
- Encourage the use of local goods and services in the construction, operation and maintenance of the proposed development or business.
- Encourage local and inclusive hiring in the construction, operation and maintenance phases of the improvement and the strengthening of social and micro economies.
- Maintain adequate health and social services within the community, as well as community amenity and gathering spaces to serve the needs of the diverse local population.
- Retain, preserve and celebrate local heritage, arts and culture for all.

Looking Forward

The plan describes the key issues, directions, priorities, strategies, actions and projects to be implemented over the next 30 years to help achieve the desired future of all residents (young children to seniors) using an innovative implementation approach (see Chapter 18.0 - Implementation). This will seek to protect critical community assets, support vulnerable residents, stabilize affordable rental housing stock and create positive opportunities for all through community-based development.

While the plan uses a 30 year time-frame, it proposes 10-year targets and the action plan will be reviewed regularly to set new targets on the basis of achievements and changes over time. Monitoring of the plan will also be measured through a set of indicators and will incorporate a community consultation process to evaluate both how the local priorities are being met and what impact (negative or beneficial) development is having on the most vulnerable groups and other residents of the DTES. Resources will be allocated to implement this plan and introduce the necessary policies, regulations and guidelines to help meaningful change to take place. It will be important that all residents, communities, agencies, organizations and governments work together to play their part in this effort.

2.0 Plan Principles

The Local Area Plan strives to ensure that the uniqueness of the Downtown Eastside (DTES) is recognized, and special tools and approaches are created to achieve a healthy neighbourhood for all. The plan also endeavours to maintain the existing neighbourhood character and revitalize the area without displacement of residents. Additional principles provide the overall foundation for the Downtown Eastside Local Area plan.

Principle 1 – Neighbourhood Development

Planning in the DTES strives to ensure that:

- The diverse, mixed income neighbourhoods maintain their distinct character and roles;
- The area remains mixed-use, allowing residential, commercial, industrial, civic, and institutional uses, as well as parks and open space;
- Building height (including historic height) and scale remain generally ٠ low to mid-rise, with new development informed by the unique heritage character;
- Ongoing community involvement in planning of the area is supported;
- Housing and amenities are prioritized in new development; and
- Growth is directed to suitable locations to enhance the area overall.

These DTES neighbourhood development principles support the city-wide principle of achieving a green, environmentally sustainable urban pattern.

Principle 2 – Housing

Planning in the DTES strives to ensure that:

- Access to affordable housing choices in the DTES and across the City is available for low-income people, including the homeless and the working poor, children, families and seniors;
- A housing mix in the neighbourhood continues to be encouraged;
- Conditions of existing low-income housing in the DTES are improved; and
- A range of supports provides basic needs such as food and health services as well as inclusion and belonging.

These DTES housing principles support the city-wide principle of supporting a range of affordable housing options to meet the diverse needs of the community.

Historic low-rise apartments in Strathcona



Imouto Housing for Young Women is Canada's first recycled shipping container social housing project

Page 8



Principle 3 – Local Economy

Planning in the DTES strives to ensure that:

- The formal economy connects to local needs and local livelihoods;
- Community economic development is encouraged and supported;
- Retail and mixed-use centres serving local needs are encouraged;
- Local business is supported and barriers to establishing business are reduced;
- Residents are given opportunities to earn a living that at a minimum, pays for their basic needs;
- Social enterprises are encouraged;
- Local hiring and social purchasing policies are a priority;
- Volunteerism and the informal economy are recognized;
- Opportunities for employment in local business, social enterprise, green/ high tech and micro enterprises are created; and
- Industrial job space is preserved while accommodating new uses and processes, which align with the evolving economy.

These DTES local economy principles support the city-wide principle of fostering a robust, resilient economy.

Principle 4 – Health and Well-being

Planning in the DTES strives to ensure that:

- Residents' basic health and social support needs are met to improve the quality of life (especially for vulnerable residents, women, and children);
- There is improved community safety, access to nutrition, addiction, mental health and other health supports; and
- Residents' sense of community belonging, inclusion, dignity and safety, which is fundamental to achieving a healthy neighbourhood, is improved.

These DTES health and well-being principles support the city-wide principle of fostering resilient, sustainable, safe, and healthy communities.

Principle 5 – Art, Culture, and Heritage

Planning in the DTES strives to ensure that:

- The arts, cultural, and heritage assets of the area are identified and key assets are protected;
- The local creative economy is strengthened;
- Community arts and artists are supported and celebrated; and
- The area's diverse cultural heritage is recognized and celebrated (including Aboriginal, Japanese-Canadian, Chinese-Canadian, labour movement, etc.).

These DTES art, culture, and heritage principles support the city-wide principle of enhancing culture, heritage, and creativity within the city.



Strathcona Business Improvement Association Recycling and Composting Hub



Heritage building in Chinatown

Principle 6 – Transportation

Planning in the DTES strives to ensure that:

- Transportation networks and connections, particularly for walking and cycling, within and through the DTES are convenient, comfortable and safe for people of all ages and abilities;
- Residents with disabilities and other physical challenges are mobile;
- Access to transit is improved; and
- Improvements to pedestrian safety and comfort on major streets are sought.

These DTES transportation principles support the city-wide principle of providing and supporting a range of sustainable transportation options.

Principle 7 – Parks and Public Open Space

Planning in the DTES strives to ensure that:

- Neighbourhood safety and accessibility is improved (lighting, quality of sidewalks, transportation networks);
- Public parks and open/green spaces are improved and increased;
- Public outdoor recreation facilities for all sectors of society (seniors, children, youth, and adults) are improved and increased and offer opportunities for marginalized residents to access basic hygiene facilities – showers, public toilets, etc.;
- Spaces for vulnerable people are provided and protected; and
- All residents feel at home in their neighbourhood.

These DTES parks and open space principles support the city-wide principle of providing and enhancing public open spaces, parks, and green linkages.



Hastings Street public realm and road improvements



Lunar New Year celebrations in Blood Alley, officially known as Trounce Alley.

3.0 Community Context

About the Community

As some of Vancouver's oldest neighbourhoods and the historic heart of the city, the DTES has a unique and diverse character, with mixed income residents living in several areas that are rich in history. The DTES is also strongly connected to its founding Aboriginal communities--including the Musqueam $(x^wm\partial\theta k^w \partial y \partial m)$, Tsleil-Wauthuth (*mi ce:p k^wotx^wilom*) and Squamish (*Skwxwú7mesh Úxwumixw*) First Nations), Japanese-Canadians, Chinese-Canadians and other ethnic and cultural groups. The uniqueness of DTES also stems from the early settlements in the areas of Gastown, Powell Street (Japantown), Oppenheimer, Chinatown and Strathcona, with their distinctive low- to medium-rise buildings and smaller scale architecture linked to the diverse communities and their cultural aspirations over time. The DTES is located on land that Aboriginal communities for generations. Many elements of Canadian history are rooted in the diverse communities of the DTES – the Chinese Head Tax, the forced displacement and internment of the Japanese-Canadian community during the Second World War, the displacement of First Nations and the residential school policy.

The community has considerable diversity; there are working poor and middle income families, couples and singles of all ages living in a range of housing. Residents are proud and value the sense of belonging and feelings of acceptance experienced in the area, and many struggle with complex challenges, including homelessness and affordable housing, unemployment, physical disabilities, addictions, and mental health issues. The area has numerous non-profit organizations, service agencies, and community groups offering critical support to these communities.

Population Characteristics

The DTES is a mixed income neighbourhood with singles, families, low to moderate income working poor, children, youth and seniors living in a wide variety of accommodation. It was estimated in 2011 that 18,477 people lived in the neighbourhood. Of these, the Oppenheimer District accommodates 6,108 (33 percent) people, followed by 5,760 (31 percent) living in Strathcona, 2,103 (12 percent) in Victory Square, 1,277 (seven percent) in Chinatown, 552 (two percent) in the Industrial Lands and 220 (one percent) in Thornton Park. Further details are available in the Local Area Profile prepared in 2013 and in Chapter 8.0.

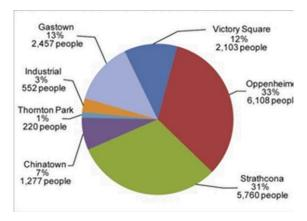


Figure 3.1 Downtown Eastside population (2006)

More than half of the residents are poor, dependent on Income Assistance support, pensions, charitable and social services. Rising rents and living expenses directly affect the nutrition and health of residents. There are several vulnerable groups including Aboriginal communities, children, women, youth, drug users, homeless, people affected by mental illness, disabled, seniors and sex workers. Added to this is the high percentage of seniors and a majority of the residents over the age of 45 years. The working poor and middle income families need additional childcare facilities, school spaces, access to retail stores and affordable housing.

Population Growth

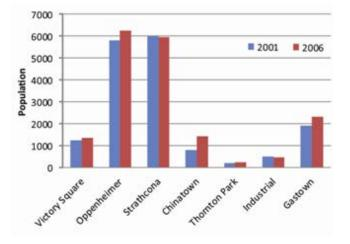
Over the last 10 years, the population of the DTES and the city as a whole grew by 10 percent. Implementation of the plan, and continued growth trends, may result in a potential population of approximately 28,000 to 30,000 by year 2041. This growth is dependent on a number of factors, including funding for social housing, and the uptake of marking development in the area.

Age Profile

According to 2006 Census data, 52 percent of DTES residents, some 9600 people are aged 45 or older compared to 39 percent and 224,915 in the whole city. Seniors also make up a significant group with 4000 (22 percent) aged 65+ or more compared to 75,990 (13 percent) in Vancouver as a whole. Some 1955 (or approximately 10 percent) of residents are children and youth compared to 103,415 (18 percent) in Vancouver as a whole.

Household Income

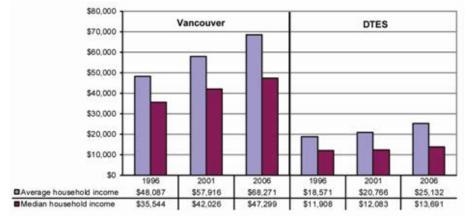
Based on the only available statistical data, Census 2006, the people of the DTES have the lowest median income (\$13,691 per annum) in the city – for the rest of the city the median income is \$47,299 per annum. This is a reflection of the large proportion of DTES residents on Income Assistance, pensions and other forms of assistance. Poverty presents a significant challenge to the community's health, social wellbeing and resilience as a whole.





Age Profile	DT	ES	Vancouver	
	2001	2006	2001	2006
Under 5 Years	335	435	23,695	24,730
5-19 Years	1,295	1,520	77,555	78,685
20 - 44 Years	6,415	6,675	246,045	249,725
45 - 65 Years	4,655	5,660	128,050	148,925
65+ Years	3,675	3,740	70,325	75,990







Language Spoken at Home

Over half of DTES residents speak English as their primary language and Chinese (including both Cantonese and Mandarin) is the next most frequent language spoken at home.

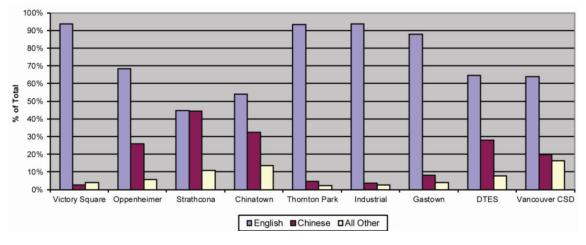
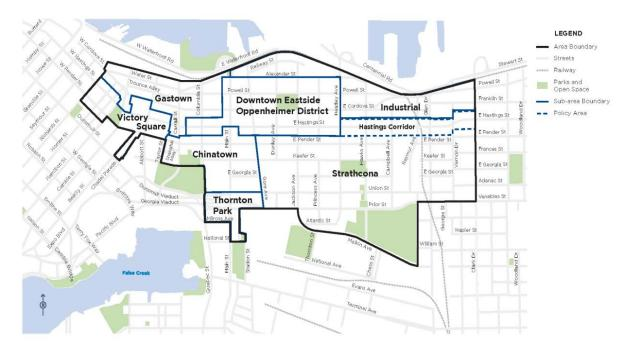


Figure 3.5 Language spoken at home

Neighbourhood Characteristics

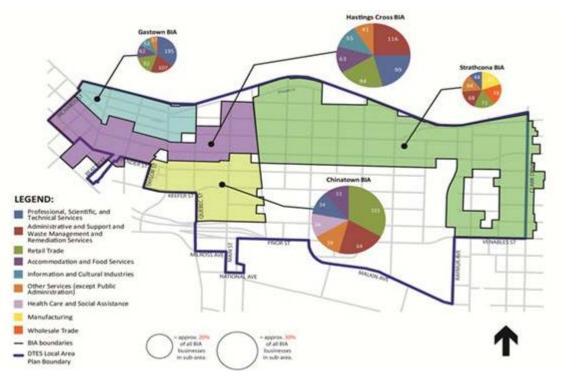
The diverse neighbourhoods in the DTES comprise seven distinct sub-areas including, Chinatown, Gastown, Oppenheimer District, Victory Square, Strathcona, Thornton Park and the Industrial Lands. These are shown on the following map and described more fully in Chapter 6.0 - Places.



Map 3.1 Downtown Eastside sub-areas and policy area

Economic Characteristics

The diversity and mixed economy of the DTES is depicted in the economic character of the different neighbourhoods. There are more than 400 businesses in Chinatown (Dunn and Bradstreet 2012; Local Area Profile 2013). The main economic sectors include retail trade, followed by administrative support, waste management and other services, professional services, health care and Income Assistance and accommodation and food services. Gastown has over 700 businesses, with a very strong professional, scientific and technical service economy, underpinned by administrative support and waste management, retail trade, accommodation and food. Hastings Crossing BIA has approximately 600 businesses, with its main sectors being administrative support and waste management, professional scientific and technical services, closely followed by retail. Finally, the Strathcona area has approximately 600 businesses mainly including manufacturing, wholesale trade, retail trade, administrative support and waste management and other services.



Map 3.2 Business Improvement Associations

The DTES contains four Business Improvement Associations (BIAs) which play an essential role in coordinating business interests, representing their membership needs and facilitating improvements in the neighbourhood to enhance the business environment. These are the Chinatown, Hastings Crossing, Gastown and Strathcona BIAs (see Map 3.2). The Chinatown Merchants Association is also an additional and important representative body working for Chinatown business interests.

The DTES local economy is increasingly linked to the regional and global economy with opportunities presented by its strategic geographical accessibility, industrial premises, and road, rail and adjacent port infrastructure. In addition, the relatively low rents and the older, unique spaces are very attractive to small start-up entrepreneurs in the new economy. Added to this high accessibility is the significant heritage value of the oldest neighbourhoods which provides potential to promote the mixed-use commercial environment, digital and animation activities, creative economy, retail products and services in an authentic heritage context (Gastown, Chinatown, Railtown in Strathcona and Powell Street

(Japantown).

In contrast, long-established businesses in certain areas such as Chinatown, often find it difficult to adapt to economic change. Factors such as low purchasing power of local residents, as well as smaller markets, affect business viability. Many family-owned businesses with aging owners are deciding to close down or sell. Studies done by Vancouver Economic Commission reflect a trend whereby the economy of the area is changing over time, with less industry and more retail, commercial and office uses (refer to the Local Area Profile 2013 and see Chapter 10.0 – Local Economy).



Chinatown newspaper merchant

The neighbourhood also has a complex local 'informal

economy' related to the survival livelihoods of at least half of its residents who are dependent on Income Assistance and pensions. Activities that make up this realm include self-employment through micro-enterprise, binning, vending, bartering and volunteering for income supplementation. The street market is an example of a community-based economic initiative bringing substantial opportunities for residents and a more permanent home for such vending markets is being sought.

The 'informal economy' plays a critical role in the ability for many residents to make ends meet. Poor skills and barriers to employment are being experienced by those who would like to have more meaningful employment or start their own business ventures. This is particularly the case for Aboriginal youth who traditionally secure part-time, low paying work and find it difficult to secure opportunities in more stable, higher-paying administrative, technological or professional-oriented sectors.

Employment

In 1996, 7020 (39 percent) of the 18,000 DTES residents considered themselves part of the formal work force, 5120 (73 percent) of these residents were employed and 1900 (27 percent) were unemployed. In 2002, it was estimated over 20,000 people were employed by 2,300 businesses in the area. The number of people employed in the DTES appears to have remained more or less stable in the last 10 years and most recent data in 2012 estimate 19,948 people work in the DTES. A large number of these workers commute into the DTES each day, since it is estimated only 900 (13 percent) of the local residents work close to their



Port Metro Vancouver, waterfront railyards, and industrial land

homes. Many DTES residents consider themselves employed in the informal economy as well, earning money from activities such as volunteering, vending, and entrepreneurism.

4.0 Planning Process

What is a Local Area Plan?

Local Area Plans are policy documents that provide long term guidance and direction for land use and service planning on a variety of topics, including social amenities, health, livelihoods, community wellbeing, land use, urban design, housing, transportation, parks and public spaces, cultural infrastructure, heritage features and community facilities. Over the next 30 years, the Local Area Plan will be used as the policy and coordination document guiding where public and private sector resources need to be invested to implement the plan proposals, manage development, assist in establishing new amenities and infrastructure, and support community building.

What has been the process to date?

The City worked with the DTES LAPP committee to formulate the Local Area Plan over a period of two years. In the initial resolution, Council gave clear direction for staff to take appropriate steps to ensure the low income community and other vulnerable groups were adequately represented and that the process included safe and respectful environments to ensure their input throughout the planning process. The committee represented a broad range of community members, including low-income residents, Aboriginal community leaders, Business Improvement Associations, residents, housing and social service providers and a school parent advisory committee representative.

The City and LAPP committee have also connected in many unique ways with residents, developers, businesses and other stakeholders to discuss issues and ideas for the future of the DTES. In this way, the Local Area Plan has been prepared in a partnership according to a signed Terms of Reference setting out the mutually agreed upon process, roles and responsibilities of all people involved (refer to the Appendices), seeking consensus where possible. The Terms of Reference, say that the "Local Area Planning Process will seek to describe a desired future for the DTES and create a framework of programs, policies and plans for city hall to follow to achieve that future. To do that the LAPP committee will reach out to as much of the DTES community as possible to document what is important to everyone, to describe where things seem to be going well and not so well, what can be done about them, and develop programs, policies and plans to ensure the best future for the community."

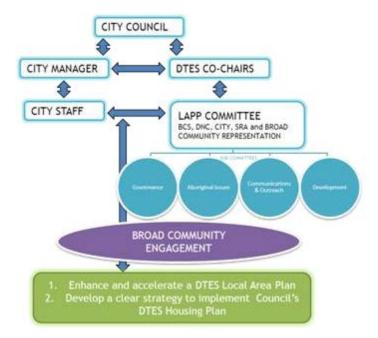


Figure 4.1 Downtown Eastside Local Area Plan Management Framework

The process of developing the plan was carried out according to a set of principles (refer to the full text of the Terms of Reference in the Appendices) which are summarized below:

- The primary purpose of the process is to improve the lives of DTES residents especially those on low income and the most vulnerable
- It will involve everyone and will overcome barriers to participation
- It will be transparent and accurately reflect all expressed view points
- It will represent the rich diversity within the DTES
- The City will encourage all interested in the DTES to work with the LAPP committee
- All opinions expressed throughout the planning process will be recorded.
- The planning process will consider social, economic and environmental issues.
- A Social Impact Assessment will be a priority of the LAPP.
- The LAPP committee will provide comments on all development initiatives within the DTES.
- The plan and its products will be developed by City staff in partnership with the LAPP committee

The LAP work plan is comprised of four phases or steps (see Figure 4.2): first, establishing the LAPP committee and reviewing where the community is now and understanding the community assets and key issues; second, planning where we want to go to and how to get there; third, preparing the draft plans/documents for public feedback and Council approval; and fourth, implementation and monitoring the results.

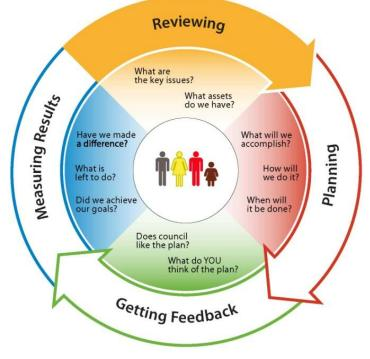
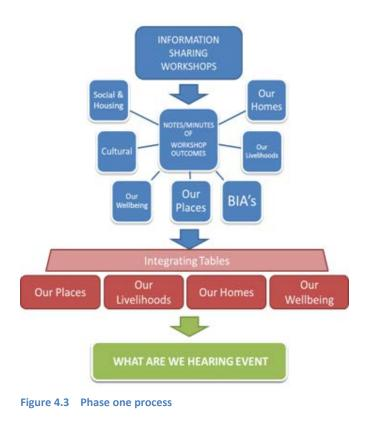


Figure 4.2 Downtown Eastside Local Area Plan phases

Since the inaugural LAPP committee meeting at the Chinese Cultural Centre on February 15, 2012, some 5,065 participants (note: this is not a count of the total number of individuals involved because some may have participated in more than one meeting) were involved as attendees or respondents. The LAPP committee spent approximately 470 volunteer hours working on the multiple issues encompassed by the plan.

In the first phase there were over 36 meetings, workshops, engagement and information sharing event, involving in excess of 550 participants (plus an additional 544 people consulted in the SIA assets mapping process). A regular biweekly meeting of the LAPP committee served as a platform in which members provided unique insight into the neighbourhood and shared ideas about its future. There were additional focus groups and workshops on key issues such as "livelihoods" and "homes" as well as outreach sessions targeted at a variety of different sectors ranging from cultural to housing service providers. With a total of 12 LAPP committee meetings, 12 Workshop and Public Outreach sessions and 16 subcommittee meetings and the public "What are we Hearing" event, the engagement process driving the first phase took in a wealth of valuable and diverse ideas integral to the planning process.



The second phase of the process involved a series of roundtable planning sessions clustered in four themes; Our Places, Our Livelihoods, Our Homes, and Our Well-being. These sessions worked with the key issues and information collected in the first phase to formulate possible action plans and strategies (emerging directions) projects and programs (refer to the Community Engagement report in Appendices). Additional roundtables were held with Post-Secondary education institutions (convened by Vancouver Community College), BIA's, Urban Development Institute, Heritage Vancouver and other

stakeholder partners. Two main public Emerging Directions Events and five more focus sessions were held on the Emerging Directions of the LAPP, followed by smaller public outreach events to obtain input from the public. An online questionnaire and comment questionnaire were available for additional input (a total of 318 submissions were received – refer to the Community Engagement Feedback Questionnaire Report in the appendices). These roundtable planning sessions, public outreach events amounted to more than 80 meetings and 12 workshops (see Figure 4.4). Public input on the draft local area plan was also received at outreach sessions held in all neighbourhoods.



What are we Hearing session

Community and Stakeholder Input

Key Issues

The initial phase of the planning process involved consulting the various community representatives and committee members to understand the key issues, challenges and opportunities in the Local Area. The key issues in the DTES expressed by participants and summarized below represent the prevalent and most common themes, but still only a small fraction of hundreds of diverse perspectives and experiences gathered from the LAPP committee members, residents, social and housing providers, arts and cultural service providers, and business improvement associations (more detail can be obtained from the Community Engagement Report).

Where possible the opinions and words of the community representatives are reflected below to honour their contribution to the planning process.

"Imagine coming out of your front door and your neighbour is no longer there. Imagine going out for a meal and your local eatery is not there. These are not just issues for people living on very low incomes. Many other residents who call the area home will face challenges as land values and rents skyrocket. So will local businesses under pressure from the same cycle of increasing land values, taxes and rents."

--Mike Harcourt, BCS Community Society

Our Our Places Our Utrelihoods Our Utrelihoods Our Utrelihoods Our Utrelihoods Our Utrelihoods Utrelihoods

Figure 4.4 Phase two process

Our Well-being

- All residents have a strong sense of pride about their neighbourhood and are committed to an improved quality of life for all.
- While gentrification is compromising residents' sense of inclusion, belonging, safety and connectedness, the process of change can also bring benefits, new opportunities for employment, housing and amenities.
- Many residents are dependent on welfare and pensions.
- Barriers prevent access to health and social services.
- Poverty and unemployment levels are high, affecting health and well-being.
- Access to affordable and nutritious food is inadequate.

- There is a lack of accessible and affordable childcare; the highest demand is for infant/toddlers (0 3 years) and school age children (5 to 12 years).
- The safety and security of residents (particularly women and children) are of concern.

Our Homes

- There is a housing crisis with a high number of homeless people in the area.
- Poor housing conditions in the Single Room Occupancy Hotels (SRO's) with management issues, low standards of maintenance, pests and mold.
- A shortage of social housing with self-contained accommodation.
- Pace of development change, rising rents and land values are displacing low income tenants.
- SRO rents are increasing over time.
- The SRO replacement program is too slow and the stock is ageing (and has declining standards of maintenance).
- Increasing land values will create fewer options for acquiring land for social housing on stand-alone sites
- The welfare shelter rate is too low (not enough singles units are affordable at welfare level income).
- There is a shortage of provincial and federal funding for required housing choices.
- There is a need for entry-level housing for families.
- Create opportunities for all to access affordable housing if they wish

Our Places

- Rapidly changing land use and development are leading to gentrification.
- Appropriate land use is needed in the right locations to reduce social impacts.
- Market developments are raising land values and displacing local residents and businesses.
- Public places require improvements and protection; there are too few parks and open spaces.
- Streets and lanes are not safe due to traffic speeds and crime.
- Aging recreation facilities need improvements.
- Low-income residents don't always feel at home in their own gathering places.
- There is a lack of stewardship and feelings of neighbourhood care and responsibility.

Our Livelihoods

- There is substantial poverty, unemployment and underemployment.
- Many storefronts are vacant, properties are ageing and deteriorating.
- Artists and local-serving businesses are being displaced by rising rents.
- Affordable, local-serving stores and restaurants are in short supply.
- Increasing pressure is being put on redevelopment and the need to revitalize the economy.
- The informal survivalist economy is a vital part of the DTES, but it is relatively unknown and fragile.
- Many people are dependent on informal livelihoods and support systems rather than formal employment.
- Safety and security concerns affecting property integrity and the operational aspects of businesses, movement of employees through the neighbourhood at certain times and external negative perceptions of the neighbourhood as an attractive place to do business.
- Relatively high costs (and complex regulatory environment) are involved in renovating older buildings to modern standards and codes.
- High commercial/retail vacancy rates contributing to economic decline, leading to vacant buildings not being marketed and an inability to meet occupancy standards.

- DTES has a relatively small local market as a result of unemployment, low purchasing power and a small local residential base.
- There are deteriorating links between DTES neighbourhoods as well as adjacent parts of the city resulting in less business and little strategic cooperation across the region's economy.
- Rising rent and property costs are caused by increasing assessment values, contributing to rising overheads for business owners, reducing competitive advantages.
- There are few opportunities for local unemployed or underemployed residents (particularly Aboriginal youth and people with multiple barriers) to obtain gainful employment or create local business ventures.
- Preservation of the industrial lands is considered to be a high priority.

Arts, Culture, and Heritage

- Affordable, multi-use studio space for all art disciplines is in short supply.
- Local artists are finding it difficult to maintain their livelihoods due to rising costs, regulations, and barriers to entrepreneurial creative-sector enterprises.
- Organizational and individual capacity limits affect the sustainability of the creative sector.
- Cultural and heritage assets are threatened by the pace of change.
- The diverse and unique cultural heritage character of the area is recognized as a critical asset needing protection.

LAPP Committee Member Vision Statements

A key milestone in the planning process involved the LAPP committee members sharing their individual vision statements to guide the policies in the Local Area Plan. The 10 year 'dreams' of several of the individual committee members include the following verbatim statements:

- "Our vision is stated in the CCAP visioning document: Condos are stopped; there is a stop to more zones of exclusion and a future place where low income people are feeling at home; safe; with decent housing; social housing; good things; special and innovative places; a place of sanctuary; where there is social justice I also agree with the CCAP vision; Strong sense of community; we are all talking together; a place for the Low Income people; creative people; safe for women; SRO's are replaced; enough shelters; end to police brutality
- I see us building a local economy; controlled gentrification; zoning control; a local economic /special development zone someone to be able to choose to live according to their needs and affordability; sharing; not only one income group would be in DTES
- Education being a priority, regardless of income; concerns related to cleanliness
- Lot of balance for mixed retail and industrial businesses; opportunities for small businesses; green zone initiative to be the greenest business district; partnering with social services; balance in housing; more green spaces; preservation of the artistic community and heritage; use economic opportunities for people to develop as people and a community
- Safe vibrant social, environmentally sustainable community; Aboriginal people will be fully housed and involved; LAPP would not be ending, gardens on roofs, green this place, training, build existing businesses: DTES not isolated de-colonizing ourselves to embrace opportunities; establishment of a Coast Salish Village and UN recognition of Aboriginal rights.
- Developing community around children and youth; safe; hope that the LAPP brings us together
- Assist Urban Aboriginal people who gravitate to the cities to settle here and live positively; Deal with the police on a Police Review Committee

- Remove the labels piled around people; see me as a human being; equalness from the bottom up; see change with affordable housing; there will be equality;
- A place where we have citizens and not consumers; shared public amenities and facilities; everyone feels comfortable; mixed communities; truly welcoming spaces; all backgrounds; employment, safe spaces and housing
- More collaboration and unity of all people; full of strength and drawing on what the community needs; city creating spaces dealing with homelessness and safety; all people feel welcome
- I want to see a big community centre; parks are far in between; need a park in the community; affordable housing for all of us; Work together and our voices must be heard
- A place where community can care and there is a place for everyone; Tax dollars not being spent on cops and ambulance calls no health care by ambulance; wake up no ambulance or police sirens; no lights from a next door agency; green spaces; need to know our history
- To see marginalized people empowered; protected; not dependent on resources from elsewhere; built up assets; our own food- other vision space for privileged to share spaces; understanding; welcoming people rather than condo's being pushed in
- Social housing at welfare rates; self-contained with bathrooms and kitchens; no need to show ID
 when you visiting your friends; community space for studios; aboriginal culture creativity; where
 people are not pushed away; keep existing services here for residents; end homelessness; job and
 business opportunities self-employed;
- Our Aboriginal Children will be our leaders; going to university
- Concerned about new agencies; very concerned the bar needs to be raised for the Low Income housing standards; new definition starting at the 100 block; SIA to start there as well; new housing plan; restored service agencies; Sex workers to have rights; and they will have choice, safe and be able to see an area for the sex workers; community education and empowerment; history must come back to this neighbourhood; embracing all residents as one community with equal recognition of people; no divisions between us; all to have a right to live here; vulnerable have opportunity; unity
- Peer run society in the artist community with opportunities for affordable artists spaces; Artists will not have to get permission for using local space;
- Helping people; harm reduction; much needed services for the marginalized; people getting work; people will have self-esteem and housing will be affordable
- Through working together we can create a safer space and a classless community; Low income people should have a choice to stay here; having the most voice in the LAPP;
- The Low Income Housing goals are met; affordable housing for those beyond core need; everybody's home regardless of class; neighbours care and support each other.
- Hopeful; know we can have a really strong healthy inclusive neighbourhood, live and work together, play together regardless of income or background; protected mixed community; safe for everyone; no bullying; a place that has a local swimming pool; people can work here, encourages jobs, a community that continues to be extremely generous, fair and listens and treats each other equally; a community dedicated to the community
- Preserving services, a sense of belonging; ensure the most marginalized feel comfortable first "

These vision statements have contributed towards the Local Area Plan and are reflected in the summary of the plan (see Chapter 5.0 – Plan Concept). The final plan incorporates many elements of these visions, with significant effort at balancing the various perspectives with the goal of a plan which will support a future for the DTES, which is sustainable and brings to fruition the vision statement which is the foundation for the plan.

5.0 Plan Concept

Vision

Community representatives and participants provided input to several vision sessions during the LAPP and their future 'dreams' were collected together into a vision statement as follows:

The Downtown Eastside (DTES) will continue to be a neighbourhood of communities providing sustainable, safe and healthy places for everyone to live and work. These communities will continue to value and cherish unique characteristics, including diversity, economic mix, culture and heritage. The neighbourhood will be made up of mixed-income communities with a range of affordable housing options (including social housing) for all residents, local serving commerce, social services and cultural activities where all feel welcome, valued and at home.



"We take care of each other" by Scott Chan, Anne Marie Slater, and Coleman Webb at Strathcona Community Centre

Plan Concept

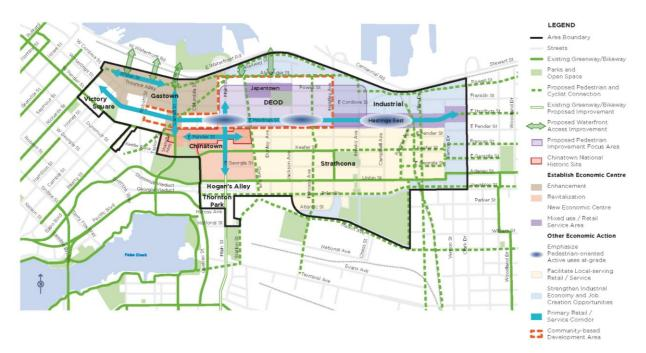
There are approximately 18,500 people living in the DTES and 60 percent of the population is lowincome with a median income of only \$13,700. Over half of the children and adults are living in poverty. This is a terrible situation that everyone agrees needs to improve, but there is limited senior government funding forthcoming. The Local Area Plan policies are designed to achieve a thoughtful balance which supports the continued development of a mixed-income community in the DTES *without* displacing Vancouver's poorest citizens. Achieving the future vision requires several conceptual approaches:

- Providing affordable housing choices for all incomes living in and wanting to live in the DTES because it provides the greatest housing affordability in the city;
- Create social housing and provide housing choice inside and outside the community for those who are homeless;
- Maintaining and enhancing the level of affordability that currently exists for singles (including seniors) and families;
- Improving the living conditions of low-income residents who still live in inadequate SRO rooms;
- Assisting vulnerable residents dealing with mental health and addiction challenges to find and maintain housing with supports;
- Motivate partnership contributions, including other levels of governments, developer, and nonprofits, to build new social housing, increase social and health supports, and improve affordability;
- Motivate senior levels of government to provide adequate levels of income supports to people receiving Income Assistance to cover the costs of basic necessities and motivate increased access to a range of employment and/or volunteer opportunities;
- Create an enhanced sense of inclusion, belonging, and safety for all, with a focus on greater safety for women, children and seniors;
- Secure critical community assets (including inexpensive, healthy food; showers; social service agencies; safe and friendly gathering spaces and shelter) which the existing residents need to thrive;
- Develop an inclusive, mixed local economy focused on retaining existing businesses, attracting new businesses which fit into the neighbourhood and enhancing local employment opportunities;
- Protect the neighbourhood's cultural and heritage resources and unique character where possible;

- Prioritize walking, cycling and transit, and seek to improve livability and community accessibility;
- Invest in arts and culture facilities, co-locate cultural and community space to improve service delivery by neighbourhood artists, and increase opportunities for local artists to become involved in the creative economy; and
- Implement an innovative Social Impact Management Framework primarily linked to a Communitybased Development area to protect identified community assets, and encourage a good neighbourhood fit for new developments and businesses in terms of a community agreement.

With these measures in place, market housing (both rental and strata) can proceed where appropriate without displacing the low-income residents. During the LAPP process, Council also asked staff to conduct a Social Impact Assessment as a priority. This innovative process involved approximately 600 low-income residents and mapped where critical community assets are located. The assessment formulated Social Impact Objectives linked to the strategies needed to mitigate effects of development change. These outcomes are an important contribution to the Local Area Plan policies and implementation strategies contained in this document. Along with the essential concepts of the plan, and the protection of assets identified as part of the Social Impact Assessment, a greater diversity of housing can be achieved using the principles of social sustainability.

Spatially, there will continue to be significant market condominium opportunities in Gastown, Victory Square, Thornton Park, Chinatown, Kiwassa, and the Hastings Corridor. The spatial layout of potential development opportunities and policy proposals in the DTES Local Area Plan is depicted below.



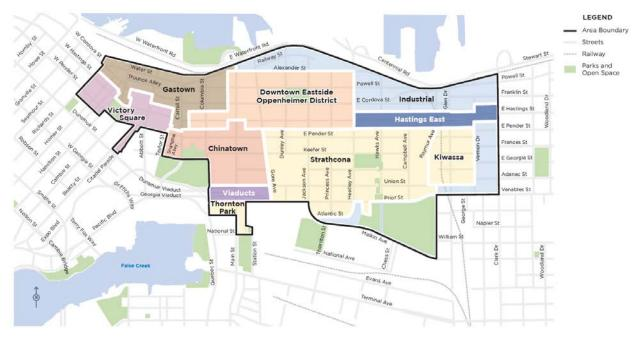
Map 5.1 Downtown Eastside potential development opportunities and policy proposals

6.0 Places

Introduction - A Community of Neighbourhoods

Vancouver's history can be traced in the places and people of the Downtown Eastside (DTES). Since the time immemorial existence of the Coast Salish people, to the old Granville town site, Chinatown and Powell Street (Japantown), the DTES is rich in history, culture and diversity. Settlement patterns and the area's strong links to industry and related transportation routes are still visible in the physical environment. Today, the DTES remains an area of diverse neighbourhoods and communities, each with its own unique character, as well as challenges and opportunities. This plan respects this diversity, and also acknowledges that the DTES is part of the broader city, and like all neighbourhoods will need to accommodate change as the city grows.

The DTES Local Area Plan (LAP) covers many distinct neighbourhoods and sub-areas, most of which contain a variety of mixed-uses, with residential, commercial and services uses. Each neighbourhood has a distinct personality which has developed over time, which together creates the diverse and dynamic identity of the broader DTES area. While the DTES is rich with historic buildings and places, one of the key community assets is the people, with many people and community groups having deep roots in the area. Each community's sense of place can often be linked to significant historical events, spiritual connections to previous generations, diverse faiths, access to resources, the physical environment and built form. Special and valuable places are often connected by important walking routes and streets.





Through the Local Area Planning process, the LAPP committee was instrumental in developing an understanding of "places", and has clearly stated that a successful plan should have a coordinated approach to addressing the social and physical aspects of the neighbourhood. This input, along with input by the broader community and the existing policy context, ensured a comprehensive understanding of "places" in the neighbourhood. This understanding serves as the framework, upon which the plan is built, with diagrams illustrating this framework. As a result of this input, the plan sets

out to strengthen the DTES as a community of neighbourhoods, and a healthy neighbourhood for all.

This chapter aims to describe how the various neighbourhoods of the DTES will evolve in the future, and identifies specific directions, policies, and strategies to guide and manage change and development. The sub-areas of the DTES are addressed under three categories: Neighbourhoods, Industrial Areas, and Special Opportunity Areas. This chapter should be read in conjunction with Chapter 7.0 – Built Form, which provides specific details regarding heights and densities for each sub-area.

City-wide Context and Policies: Making Places in the DTES

"Place-making" is the term used to describe the process and philosophy of creating interesting, welcoming and engaging spaces in the public realm. It relates not only to the physical amenities available in places like public parks, plazas and squares, and even sidewalks, but also the shared meaning that make certain places special and a focus for place-making in a community. Successful place-making is about creating opportunities for people to gather, interact, express themselves and find rejuvenation, which is accomplished not only by creating the right environment but also by strategic programming and stewardship in order to sustain and foster activity and functionality of the place.

In the DTES, there are many places with special meaning to the community. These range from parks and community centres, to broader character areas and distinct neighbourhoods. Some special places can be defined with specific boundaries, while others relate more to the community and residents that share the space, and are



Gaolers Mews in Gastown

not easily defined by lines on a map. There are also many opportunities for new place-making in the DTES, by building on untapped potential and connections, renewing existing places, or securing new places through future growth and development.

Early in the planning process, the LAPP committee identified memorable places, open spaces, and "community hearts" which collectively illustrate the great value people place on the entire DTES and the vast richness of opportunity in neighbourhood. These places and space include key public open spaces, including parks, plazas, streets, and lanes. Other residents and stakeholders also provided input on places and spaces important to them and where they would like focused attention for improvement. These inputs were layered with City-identified opportunities for improved walking and cycling connections, and areas of potential change through growth and development, and resulted in a framework and inventory of place-making opportunities for future consideration.



Chinese guardian lion overlooking CRAB Park and the industrial waterfront

The following diagrams illustrate how this framework evolved from early input by the LAPP committee, to an understanding of key "community hearts", to a framework of key areas of place-making opportunities that informed the final plan.



Figure 6.1 Evolution of place-making opportunities

While the community plays a significant role in determining places of meaning in the DTES, the City's regulations, policies, and capital and operational investments also shape these spaces and the communities where they are found. The policy context for Places in the DTES is discussed below, and forms the foundation for the community in the future.

Policy Context

The Local Area Plan is the first comprehensive plan for the entire DTES and its seven diverse neighbourhoods. The plan builds upon other significant planning work undertaken in past years, such as the DTES Housing Plan (2005), and updates key policies and directions as needed. Also informing the plan is the Social Impact Assessment completed as a priority of the plan work program. The SIA (discussed in Chapter 1.0) has resulted in the development of Social Impact Objectives (see Chapter 1.0 - Introduction, Section 1.3) and Social Impact Management Framework (see Chapter 18.0 - Implementation) that will guide and manage change and development in the neighbourhood going forward.

Local Area Plan Principles, and the underlying city-wide principles, discussed in Chapter 2.0 – Plan Principles also set the foundation for developing future directions for Places in the DTES. Drawing on these, the following high-level overall directions set the framework for development of 'places' in the DTES:

- Ensure diverse development that reinforces the prevailing and planned scale and character of each neighbourhood.
- Enhance and retain the social, cultural, and historical diversity of the DTES.
- Ensure affordable housing choices in the DTES and across the City, and encourage a mix of housing types and tenures.
- Ensure the formal economy connects to local needs and local livelihoods, and support and encourage local economic development
- Ensure residents are able to meet their basic needs to improve quality of life.
- Retain, improve and celebrate key community assets, and foster a sense of community belonging, inclusion, dignity and safety for all.
- Improve transportation networks and connections within and through the DTES, and enhance connectivity to adjacent areas and neighbourhoods.
- Improve and increase neighbourhood parks, open and green spaces.
- Pursue a safe, comfortable and accessible public realm throughout the DTES and encourage inclusive community programming.
- Engage DTES residents and stakeholders in planning and future development, and foster ongoing community and stakeholder partnerships.

Neighbourhoods

6.1 Victory Square

Victory Square is Vancouver's historic downtown and the transition area to the Central Business District. Named for Victory Square Park, a significant public park and ceremonial space, the area's primary streets include Hastings Street, Pender Street and Beatty Street.

The square is central to a number of post-secondary institutions which are in the local area – VCC, SFU (Downtown Campus and SFU Woodward's site), Vancouver Film School and other smaller institutions. For Vancouver's veterans, their families, and residents, the park's cenotaph is a special place as the site of the city's largest Remembrance Day ceremony.



A granite cenotaph stands in Victory Square as a memorial to the Vancouverites who lost their lives during the First World War.

Victory Square Park is also an important asset to the community as a place for residents, students and workers to socialize or sit quietly in a natural setting. Many people also come to the park to enjoy the regular summer programming of art and music.

As anticipated in the Victory Square Policy Plan (2005), the area has seen recent investment and redevelopment after years of decline, and has become a focus area for arts, culture and educational institutions. The mixed-use Woodward's development, opened in 2010, has brought renewed interest to the area around Victory Square, and it is anticipated that the area will continue to see investment into the future.





Map 6.2 Victory Square

Commemorative street sign

Policies

- 6.1.1 Facilitate compatible new residential and mixed-use development, while reinforcing the existing scale and character of the area.
 - Support rehabilitation of heritage buildings, including residential (SRO) hotels.
 - Encourage new development with a wide range of housing types, including market sale, social housing, secure market rental housing, and affordable homeownership.
- 6.1.2 Foster growth as an emerging centre for arts, culture, and higher education uses.
 - Encourage ongoing programming of public and semi-public spaces, including Victory Square Park and the Woodward's/SFU steps and Woodward's atrium, to include locally relevant programming and celebrations towards building shared identity.
 - Seek opportunities for the low-income community to access, use and benefit from arts, culture, and higher education facilities and institutions.
- 6.1.3 Support vibrant street activity through local commercial activities and enhanced public realm improvements.
 - Review retail use continuity requirements on Hastings Street, through the development of a Hastings Street Urban Design Framework (see Hastings Street section 6.6)
 - Develop a public realm plan as part of Hastings Street Urban Design Framework (see Hastings Street section 6.6).
 - Improve public realm with targeted investments.

6.2 Gastown

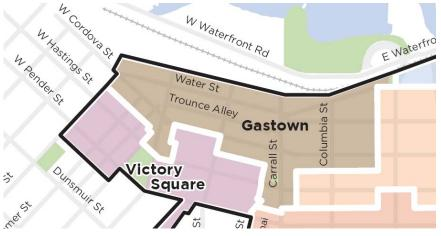
Vancouver's first municipal neighbourhood, Gastown has long been recognized for its historic value and rich architectural character. In 2009, it was designated as a National Historic Site. Predominantly defined by Water Street and Maple Tree Square, Gastown has significant public realm areas including the Carrall Street Greenway, the former CPR right-of-way, and Blood Alley Square. An important tourist destination and retail/service area, Gastown has attracted significant investment and redevelopment in recent years which is expected to continue into the future.



The Historic Gastown neighbourhood

Gastown is an important mixed-use commercial district, tourist destination, office/retail/service and residential area. It is home to a mix of people with different income levels, and a diverse array of retail stores including art galleries, award-winning restaurants, independent fashion boutiques, and modern furniture stores. One of its greatest strengths is the deep commitment its residents, property owners and business community have to the success of neighbourhood, demonstrated through their ongoing engagement in neighbourhood issues and the longevity of annual community events and public space programming. In recent years, the Gastown area has attracted significant interest and investment, including the rehabilitation and conservation of numerous heritage buildings, as well as the establishment of many new and popular businesses. This interest in the area is expected to continue into the future.

Several key open space assets to the DTES community are located within or adjacent to Gastown, including Blood Alley Square, Pigeon Park and CRAB Park. CRAB Park plays a pivotal role in the lives of the Aboriginal community, with profound linkages to the heritage of this area as Coast Salish territory. Residents go down to the park for summer picnics and festivals, to let their dogs frolic in the large off-leash area, to relax, to get exercise and to take in the unobstructed views of the mountains and downtown skyline. Many also spend quiet time here to reflect near the Missing Women's Memorial. This park is also highly valued as the only waterfront access that exists in the DTES.





Gastown Business Improvement Association street banner

Map 6.3 Gastown

- 6.2.1 Retain the historic building scale and character of the area, while supporting compatible new development.
 - Support rehabilitation of heritage buildings, including residential (SRO) hotels.
 - Support development of small frontage lots (less than 75 feet) through development relaxations and available tools.
 - Encourage new development with a wide range of housing types, including social housing and secure market rental housing, market sale and affordable homeownership.
 - Encourage rehabilitation of the Stanley New Fountain Hotel (36 West Cordova Street), adjacent to Blood Alley Square, support consideration of social housing, social enterprise space, artist live-work studios, active ground floor uses, and other public amenities as part of redevelopment.
 - Encourage rehabilitation of the Merchant's Bank building (1 West Hastings Street), adjacent to the recently upgraded Pigeon Park, and support consideration of active ground floor use, social enterprise space, and other public amenities.
- 6.2.2 Retain the predominant retail and commercial character with tourist-oriented goods and services, destination shops, boutiques, restaurants, and offices, and support a vibrant street life by retaining the character of the existing public realm
 - Undertake improvements to Water Street and Maple Tree Square, including the public realm, pedestrian, cyclist, and traffic safety, and introduce amenities for community programming and celebrations.
 - Rehabilitate Blood Alley Square/Trounce Alley, to improve the public realm, increase safety and introduce programming, with support for community stewardship as a shared space, including opportunities for the low-income community
 - Open the former CPR right-of-way, a historic rail corridor linking False Creek to the Burrard Inlet, to public access to enhance walkability and pedestrian amenity, per existing right-of-way agreements, and seek agreements where none exist.
 - Support the community in stewardship and programming of the Carrall Street Greenway and Blood Alley Square.
 - Investigate the feasibility of introducing a continuous pedestrian movement system from Maple Tree Square to the Waterfront Station in partnership with Port Metro Vancouver.
 - Explore an improved connection to CRAB Park and the waterfront from the north foot of the Carrall Street Greenway, with related pedestrian/bicycle bridge infrastructure, in partnership with Port Metro Vancouver.
 - Seek to improve walking and cycling connections to commercial areas and to other neighbourhood areas.

6.3 Chinatown

Vancouver's Chinatown is one of the last remaining, large historic Chinatowns in North America with a section (Chinatown HA-1) formally recognized as a National Historic Site of Canada in 2011. It is an important cultural and tourist destination, and has long-served as a market district for specialty Asian goods and services. The Chinatown area includes several prominent retail and service streets, such as Pender Street, as well as numerous secondary streets that access other adjacent areas. Public spaces are defined by larger public and private parks and open space, such as the Dr. Sun Yat-Sen Classical Chinese Garden, as well as the fine-grained pattern of streets, lanes, breezeways and courtyards.



East Pender Street in historic Chinatown

The City has worked with the Chinatown community on revitalization and neighbourhood planning issues since the early 2000s, including adopting the Chinatown Vision Directions in 2002. To support economic revitalization and residential intensification, Council adopted the Rezoning Policy for Chinatown South in 2011, which allows for consideration of additional height in support of enhancing heritage, culture and affordable housing projects. After over a decade of community engagement and implementation projects, Council also adopted the Chinatown Neighbourhood Plan and Economic Revitalization Strategy in 2012.

The Chinatown Neighbourhood Plan summarizes the work undertaken with the community, and summarizes Council's policies and actions in five broad areas: Heritage and Culture, Built Form and Urban Structure, Land Use, Public Places and Streets, and Community and Economic Development. The Economic Revitalization Strategy identifies key short and medium-term actions to support Chinatown in the years ahead, with priority on actions that can be accomplished in one or two years. These actions focus on supporting the business community and developing a diversified retail mix, recognition of the area's history, and targeted public realm improvements.

Chinatown has seen increased development interest in recent years, including heritage building rehabilitation as well as new mixed-use development. The focus going forward will be to accelerate implementation and implementation of the Economic Revitalization Strategy, and to continue to work with the community to advance neighbourhood revitalization.





Chinatown Memorial Square

Map 6.4 Chinatown

- 6.3.1 Accelerate implementation of the Chinatown Economic Revitalization Strategy's (CERS) three strategic directions:
 - 1. Thriving Business District
 - 2. Historic Neighbourhood Revitalization
 - 3. Vibrant Public Spaces
- 6.3.2 Retain the predominant retail and commercial character with tourist- and resident-oriented goods and services, restaurants, and offices through economic revitalization.
 - Continue working with the Vancouver Chinatown Business Improvement Association, Vancouver Chinatown Merchants Association, and VEC to implement the Chinatown Economic Revitalization Strategy.
 - Develop a vibrant night time lighting (including neon) and signage strategy reflective of the area's rich history and informed by contemporary energy efficient technology.
 - Examine zoning and development recommendations that may arise from this work (i.e. maximum frontages or floor areas for certain uses to support and retain small, local businesses).
- 6.3.3 Encourage residential intensification through compatible new mixed-use development, while reinforcing the existing scale and character of the area.
 - Support rehabilitation of heritage buildings including Chinatown Society Heritage Buildings and residential (SRO) hotels.
 - Encourage new development with a wide range of housing types, including social housing and secure market rental housing, with a focus on seniors housing as well as market sale and affordable homeownership options.
 - Facilitate development of small frontage lots (less than 75 feet) by modifying the Parking Bylaw to provide tools to reduce the amount of parking required on site.
 - Consider rezoning applications in specific areas as identified through the Historic Area Height Review and in the Rezoning Policy for Chinatown South (HA-1A) in support of public benefits.
- 6.3.4 Pursue the rehabilitation of the heritage buildings owned by Chinatown family and benevolent associations (Chinatown Society Heritage Buildings), as community and cultural anchors critical to the authentic revitalization of Chinatown.
 - Establish a grant program to assist the Chinatown Society Heritage Buildings with the development of rehabilitation plans and with capital upgrades.
 - Work with the Chinatown Society Heritage Building Association to develop a robust rehabilitation strategy, including new tools and incentives, leveraging partnerships and fundraising, and facilitating and supporting the implementation of building rehabilitation plans.
- 6.3.5 Support strategic public realm improvements to enhance and improve public realm quality and amenities and create vibrant public places.

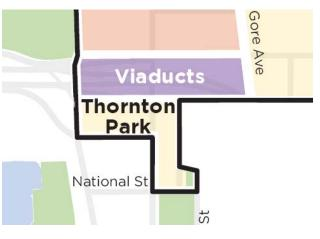
- Encourage the revitalization of laneways through community-led temporary installations and development opportunities, including lighting and active uses, while ensuring the lanes continue to function for services.
- Pursue completion of the Silk Road wayfinding and public realm initiative by introducing greater connectivity, pedestrian and interpretive amenity while improving comfort and safety.
- Extend and develop special signage programs to support storefront improvements, such as awning replacement, neon lighting, and activation of vacant storefronts.
- Seek to improve walking and cycling connections to commercial areas and to other neighbourhood areas.
- 6.3.6 Provide strategic support to the community towards the retention and enhancement of key cultural anchors including the Dr. Sun Yat-Sen Classical Chinese Garden, the Chinese Cultural Centre of Greater Vancouver including their museum and archives, as well as the Chinatown Society Heritage buildings.

6.4 Thornton Park

The Thornton Park area of the DTES is a small mixed-use district flanking Main Street, south of Chinatown and the Georgia and Dunsmuir Viaducts. It is part of a larger area located east of False Creek that includes Pacific Central Station and the large urban Thornton Park. This area is an early example of transit-oriented development in the city that followed Expo 86 and the transition of the area from

industrial use to a mixed-use residential and commercial area, with several high-density mixed-use buildings developed around the Main Street-Chinatown SkyTrain Station. The small portion of this area in the DTES includes several heritage buildings and a limited number of development sites.

Due to the proximity of this area to several areas under concurrent study, including North East False Creek, Georgia and Dunsmuir Viaducts, the Eastern Core and the False Creek Flats, the plan does not make policy change recommendations, but defers to the outcomes of those ongoing studies.





Policies

- 6.4.1 Facilitate compatible new residential and mixed-use development, while reinforcing the existing industrial and commercial uses and the scale and character of the area.
 - Support rehabilitation of heritage buildings, including residential (SRO) hotels.
- 6.4.2 Encourage a range of housing types, including social housing and secure market rental housing, and consider rezoning for additional density to create new social housing.
- 6.4.3 Review the Thornton Park area of the Downtown Eastside as part of the planning work program for the Georgia and Dunsmuir Viaducts and the False Creek Flats areas, and pursue opportunities

for improved public open or green space and improved connectivity with adjacent neighbourhoods.

6.5 Downtown Eastside Oppenheimer District

The Downtown Eastside Oppenheimer District (DEOD) is a central neighbourhood of the DTES and is the heart of the low-income community. With its origins dating back to pre-settler history as the site of seasonal trading camps of the Coast Salish aboriginal communities, the area has been home to numerous immigrant groups over the past 120 years. One of its most notable early associations is with the Japanese-Canadian community; as well it has longstanding linkages to industry and the labour movement.



Asahi Juniors, a Japanese-Canadian baseball team, in Oppenheimer Park (1923)

Significant community gathering places in the area include the Carnegie Community Centre, which offers various programs and services, a library reading room and an affordable cafeteria and is a place where low-income residents feel safe, included and accepted. Oppenheimer Park is another of the most important places in the DTES. Its field house is an important gathering and activity space for community members, and the park's washrooms, basketball court, playground, benches and baseball diamond are valued and utilized by all.

The DEOD area also forms the majority of the Community-based Development Area (see Section 6.11), where the greatest concentration of community assets are located for low-income and vulnerable people, as determined through the Social Impact Assessment conducted in the neighbourhood.(see Chapter 18.0 – Implementation for details on how these assets will be managed into the future).



City-owned social facilities, like the Evelyne Saller Centre, prioritize survival needs for DTES residents

The Downtown Eastside Oppenheimer Official Development Plan (DEOD ODP), adopted in 1982, recognizes the area's unique social, physical, heritage and economic issues. The 1982 plan aimed to preserve and improve low-income housing and ensure the area would remain a low-income community by establishing a low base density, with bonus density for projects with social housing. The goals of the DEOD ODP by-law are still relevant today, and how the area evolves and develops is a critical factor in the ability for low-income people to remain in the neighbourhood in the future.

The DEOD ODP divides the area into four sub-districts, each with a distinct role and identity. Sub-area 1 includes the two primary corridors through the neighbourhood, Hastings Street and Main Street, while Sub-Areas 2, 3 and 4 are located around Oppenheimer Park, an important place to the Japanese-Canadian, Aboriginal and low-income communities. Many properties in this area have low-barriers for redevelopment, being either underdeveloped with one or two storey buildings or vacant. The plan seeks to create a supportive environment for managed redevelopment that will bring benefits to the entire community.



The Downtown Eastside Oppenheimer District, looking eastward from Columbia and Hastings Streets.

Plan directions for the DEOD are informed by the DTES Housing Plan, adopted by Council in 2005. The Housing Plan identifies the DEOD as a key target area to improve the condition and quality of housing by replacing SROs, given that many of the SROs are located in the DEOD and the greatest capacity for replacement resides in the DEOD and the Hastings Corridor. The Housing Plan also states that if market development becomes feasible and attractive in the DEOD despite the 20 percent social housing requirement, then the zoning should be reviewed to ensure that the area can still maintain its role to provide affordable housing for low- and moderate incomes. This analysis has been undertaken, and the plan sets new directions to ensure the area can still meet the objectives established in the Housing Plan.

The plan affirms the base development rights for the neighbourhood, and updates the zoning's bonus density mechanism to meet the goals of the Housing Plan by prioritizing the area for rental housing. Using innovative development models, the City will encourage mixed-income rental buildings (60 percent social housing and 40 percent secured market rental), to build and support sustainable social housing units and encourage market rental development rather than strata-ownership housing in the area.

In addition to housing, the plan identifies and encourages commercial activity in the DEOD through upgrading existing commercial uses and developing new commercial uses which serve both local residents and the working population. This will be achieved through land-use policies to ensure locally-serving uses meet the needs of residents, and through future exploration of retail policies to encourage and support small, local businesses (i.e. maximum frontages or floor areas for certain uses). In addition, moderate bonus density is available without the social housing requirement to support the expansion of existing commercial and industrial uses. (see Chapter 7.0 –Built Form and Chapter 10.0 – Local Economy for details.)



Local commercial business on Gore Avenue



Map 6.6 Downtown Eastside Oppenheimer District



Figure 6.2 Conceptual illustration of Powell Street and Jackson Avenue during the annual Powell Street Festival in Oppenheimer Park, looking northwest, showing potential development, public realm enhancement and local economic revitalization.

Policies

- 6.5.1 Prioritize the area for affordable rental housing for low and moderate income and for the provision of 60 percent social housing units and 40 percent secured market rental housing units.
- 6.5.2 Facilitate compatible new residential and mixed-use development, while reinforcing the existing scale and character of the area.
- 6.5.3 Support developments with social housing or significant heritage assets by offering additional height and related bonus density.
- 6.5.4 Pending the completion of a comprehensive parking strategy for the area, consider parking relaxation policy for the DEOD for social housing and secured market rental housing projects where:
 - (a) all of the residential units are social housing; or

(b) 60 percent of the residential units are social housing and 40 percent of the residential units are secured market rental housing.

6.5.5 Prioritize the area for implementation of actions and strategies related to social housing, local economic development, community health and well-being needs and issues (see Chapter 18.0 - Implementation).

- 6.5.6 Support strategic public realm improvements to improve public realm safety, quality, and amenity, particularly for vulnerable populations.
 - Review existing truck routes for opportunities to improve pedestrian safety and make necessary improvements.
 - Enhance key intersections by encouraging active, locally-serving ground floor uses.
 - Seek to improve walking and cycling connections to commercial areas and to other neighbourhood areas.
- 6.5.7 Support Japanese-Canadian and Aboriginal culture and heritage through public realm improvements, public art, events and programming and strategic development and heritage rehabilitation opportunities.
 - Work with the community to develop an inclusive Powell Street (Japantown) Revitalization program and public realm plan.
 - Encourage community programming including celebration, and interpretive amenities.
- 6.5.8 Support the expansion of local business by offering a moderate amount of bonus density (0.5 FSR) to existing commercial and industrial uses for the expansion of floor space, without requiring the delivery of social housing.
- 6.5.9 Review retail continuity requirements, with the goal of increasing pedestrian activity, commercial and service uses, and general vitality to Hastings Street, Main Street, and Powell Street.



Figure 6.3 Conceptual illustration of Hastings and Main Streets, looking west, showing potential development, public realm enhancement and local economic revitalization.

6.6 Hastings Street (including Hastings East – M1)

Hastings Street is the principal street of the DTES, crossing most neighbourhoods and serving as a significant regional transportation route. This street has always had different character areas along its stretch, and today it still embodies different roles as it passes through different neighbourhoods. In certain sections, it was once a historic "great street", with a vibrant commercial and retail function, with high pedestrian volumes and numerous small businesses serving local residents. Today, certain sections of Hastings Street serve as a living room for people living in single room occupancy hotels (SROs). For these DTES residents, Hastings Street is a place to meet friends, get support, access services and feel like they belong.

An objective of the plan is to make Hastings Street a "great street" again, with focussed efforts on building vibrant hubs along different sections to meet the needs of the communities through which it passes. To do this, the plan addresses the Hastings Street corridor in three parts: Hastings – West (Victory Square), Hastings – Centre (DEOD - Sub-area 1), and Hastings – East (M1) for which smaller sub-areas have been proposed (Heatley Avenue to Campbell Avenue, Campbell Avenue to Glen Drive, and Glen Drive to Clark Drive). Further, it sets the foundation for additional work to develop and detailed urban design framework including a public realm plan for this significant corridor.

The most significant change to Hastings Street in the plan is establishing a new mixed-use neighbourhood in Hastings – East, from Heatley Avenue to Clark Drive, currently zoned for industrial use (M1). This area is currently designated as "let-go" in the Industrial Lands Policies and has been an area of Council direction for consideration of residential development pending supporting policy for many years. This area will include a mix of housing types, and will leverage new social housing in addition to creating a local-serving retail and service area to serve the existing Strathcona community as well as new residents.



Map 6.7 Hastings Street



Figure 6.4 Conceptual rendering showing potential development of Hastings Street between Hawks Avenue and Clark Drive, looking northwest.



Figure 6.5 Conceptual illustration of Hastings Street and Hawks Avenue, looking east, showing potential development, public realm enhancement and local-serving retail.

- 6.6.1 Require that the nature of Hastings Street is considered in all developments, with particular focus on improving it as a shared corridor between several neighbourhoods with distinct needs and interests.
- 6.6.2 Work with the community to prepare a "Hastings Street Urban Design Framework", including developing Urban Design Guidelines (for Gore Avenue to Clark Drive) and a public realm plan (Richards Street to Clark Drive). Specific components of this work will include, but not be limited to:
 - Identification of corridor study areas and sub-areas;
 - Massing/scale and frontage;
 - Set-backs, privacy and livability;
 - Architectural expression;
 - Ground oriented uses, including related flanking street;
 - Parking/loading systems, and utilities;
 - Lane interface, including safety and vitality, impact mitigation between industrial/commercial and residential uses;
 - Important public views, view protection, and solar performance;
 - Pedestrian experience, including storefront and related public realm design including street trees, lighting and signage;
 - Public open space and plazas;
 - Public art and interpretive features; and
 - Cycling infrastructure for commercial areas, such as access, bike racks, wayfinding, etc.
- 6.6.3 Support development of a mixed-use neighbourhood in Hastings East (from Heatley Avenue to Clark Drive) through rezoning, including residential with 20 percent to 30 percent social housing (for families and singles) and the balance as market rental or strata housing:
 - Encourage a mix of commercial, service, and retail uses at grade, with light-industrial uses where feasible.
 - Establish a pedestrian-oriented, local-serving retail and service area on Hastings Street between Heatley Avenue and Campbell Avenue.
 - Maximize delivery of on-site social housing, with a focus on families, through new development.
 - Enhance key intersections and introduce pedestrian amenity space while improving accessibility and connectivity.
 - Reinforce local importance of key community assets through programming, celebrations, and enhanced public amenities and interpretive features.
 - Explore the retention, rehabilitation, and integration of older buildings into new development where feasible.

6.7 Strathcona and Kiwassa

Strathcona is a primarily residential neighbourhood that forms a significant portion of the DTES, with Kiwassa being a smaller sub-area within Strathcona. It is a diverse neighbourhood with a mix of residential homes, including single family, co-ops, apartments, and several medium density social housing developments. Some areas of Strathcona also include light industrial uses, wholesaling and commercial activities.

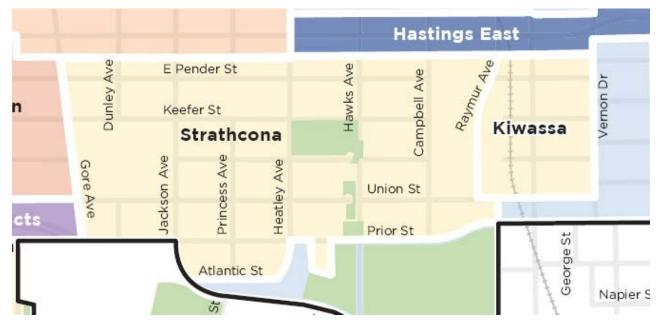
There is a rich history to this area, not only in the characteristic heritage homes and buildings, but also in the people and places that have called Strathcona



A local shop across from MacLean Park

home over the years. The neighbourhood underwent a comprehensive planning program in the early 1990s, which resulted in several initiatives to protect and strengthen the residential character of the area. The objectives identified through this work continue to guide planning in the area, and the plan aims to continue their implementation.

For the purposes of the plan, the Strathcona and Kiwassa area are discussed in three sub-areas: the main residential area of Strathcona, Kiwassa – West, and Kiwassa – East.



Map 6.8 Strathcona and Kiwassa

Policies

- 6.7.1 Preserve and enhance the existing residential heritage character of the Strathcona residential area.
- 6.7.2 Encourage new development to include a range of housing types with an emphasis on family housing.
 - Subject to technical review and mitigation of railway proximity issues, support residential development of industrially zoned lands through rezoning in Kiwassa West area, east of Raymur Avenue, with a focus on family housing and choice of use at grade, to include 20 percent social housing.
 - Subject to technical review and mitigation of railway proximity issues, support residential development of industrial zoned lands in Kiwassa East area through rezoning, with a focus on family housing and choice of use at grade to include 20 percent social housing.
 - Rezoning of other sites only considered to increase social housing units on existing sites or for social housing, or secured market rental housing on sites along Gore Avenue.
- 6.7.3 Encourage a special creative precinct focusing on artists, light-industrial, and related production activities.
- 6.7.4 Seek to improve and expand pedestrian and bicycle connectivity between Strathcona, Kiwassa, and other neighbourhoods, to ensure safety, comfort, and amenity.
 - Ensure rail corridor functionality while prioritizing community safety.
 - Improve pedestrian bridging over rail corridor with related adjacent development.
 - Build upon existing street closures with interpretive and pedestrian amenity, such as wayfinding, public art, etc.
 - Improve connectivity to the Eastern Core and False Creek Flats and introduce public open space and interpretive amenity where possible.
- 6.7.5 Work with the community to prepare a "Kiwassa Urban Design Framework", including developing Urban Design Guidelines and a Public Realm Plan. Specific components of this work will include, but not be limited to:
 - Massing/scale and frontage.
 - Set-backs, privacy and livability.
 - Architectural expression.
 - Ground oriented uses, including related flanking street.
 - Parking/loading systems, and utilities.
 - Urban systems, including movement and connectivity.
 - Railway interface and proximity issues, including safety and impact mitigation for both residents and rail corridor users.
 - Important public views, view protection, and solar performance.
 - Pedestrian experience, including related public realm design including street trees, lighting and signage.
 - Public open space and plazas.
 - Public art and interpretive feature.

Industrial Areas

6.8 Railtown

Railtown is a small industrial area of the DTES, defined by its unique built form and street configuration. Centred primarily around Railway Avenue and Alexander Street, from Princess Avenue to Main Street, Railtown is an informal sub-area of the larger industrial area supporting the rail and port. In the western portion of the Railtown area, there are a large number of heritage warehouse buildings that have been converted to office use. Community interest has developed around identifying and marketing Railtown as a special area, with emphasis on the growing cluster of small, high-tech, creative, and design sectors, noting there are successful industrial uses and businesses are also located in the area.



Industrial operations

Policies

- 6.8.1 Affirm and update Railtown's role as a historic warehouse district with a mix of local, regional, national, and global-serving industrial and office uses.
 - Explore changes to industrial zoning classification of Railtown, or a portion thereof, to support additional office use which aligns with the evolving cluster of technology related small businesses while maintaining a minimum requirement of 50 percent industrial use, consistent with industrial lands policies.
 - Improve and expand pedestrian and cycling connectivity to adjacent neighbourhoods.

6.9 General Industrial

The origins of early Vancouver as a resource industry and transportation hub, is still evident in the large amount of industrial lands and active rail corridors in the DTES and broader area. These industrial lands are still highly active and are an important part of the city and region's economy. Protection of industrial lands has been a long-standing Council and regional priority, and is reflected in the updated Regional Context Statement (2013) and the Industrial Lands Policies (1995).

Policies

- 6.9.1 Maintain as local, regional, national, and global- serving industrial areas with key transportation infrastructure and connections.
- 6.9.2 Work with BIAs to better understand the needs of local industrial sector, including ways the city can support and foster growth and intensification of industrial uses, as well as potential infrastructure and transportation network improvements.
 - Support local industry clusters in areas of economic growth and social enterprise.
 - Introduce greater connectivity to Grandview-Woodlands industrial areas and improve safety.

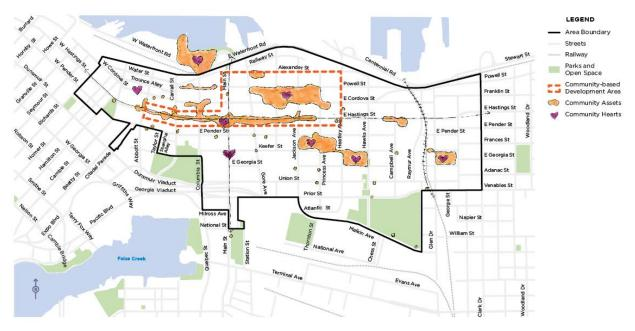
- Introduce pedestrian amenities, enhance pedestrian views north and achieve improved connectivity.
- 6.9.3 Continue to work with the Vancouver Economic Commission, Port Metro Vancouver, BIAs, and the community towards improved connections to the waterfront and other place-making opportunities.

Special Opportunity Areas

6.10 Community-based Development Area (CBDA)

A key outcome of the SIA was the identification of a range of community assets important to the lowincome community in the DTES (Refer to the DTES Social Impact Assessment Study). Some of these assets were considered critical because of their role in the provision of basic needs such as food, clothing, shelter, inclusion and safety. The majority of these community assets are located in the heart of the DTES, primarily the DEOD and along Hastings Street. They include social housing, affordable food stores, social and peer support services, gathering places, and cultural community places of spiritual significance.

The plan identifies this core area of assets as a Community-based Development Area (CBDA). Many of the community assets located here are critical to the health and well-being of low-income and vulnerable people, and could be at risk if not carefully managed. The CBDA is the focus area for many of the implementation actions recommended through the plan, and where special and innovative measures will be taken to ensure that new development and other initiatives benefit the low-income community (see the Social Impact Management Framework discussed in Chapter 18.0 - Implementation for further discussion).



Map 6.9 Community-based Development Area

Policies

- 6.10.1 Maintain as a key geographic area supporting the low-income community by retaining and improving existing housing stock, providing opportunity for new affordable housing, preserve and/or renew critical community assets by tracking their resilience and supporting new developments and other initiatives that bring benefits to the whole community.
 - Pursue implementation of a new Social Impact Management Framework, ongoing community and stakeholder partnerships, and the implementation of the Local Area Plan Action Plan, as set out in Chapter 18.0 Implementation.
 - Protect and strengthen critical assets by facilitating the acquisition of appropriate space, tenure, and rents in new developments or City-owned buildings.
 - Implement an enhanced notification process for major developments in the Downtown Eastside, to better engage the low-income community in planning processes.
 - Ensure that all City of Vancouver staff working in the Community-based Development Area are informed of the Local Area Plan and the Community-based Development Area, and are provided with opportunity for awareness and sensitivity training in the following areas: addictions, mental health, homelessness, poverty, Aboriginal reconciliation, and multiculturalism.
- 6.10.2 Encourage new businesses and services that are committed to social responsibility and provide benefits for all residents.
- 6.10.3 Improve public realm, vitality, accessibility, and safety for all residents with targeted improvements where needed, such as curb ramps and bulges, improved pedestrian lighting etc.
- 6.10.4 Identify creative practices and social innovation as a means to achieving the Social Impact Objectives (see Chapter 1.0 Introduction) in this area in particular.

6.11 Higher Building Sites

The Historic Area Height Review (HAHR - 2010) was a study of the historic core of the DTES including Chinatown, Gastown, Victory Square and a portion of Hastings and Main Streets. This area is rich with history and has played a key role in the shaping of Vancouver's current identity, but it is also a living community and has undergone significant change in the past decade. To ensure that the form that future development takes is respectful of the unique character of the area, the City explored and consulted with the community on opportunities for additional height and density in the Historic Area.

The purpose of the HAHR was to inform the Chinatown Community Plan that was being developed, and to inform how the City responds to rezoning enquiries for taller buildings in the Historic Area. Guiding objectives of this work were:

- To provide direction for growth and development in the Historic Area;
- To maintain the Historic Area's character and general building scale; and
- To ensure significant new development potential that may result from this study generates public benefits and amenities for the area, such as affordable housing, heritage conservation, social and cultural facilities.

In 2010, City Council reviewed the outcome of the HAHR work, and made several policy decisions to guide future development in the area. Some of the HAHR decisions were implemented through the

Rezoning Policy for Chinatown South, with the balance of the decisions being formally inducted as policy through the LAP. Most of these decisions are described in Chapter 7.0 – Land Use and Built Form. In addition to the opportunities described in the *Rezoning Policy for Chinatown South*, Council endorsed two locations for Higher Buildings in the Historic Area.

Policies

6.11.1 In the following locations, as special sites for additional height identified through the Historic Area Height Review, consider additional height up to approximately 150 feet, subject to site context, urban design performance and other performance factors including View Corridors Policy, shadowing considerations, compatibility with adjacent heritage building context and review of public benefits:

99 West Pender Street

• Encourage provision of social housing and rehabilitation of the adjacent heritage SRO hotel.

425 Carrall Street

- Encourage rehabilitation of the BC Electric building and dedication of public open space on the adjacent CPR right of way.
- Consider view impacts of any proposed development from culturally important sites, such as the Dr. Sun Yat-Sen Classical Chinese Garden and Scholar's Study (see 7.12.2.2 for specific requirements).

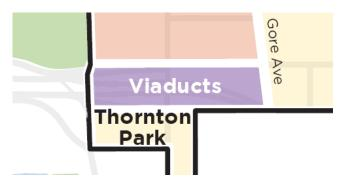
6.12 Georgia and Dunsmuir Viaducts (Hogan's Alley)

The City reviewed the Georgia and Dunsmuir viaducts land as part of a larger strategic planning review of the area called the Eastern Core, which includes portions of North East False Creek and the False Creek Flats. The viaducts, which are two elevated roadways connecting the Eastern Core area to downtown Vancouver, are the remnants of a 1960s freeway system that was abandoned after significant public opposition, much of it from the Strathcona and Chinatown communities. Through their construction, the viaducts had significant impact on the DTES including the loss of the physical and social heart of Vancouver's Black community, known as "Hogan's Alley". Through their continued existence, they also cut off many neighbourhoods from the False Creek waterfront and each other, including Chinatown, Strathcona, and Thornton Park.

A proposal to replace the Georgia and Dunsmuir viaducts with an at-grade road network has been put forward to dramatically improve the area. The key benefits associated with the removal of the viaducts include:

- Create more park and open space
- Repair the gap on Main Street
- Create opportunities for affordable housing on the City-owned blocks
- Reconnect communities to False Creek and to each other
- Re-instate Georgia Street's ceremonial role
- Improve the transportation network

In June 2013, Council directed staff to move forward with the final phase of planning work, which is expected to take up to two years. Through this work, staff will develop a new plan for the area that takes full advantage of the opportunities presented by viaduct removal, meets both City and landowner objectives, and allows the project to proceed.



Map 6.10 Georgia and Dunsmuir Viaducts (Hogan's Alley)



Georgia and Dunsmuir Viaducts

Policies

Pending a Council decision to replace the viaducts:

- 6.12.1 Support development of a mixed-use neighbourhood in the lands made available by the replacement of the Georgia and Dunsmuir viaducts with a range of housing types, parks, and public amenities.
 - Recognize and honour the former Black community of Hogan's Alley that existed prior to the viaducts construction.
 - Create public amenity space in the area of the viaducts.
 - Enhance east-west and north-south pedestrian/bicycle connectivity and improve comfort and safety.
 - Create a special place with enhanced programming where Carrall Street Greenway meets the waterfront.

6.12.2 Maximize opportunities to deliver on-site social and affordable housing for families and singles.

6.13 Eastern Core and Green Enterprise Zone

The City is currently undertaking a planning process for the area called the Eastern Core, generally bounded by Main Street, Prior/Venables Street, Clark Drive, and Great Northern Way. Planning work in this area will involve exploring opportunities for jobs and economic development, as well as improving transportation networks and pedestrian/bicycle connections between the Eastern Core and DTES neighbourhoods.

In addition, this work will seek to implement some of the Green Economy goals of the City's Greenest City 2020 Action Plan. The Greenest City Action Plan sets out a path for Vancouver to become the greenest city in the world. One of the programs identified to support the "Green Economy" goal includes the establishment of a Green Enterprise Zone (GEZ). Work in both the DTES and Eastern Core relate to the GEZ program, with several initiatives already underway. These include developing a green business operations hub and a recycling hub and involve the participation of several DTES organizations. The green business hub will help businesses green their operations and improve their carbon footprint by addressing water conservation, energy conservation, greenhouse gas reduction, and local purchasing initiatives. The recycling hub will enable the co-location of a DTES social-enterprise with a private firm to employ people with barriers to traditional employment in the collection and processing of recyclable drink containers and other materials. The work in the Eastern Core and GEZ will bring other opportunities that may benefit DTES businesses and residents, and the City will seek to integrate work programs going forward and establish a strong foundation for collaboration (see Chapter 10.0 – Local Economy for more information).

Policies

- 6.13.1 Continue to work with VEC in support of business and community-based initiatives to develop green enterprises and broaden green business practices in support of the Greenest City 2020 Action Plan.
- 6.13.2 Improve pedestrian and bicycle connectivity to other neighbourhoods as opportunities arise.

6.14 Aboriginal Place-making

The DTES is a neighbourhood with significant meaning to Aboriginal people. Not only does it have the highest population of Aboriginal people in the city (ten percent, compared to a city-wide average of two percent), but it is part of the traditional territory of the Coast Salish people. Prior to the European settlement of the area, the Squamish, Tsleil-Waututh, and Musqueam First Nations had a traditional summer food gathering and preserving camp near where Maple Tree Square in Gastown is located today, which was referred to as Luk'luk'i, meaning "beautiful grove" and the Strathcona area, called Kumkumalay, was a traditional camping spot.

Aboriginal place-making workshop

For many years, there have been initiatives and programs to honour, support and celebrate the Aboriginal community in the DTES. Through the preparation of the LAP, there was active participation by the Aboriginal community and it was clearly expressed that there is need for improved efforts to include and plan for Aboriginal people in the neighbourhood.

Part of the discussion included interest in the establishment of an Aboriginal Village or other focal point for the Salish Sea civilization in the vicinity of the DTES. Ideas around this concept included the need for a facility, which Aboriginal residents could use for traditional healing practices, ceremonies, and other activities.

In addition to the work with the Aboriginal community through the plan process, City Council proclaimed June 2013 to June 2014 a Year of Reconciliation. This is a time to build a shared understanding of the past, and create a meaningful legacy of a new way forward into the future. Part of this legacy going forward in the DTES will be to support the Aboriginal community in finding ways for Aboriginal place-making in the community, be it through innovative intergenerational Aboriginal housing projects, programming, public art, or the establishment of a new community facility which could include a healing and wellness centre.

Policies

6.14.1 Foster strong relationships between the City and Aboriginal organizations and residents in the DTES towards ongoing collaboration and engagement in addressing neighbourhood issues and areas of common concern.

- 6.14.2 Support the Aboriginal community in their pursuit of the establishment of an area or site of meaningful community activity and amenity.
- 6.14.3 Explore partnerships and opportunities to develop intergenerational Aboriginal housing projects and a healing and wellness centre in the Downtown Eastside.

ILLUSTRATION TO BE INSERTED

Figure 6.4 Artist impression of an Aboriginal focal point (Salish Sea concept)

7.0 Built Form

Introduction

The DTES will continue to change and develop over the next 30 years in order to meet the needs and aspirations of the community, including residents, businesses, community groups, property owners, investors and visitors. This chapter serves as a guide for future development, and provides built form policies and strategies for each sub-area including heights and densities. It should be read in conjunction with Chapter 6 – Places, which provides the overall direction and policies for each sub-area related to land use and place-making opportunities.

The plan will recognize the distinct character and role of each neighbourhood and provide a range of opportunities to meet the diverse needs of each neighbourhood. The majority of the DTES is proposed to remain under existing land use and development by-laws and policies, while new strategic directions are established for certain sub-areas to meet specific objectives, primarily related to meeting the housing objectives described in Chapter 9.0 – Housing. For those areas where new strategic directions are established, an urban design intent statement is provided to describe the future built form vision for the area.

City-wide Context and Policies

Many of the City's overall goals relating to affordable housing, sustainability, and economic growth are implemented through development by-laws and policies, which can have a significant impact on communities. In the DTES, the impact of growth and development is felt most by the many vulnerable people who live there. Achieving the City's goals in the DTES requires a thoughtful and balanced approach which means regulating, supporting, and encouraging development that benefits the existing community (including low-income residents), while allowing the area to evolve over time. This enables reaching the goal of "revitalization without displacement". Further details on the proposed approach to managing development so that it benefits everyone in the community are discussed in Chapter 18.0 – Implementation.

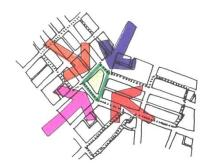
Various zoning by-laws, policies and technical studies influence development and built form in the DTES. Key policies and Council directions which apply to sub-area neighbourhoods in the DTES are identified throughout this chapter.Local Area Directions

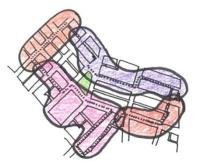
7.1 Victory Square



Map 7.1 Victory Square

- Ensure that all are welcomed through programming of urban spaces: Identify important places and spaces, and involve the local community in programming, towards supporting DTES identity.
- Ensure thoughtful transition in form and scale: Recognize and strengthen the contextual role of specific blocks that transition from higher densities and built form to Victory Square and the DTES.
- Reinforce prevailing context through contemporary architecture: Recognize and strengthen historic form and scale, with an emphasis on appropriate frontage and modulating heights, in contemporary design reflective of older buildings.
- Ensure that strategic sites contribute to the community: Identify larger sites that may have a special contributory role in their redevelopment through amenities, land use, economic opportunities and/or design.









7.1.1 Building Heights:

- Maintain Historic Area Height Review conclusions that maximum height in the Victory Square area should be in the range of approximately 100 feet.
- Through development permit, support higher retail ceiling heights that are more compatible with the heritage character of the area, allow height up to a maximum of 75 feet (increased from 70 feet).
- Through development permit, allow additional height up to 105 feet for a minimum of 2/3 social housing or 100 percent secured market rental housing.
- Through rezoning, allow up to 105 feet for market projects for public benefits including social housing, secured market rental housing, and/or heritage building rehabilitation.
- Consider additional height at 99 West Pender Street and 425 Carrall Street through rezoning. See section 7.12 Higher Buildings Sites for additional details.

7.1.2 Density:

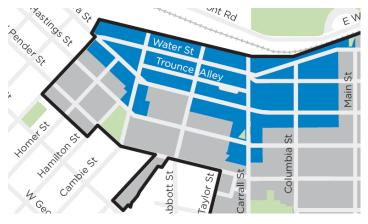
- Maintain current maximum density of 5.0 FSR, with a maximum of 3.0 FSR for residential floor area.
- Through development permit, allow additional bonus density up to 6.0 FSR total based on site context and urban design performance, for 2/3 social housing or 100 percent secured market rental.
- Through rezoning, consider additional density for public benefits including social housing, secured market rental housing, and/or heritage building rehabilitation.
- Subject to retail continuity requirements, support relaxation of the maximum residential density of 3 FSR for projects that include a minimum of 2/3 social housing or 100 percent secured market rental, or through rezoning for public benefits.

7.1.3 Urban Design:

Applicable policies and directions include, but are not limited, to the following:

- Historic Area Height Review (2010)
- Victory Square Policy Plan (2005)
- Victory Square Design Guidelines (2005)

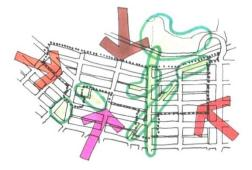
7.2 Gastown



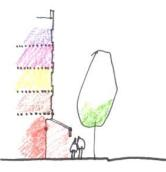
Map 7.2 Gastown

Key Place-making and Built Form Strategies

- Ensure that all are welcomed in the programming of urban spaces: Identity important places and spaces and involve the local community in programming towards supporting DTES identity.
- Reinforce prevailing context through contemporary architecture: Recognize and strengthen historic form and scale, with an emphasis on appropriate frontage and modulating heights, in contemporary design reflective of older buildings.
- Generate a balance of uses and activities for a complete community: Introduce a greater variety of mixed-use opportunities towards increased visual interest and employment opportunities while reinforcing Gastown's distinctive historic identity.
- Reinforce and enhance the historic public realm: Recognize the prevailing, and historically distinctive, public realm asset and strengthen through thoughtful improvements, programming and celebration.









Built Form Policies

- 7.2.1 Building Heights:
 - Maintain Historic Area Height Review conclusions that maximum height in the Gastown area should be 75 feet.

7.2.2 Density:

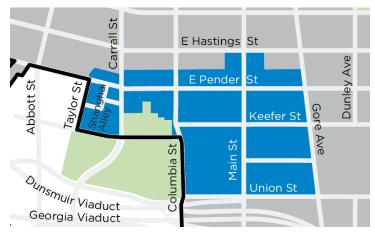
• Maximum density determined through review of site specific context, heritage considerations, and urban design performance.

7.2.3 Urban Design:

Applicable policies and directions include, but are not limited, to the following:

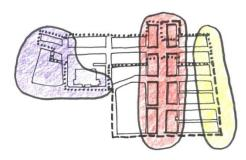
- Historic Area Height Review Final Recommendations (2010)
- Gastown HA-2 Design Guidelines (2002)

7.3 Chinatown



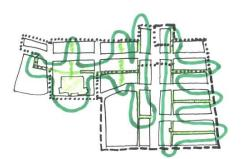
Map 7.3 Chinatown

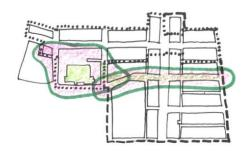
- Ensure thoughtful transition in form and scale: Recognize and strengthen the contextual role of specific blocks that transition to higher densities and built form (HA-1), and lower densities and built form (HA-1A).
- Reinforce prevailing context through contemporary architecture: Recognize and strengthen historic form and scale, with an emphasis on appropriate frontage and modulating heights, in contemporary design reflective of historic buildings.





- Reinforce and enhance historic lanes and passages: Recognize the potential for an interconnected system of laneways and privately owned passages towards a unique, interpretive public realm asset.
- Reinforce local identity through programming and celebration: Identify important spaces and places, and involve the local community in programming, towards strengthening the distinctive cultural identity.



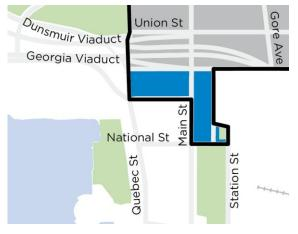


- 7.3.1 Building Heights:
 - Maintain Historic Area Height Review conclusions that maximum height in the Chinatown area should be:
 - HA-1: 50 75 feet
 - HA-1A: 90 feet, with rezoning policy for 120 150 feet, subject to site context, urban design performance, and review of public benefits
 - Consider additional height at 425 Carrall Street through rezoning. See section 7.12 Higher Buildings Sites.
- 7.3.2 Density:
 - Maximum density determined through review of site specific context, heritage considerations, and urban design performance.
- 7.3.3 Urban Design:

Applicable policies and directions include, but are not limited, to the following:

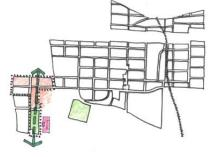
- Historic Area Height Review Final Recommendations (2010)
- Chinatown HA-1 Design Guidelines (2011)
- Chinatown HA-1A Design Guidelines (2011)
- Rezoning Policy for Higher Buildings in Chinatown South (HA-1A) (2011)

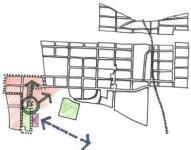
7.4 Thornton Park

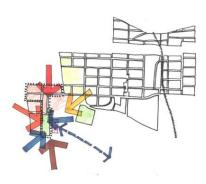


Map 7.4 Thornton Park

- Recognize and strengthen connections with Station Street: Recognize the opportunity for better pedestrian and bike connectivity along Station Street should the viaducts be removed.
- Preserve and enhance the related park annex: Retain the distinctive small scale, and passive nature, of the annex and ensure it is well considered when adjacent site(s) redevelop.
- Ensure that all are welcomed in the programming and use of the park: Recognize the importance of the park as an "urban room" that serves the DTES community, and introduce opportunities for contribution and self-expression towards celebrating local identity.







7.4.1 Building Heights:

- 75 275 feet
- 7.4.2 Density:
 - 5.0 FSR
 - Consider additional density through rezoning to create new social housing.

7.4.3 Urban Design:

Applicable policies and directions include, but are not limited, to the following:

- Historic Area Height Review Final Recommendations (2010)
- East False Creek FC-1 Guidelines (1986)

Downtown Eastside Oppenheimer District

7.5 DEOD Sub-area 1



Map 7.5 Downtown Eastside Oppenheimer District – Sub-area 1



Potential built form example – 66 W Cordova St



Potential built form example – 41 E Hastings St



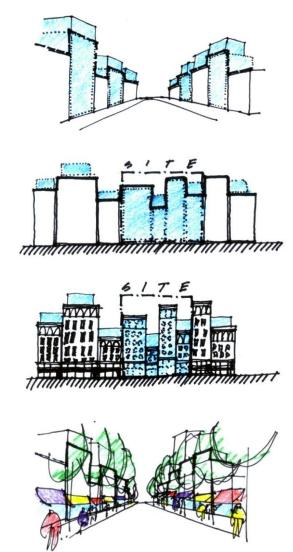
Potential built form example – 33 W Pender St

Urban Design Intent

New development should reinforce the prevailing historic scale and character of established streetwall oriented buildings while contributing new, more vibrant, ground oriented services for the local community. New development should respect and reflect, the established built form characteristics of smaller frontages, varying heights, façade composition, materiality, and detailing through contemporary architecture.

Continuous weather protection, engaging and transparent storefront design, signage and lighting will contribute to a safe and shared street environment. Greater emphasis on lane oriented vitality including secondary access, ambient lighting and improved safety for all is required, while still maintaining the important utility functions of the lane. Improved public realm quality that reflects the community's identity and history is anticipated during the implementation phase.

- Reinforce streetwall Respect and strengthen prevailing streetwall oriented buildings towards framing the urban realm.
- Manage scale Respect and reflect existing lot frontage and building heights through development of prevailing lot pattern, related height modulation and upper level setbacks.
- Buildings that fit Respect contextual character, including historic proportions and façade composition through contemporary interpretation; and introduce upper level setback
- Celebrate street life Introduce "vibrancy" through active ground oriented tenancies that serve the local community; and initiate community strengthening activities, events and celebration in the urban realm.



7.5.1 Building Heights:

- 98 feet, with consideration of additional height to 120 feet on corner sites through review of site specific context, heritage considerations, and urban design performance.
- In order to achieve optimal transitional scale between sub-areas, the following height ranges are recommended for consideration:
 - Carrall Street to Jackson Avenue
 - Jackson Avenue to Heatley Avenue
- 75 with up to 120 feet on corner sites.
- nue 45 75 feet.

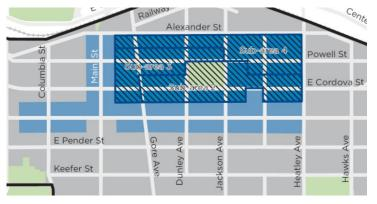
- 7.5.2 Density:
 - 1.0 FSR, with bonus density up to 5.0 FSR total for projects with 60 percent social housing units and 40 percent secured market rental housing units, with potential for additional bonus density up to 7.0 FSR on corner sites. Projects will be considered on a case-by-case basis with consideration of site context, urban design performance, and detailed proposal review.
 - Rezoning for density above 7.0 FSR considered where zoning bonus density requirements are met or exceeded. Projects will be considered on a case-by-case basis with consideration of site context, urban design performance, and detailed proposal review.
 - Support the expansion of local business by offering a moderate amount of bonus density (up to 0.5 FSR over the base density of 1.0 FSR for a total of 1.5 FSR) to existing commercial and industrial uses for the expansion of floor space, without requiring the delivery of social housing.

7.5.3 Urban Design:

Applicable policies and directions include, but are not limited, to the following:

- Historic Area Height Review Final Recommendations (2010)
- Downtown Eastside Oppenheimer District Design Guidelines (1982)

7.6 DEOD Sub-areas 2, 3, and 4





Map 7.6 Downtown Eastside Oppenheimer District- Sub-area 2, 3, & 4

Potential built form example – 47 W Hastings St



Potential built form example – 3351 W 4th Ave




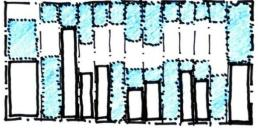
Potential built form example – New York City, Tribeca neighbourhood

Urban Design Intent

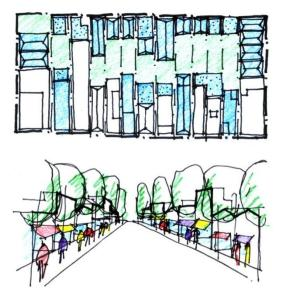
Recognize each sub-area's diversity and unique features in terms of buildings, activities, and people. Respect and reflect the prevailing lot pattern. Recognize and strengthen the character of each street through carefully considered new development at a modest scale. Improve lane vitality and safety with new development that positively engages through active use, durable construction, colour and ambient lighting. Recognize each site's distinct contribution towards streetscape vitality and the creation of special places for safe social exchange. Frame Oppenheimer Park with properly scaled buildings and with engaging ground floor uses. Ensure that places for local celebration and programming are preserved and enhanced. Generally improve public realm quality, including pedestrian lighting.

- **Reinforce urban fabric** Introduce "vibrancy" through active ground oriented tenancies that serve the local community; and initiate community strengthening activities, events and celebration in the urban realm.
- Smaller increments Recognize and introduce smaller incremental development to fill out the block while introducing active ground oriented tenancy and semi-private opportunities for shared open space.





• Celebrate street life - Introduce "vibrancy" through active ground oriented tenancies that serve the local community; and initiate community strengthening activities, events and celebration in the urban realm.



Built Form Policies

- 7.6.1 Building Heights:
 - Allow development height up to 50 feet, with consideration of an additional 25 feet (to a maximum of 75 feet) through development permit, for projects where all the residential units are social housing, or proposing rehabilitation of significant heritage assets.
 - Additional height up to approximately 100 feet considered through rezoning on a case-bycase basis to support projects where all of the residential units are social housing, depending on the site size, location, neighbourhood, and urban design considerations.

7.6.2 Density:

- 1.0 FSR, with bonus density up to 2.5 FSR total (based on site context and urban design performance) for projects with 60 percent social housing units and 40 percent secured market rental housing units.
- Additional density up to 4.5 FSR through development permit, or approximately 5.0 FSR through rezoning, considered on a case-by-case basis to support projects where all of the residential units are social housing, depending on the site size, location, neighbourhood, and urban design considerations.
- Support the expansion of local business by offering a moderate amount of bonus density (up to 0.5 FSR over the base density of 1.0 FSR for a total of 1.5 FSR) to existing commercial and industrial uses for the expansion of floor space, without requiring the delivery of social housing.

7.6.3 Urban Design:

Applicable policies and directions include, but are not limited, to the following:

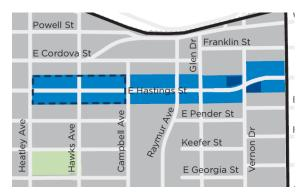
- Historic Area Height Review Final Recommendations (2010)
- Downtown Eastside Oppenheimer District Design Guidelines (1982)
- Japantown/Powell Street Historic and Cultural Review (2009)

7.6.4 Urban Design Provisions for Rezonings:

Rezonings will only be considered in the DEOD Sub Areas 2, 3, and 4 to support projects proposing 100 percent social housing or heritage building conservation. The following urban design provisions shall apply to proposals to rezone for additional height and density, pending development of detailed urban design guidelines:

- Reinforce and strengthen the area's fine-grain and mid-rise scale, as well as coherent blocks of permanent heritage buildings.
- Respond sympathetically, and respectfully, to the surrounding heritage and cultural context through thoughtful, contemporary architectural expression, façade articulation, materiality, detailing, colour, storefront design and weather protection systems while recognizing the distinct smaller scale historic context of frontages and buildings.
- Reflect the historic streetwall character of the area, including the sawtooth streetscape profile and narrow building frontages.
- Upper level massing setbacks with a higher percentage of glazing to mitigate apparent scale, in addition to those described in the applicable guidelines, may be required for building heights above the outright height maximum.
- Ensure pedestrian interest, street vibrancy and human comfort through active, engaging well designed ground-oriented tenancies and related storefront/display systems.
- Provide appropriate public amenities, including interpretive public realm elements and related landscaping as identified with staff.
- Ensure that weather protection systems are fully functional, and properly scaled (approximately 10' clear to underside), for maximum human comfort.
- Minimize shadow impacts on public open spaces, and contribute to the visual, social, cultural, and pedestrian experience of important public spaces and monuments.
- 'Humanize' the lane environment at grade through active uses/services, greater transparency towards "eyes on the lane" and ambient light while minimizing glare for adjacent residential occupancy.

7.7 Hastings East (Heatley Avenue to Clark Drive)







Potential built form example – New York City, Tribeca neighbourhood



Potential built form example – San Fransisco, South of Market neighbourhood



Potential built form example – Columbus, Ohio State University

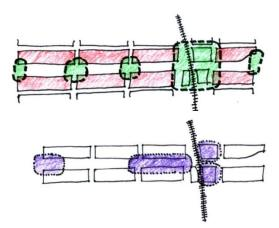
Urban Design Intent

Hastings East is an important transportation corridor and contributes to the larger idea of Hastings as a shared crosstown street. While largely underdeveloped, with the potential to contribute significant housing capacity of mixed tenure, Hastings East should reinforce built form scale and character evident in the older part of the city.

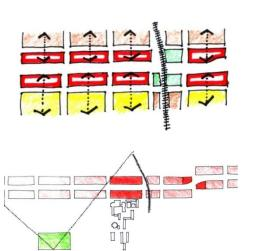
Hastings East should deliver an accessible, locally serving shopping street reflective of community identity, needs while providing special 'places to go'. Sites should develop with varying frontages, with an emphasis on smaller sites in achieving greater density through vertical, compact form, towards establishing an identifiable new character that reinforces Hastings East as a locally serving shopping area. Higher buildings should be located at block ends, and lower buildings should be located in between, to optimize views to the north from established neighbourhoods to the south.

A variety of smaller frontage, ground oriented tenancies should contribute to a more vibrant pedestrian experience. Public realm and civic amenity investment, including pedestrian and bicycle movement systems, will contribute to a new community focus and identity.

- Create new places Introduce a locally serving shopping street, and related public realm improvements and open space, through new development opportunities.
- Accelerate vibrancy Focus new investment in local services, gathering places and related public amenity as new development occurs.



- Emphasize distinctive identity Observe, recognize and respect the unique urban realm adjacencies towards a shared, distinct shopping street identity.
- Preserve public views from MacLean Park –The height and form of new development on East Hastings between Heatley Avenue and Campbell Avenue shall respect public views of the north shore mountains ridgeline.



7.7.1 Building Heights:

- Consider development within a height range of 45 150 feet, depending on site size, location, neighbourhood and urban design considerations.
- Recommended height ranges are as follows, with specific heights for each block identified in the Rezoning Policy for the DTES.

45 – 120 feet

- Heatley Avenue to Campbell Avenue
- 45 75 feet to take into account protection of north views from the Maclean Park area.
- Campbell Avenue to Clark Drive
- Two flat-iron sites at Hastings Street and Vernon Drive 45 150 feet

7.7.2 Density:

- Consider densities in the range of 2.5 7.0 FSR, depending on site size, location, neighbourhood, and urban design considerations and provision of 20-30 percent social housing through rezoning.
- Recommended density ranges are as follows, with specific densities for each block identified in the DTES Rezoning Policy (forthcoming):
 - Heatley Avenue to Campbell Avenue 2.5 4.5 FSR
 - Campbell Avenue to Clark Drive
 2.5 6.0 FSR
 - Two flat-iron sites at Hastings Street and Vernon Drive 2.5 7.0 FSR
- 7.7.3 Urban Design Provisions for Rezonings
 - a) Frontage and Assembly
 - See Hastings Street Urban Design Framework (Chapter 6.0 Places, Section 6.6.2)
 - Respect historic frontage pattern with emphasis on re-establishing more locally scaled buildings that reinforce the area's context and character.
 - Maximum development site frontage shall be:
 - Heatley Avenue to Campbell Avenue 150 feet
 - Campbell Avenue to Clark Drive 200 feet

- b) Form and Massing
 - Express larger site developments as a series of more individual buildings reflective of locally appropriate street wall scale and character.
 - New buildings should be contextually derived and reflect a simple rectilinear form, while expressive of tripartite expression as contemporary architecture.
 - New buildings should introduce setbacks of upper levels with a higher percentage of glazing in fenestration patterns to lighten upper massing and introduce random streetwall heights that achieve transitional scale between buildings within the block.
 - Ensure proper grade tenancy interior volume for varying active commercial uses, including restaurants, through a floor to floor height of approximately 18 feet.

õ Ave Ave kson Ave S é Ave ¥ Dunley Av 5 Iladdu Princess Heatley wks E Hastings St Jac Car E Pender St Keefer St Ave E Georgia St Raymur Union St Prior St St George Atlantic St

7.8 Strathcona

Map 7.8 Strathcona

- **Reinforce and strengthen prevailing urban fabric:** Recognize and strengthen the prevailing pattern of small lots, and distinctive character and corner oriented buildings that accommodate a variety of uses and activities towards Strathcona's distinctive identity and urban realm.
- **Recognize design opportunities for community serving mixed-use:** Consider locally serving, small scale mixed-use opportunities that reinforce Strathcona's distinctive identity while contributing to pedestrian interest and vibrancy.
- Seek opportunities to demonstrate creative skillsets in the public realm: Support special contributions by the community that reinforce the unique public realm quality of Strathcona.
- **Recognize design opportunities for thoughtful contemporary architecture:** Introduce small scale, contextually appropriate, well designed contemporary buildings that contribute to community identity.

- 7.8.1 Building Heights for RT-3 sites:
 - 35 feet
 - Consider additional height through rezoning only to increase social housing on existing social housing sites, or for 100 percent secured market rental housing on sites fronting on Gore Avenue.
- 7.8.2 Density for RT-3 sites:
 - 0.75 FSR, which could be relaxed to 0.95 FSR
 - Consider additional density through rezoning only for residential development where the sites is an existing social housing site and the amount of social housing is being increased, or where the site is fronting on Gore Avenue and all of the residential use is for social housing, or secured market rental housing.
- 7.8.3 Urban Design:

Applicable policies and directions include, but are not limited, to the following:

- Strathcona Plan (1992)
- Strathcona Policies (1992)
- Strathcona/Kiwassa RT-3 Design Guidelines (1992)

7.9 Kiwassa West





Map 7.9 Kiwassa West

Potential built form example – 3351 West 4 Ave



Potential built form example – 560 Hawks Ave

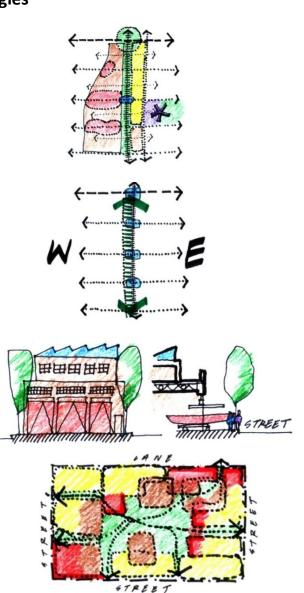


Potential built form example - 1332 Odlum Dr

Urban Design Intent

Recognize the special place-making role this unique area and surrounding precinct can contribute to the DTES. Kiwassa West (west of the rail corridor), has the potential to become a unique "stop along the way" towards connecting the DTES to the False Creek Flats. Introduce greater walking and cycling connections, while recognizing the rail corridor as a character defining feature that connects the False Creek Flats to the Burrard Inlet. Establish a special identity based on local interests, skills and activities. Provide residential opportunities for families and consider diverse active ground-floor uses, such as small cafes, workshops, and other creative activities to provide amenity and attract civic interest. Integrate new housing opportunities in building form and character that reinforces the precinct's identity as a creative, vibrant place of social exchange and discovery. Building form and character should be simple, durable and reflective of the precinct's industrial history. All building frontages should be interesting to look at, with mixed-use buildings having pedestrian interest at grade.

- Urban distinctiveness Recognize and strengthen the unique context and buildings towards mixing compatible uses that achieve shared synergy.
- Enhance movement Pursue opportunities with prevailing ownership towards greater connectivity and shared public amenity between West and East Kiwassa and the Eastern Transitional Area.
- A place of making Reveal and showcase creative, and related production, activities through engaging building frontages and adjacent shared public realm.
- Gritty and messy Reveal and celebrate the 'un-kept, chaotic and unpredictable' towards urban discovery and local identity.



- 7.9.1 Building Heights for I-2 sites:
 - 50 70 feet, according to site size, location, neighbourhood and urban design considerations.
- 7.9.2 Density for I-2 sites:
 - 2.5 3.0 FSR, for mixed-use development of existing industrially zoned lands through rezoning, with 20 percent social housing (primarily for families) and the 80 percent balance as market rental or ownership housing.
- 7.9.3 Urban Design Provisions for Rezonings:
 - See Kiwassa Urban Design Framework (Chapter 6.0 Places, Section 6.7.5)
 - Ensure ground oriented "vibrancy" through visually interesting ground oriented uses and activities including opportunities to showcase production processes.
 - Introduce opportunities at grade to showcase production activity in the public realm through the provision of building envelope systems that "open up" to pedestrian experience during daytime hours of operation and showcase properly illuminated interior spaces at night.
 - Provide appropriate frontyard setbacks that introduce public realm "vibrancy" while accommodating production activity that extends from the building into the public realm.
 - Introduce "eyes on the lanes" through greater building frontage transparency, ambient light from active spaces within while managing glare for nearby residential uses, and public realm quality through hard and softscape intervention. Consider opportunities for the display and/or interpretation of previous or current uses and activities towards creative opportunities for public realm expression.

7.10 Kiwassa East





Potential built form example – 2036 W 10 Ave

Map 7.10 Kiwassa West



Potential built form example – 696 W 16 Ave



Potential built form example – 71 E Pender St

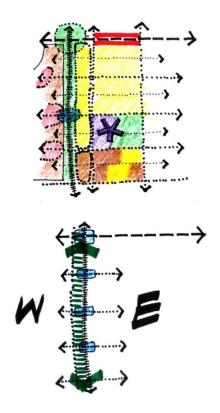
Urban Design Intent

New development should and reflect the established lower scaled, older heritage buildings and prevailing smaller lot frontages as an important characteristic of this existing neighbourhood. New development must strengthen the residential character of the area, while contributing to the community's identity as an interesting and vibrant place of varied activities. New development forms, including more rectilinear buildings on corners for local services such as corner markets, as well as artist production spaces, are encouraged. Re-captured spaces in between buildings and lanes can contribute to public life. Recognition of an eclectic public realm will remain important towards ensuring the long-term integrity for this important precinct.

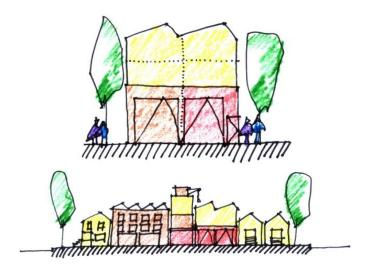
Key Place-making and Built Form Strategies

• Urban distinctiveness - Recognize and strengthen the shared context between housing, industry, and institutional amenity.

• Enhance movement – Pursue opportunities with prevailing ownership towards greater connectivity and shared public amenity between the East and West Kiwssa.

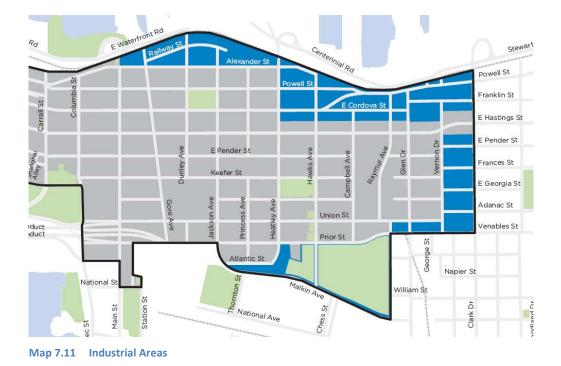


- A place of making Reveal and showcase creative and production activities while recognizing unique opportunities for integrated residential use.
- **Blended character** Recognize, reveal and strengthen the neighbourhood's unique architectural identity through a variety of building forms and expressions.



Built Form Policies

- 7.10.1 Building Heights for RT-3 sites:
 - 35 feet
- 7.10.2 Building Heights for I-2 sites:
 - 30 50 feet, according to site size, location, neighbourhood and urban design considerations.
- 7.10.3 Density for RT-3 sites: 0.75 FSR, which could be relaxed to 0.95 FSR
- 7.10.4 Density for I-2 sites:
 - 1.5 2.5 FSR, for mixed-use development of existing Industrial zoned lands through rezoning, with 20 percent social housing (primarily for families) and the 80 percent balance as market rental or ownership housing.
 - Consider other infill opportunities for family housing through rezoning, to encourage residential intensification in order to support the existing elementary school.
- 7.10.5 Urban Design Provisions for mixed-use development on I-2 sites through rezoning:
 - See Kiwassa Urban Design Framework (Chapter 6.0 Section 6.7.5)
 - Ensure ground oriented "vibrancy" through visually interesting ground oriented uses and activities including opportunities to showcase production processes.
 - Introduce opportunities at grade to showcase production activity in the public realm through the provision of building envelope systems that "open up" to pedestrian experience during daytime hours of operation and showcase properly illuminated interior spaces at night.
 - Provide appropriate frontyard setbacks that introduce public realm "vibrancy" while accommodating production activity that extends from the building into the public realm.
 - Introduce "eyes on the lanes" through greater building frontage transparency, ambient light from active spaces within while managing glare for nearby residential uses, and public realm quality through hard and softscape intervention. Consider opportunities for the display and/or interpretation of previous or current uses and activities towards creative opportunities for public realm expression.



7.11 Industrial Areas

Key Place-making and Built Form Strategies

- **Retain the integrity of industrial lands as places of making:** Recognize, and preserve, the industrial community's strategic role towards locally serving employment, and production capacity, in support of a self- reliant, compact city and region.
- Introduce vibrancy into prevailing industrial areas: Engage proactively with building owners and tenants to develop engaging shopfront assemblies, and shared public/private realm strategies, that announce the industrial community's identity through pedestrian focused visual interest.
- Strengthen and interpret industrial character through contemporary architecture: Promote contemporary architecture, with an emphasis on transparent, energy efficient building envelopes, for new buildings and additions.
- Seek connective opportunities to link localized systems towards Greenest City Goals: Investigate the potential for interconnected systems between sites and owners towards shared food production, storm water management, energy and refuse/recycling systems.

Built Form Policies

- 7.11.1 Building Heights:
 - 60 feet, up to a maximum of 100 feet.
- 7.11.2 Density:
 - 3.0 to 5.0 FSR

7.12 Higher Building Sites (99 West Pender and 425 Carrall Streets)





Built Form Policies

Building Heights:

- Height of approximately 150 feet will be considered, subject to consideration of the urban design provisions outlined in this policy (including view cones, shadow, and context analysis).
- Setbacks will be required and determined through context analysis, in order to ensure effective and appropriate transition in form, massing, scale, character, impacts on public realm, and livability of existing housing.
- 7.12.1 Density:
 - Maximum density shall be determined through review of site specific context, heritage considerations, and urban design performance
- 7.12.2 General Urban Design Provisions:

Fit within the existing neighbourhood character of the Historic Area:

- Reinforce and strengthen the area's fine-grain and mid-rise scale, as well as coherent blocks of permanent heritage buildings.
- Reflect the historic streetwall character of the area, including the sawtooth streetscape profile and narrow building frontages. Upper level massing setbacks, in addition to those described in the applicable guidelines, will be required for building heights above the outright height maximum.
- Respond sympathetically and respectfully to the surrounding heritage and cultural context through thoughtful, contemporary architectural expression, façade articulation, materiality, detailing, colour, storefront design and weather protection systems.

Serve as a 'high point' in the overall fabric of the area without overwhelming the historic context and development scale:

- Respect the prominence of existing higher heritage buildings (Sun Tower, Dominion Building), while also reflecting a high level of architectural excellence worthy of its higher scale.
- Adhere to the Council approved height provisions contained in this policy and the View Protection Guidelines.

Contribute positively to the public realm:

- Minimize shadow impacts on public open spaces, and contribute to the visual, social, cultural, and pedestrian experience of important public spaces and monuments.
- Ensure pedestrian interest and street vibrancy through active, engaging ground-oriented tenancy and by providing appropriate public amenities and landscaping wherever possible.
- 'Humanize' the lane environment at grade through active uses and services.

Demonstrate exceptional architectural excellence and urban design that is also respectful of the Historic Area's character and scale:

• Demonstrate thoughtful, respectful architectural expression and building program, which may be contemporary in nature, which responds to the neighbourhood context.

7.12.2.1 99 West Pender Street

- a) Specific Urban Design Provisions
 - Respect proximity and prominence of the Sun Tower heritage building (100 West Pender Street) through building design, such that the scale, form, massing, and architectural detailing of the proposed higher building does not compromise the stature of the Sun Tower on the city skyline.
 - Respond to the intersection of Pender and Abbott Streets (convergence of the Historic Area and International Village), and to West Pender Street in general, through compatible streetscape design and active ground-oriented uses.
 - Ensure proper transitional scale to the adjacent heritage district.
 - Retain/integrate adjacent heritage resources where possible.
- b) Other Provisions
 - Any redevelopment proposal for this site shall include an appropriate response to the rezoning provisions outlined in Section 2.5 of the Victory Square Policy Plan, available online at: <u>http://vancouver.ca/commsvcs/guidelines/V002.pdf</u>

7.12.2.2 425 Carrall Street

- a) Specific Urban Design Provisions
 - Ensure no further shadowing of Pigeon Park and minimize shadowing impacts on the former CPR right-of-way.
 - Consider and respect the visual and spatial experience of culturally important sites and features along Pender Street and Carrall Street, such as the Millennium Gate, Chinese Cultural Centre and courtyard, and the Dr. Sun Yat-Sen Classical Chinese Garden, through thoughtful building design, streetwall expression and public realm treatment.

 Potential view and overlook impacts on the Dr. Sun Yat-Sen Classical Chinese Garden's Scholar's Study and courtyard shall be addressed through the form, massing, and siting of any proposed higher building elements.

b) Other Provisions

- This site falls mostly within the boundaries of two zoning districts (HA-2 and HA-1). This rezoning policy and the by-laws, policies and guidelines for each zoning district shall be considered in the development of any proposal. Early discussion with urban design, heritage and other staff on suitable form of development is recommended.
- Any redevelopment proposal for this site shall include rehabilitation of the former BC Electric heritage building ("A" listed on the Vancouver Heritage Register) and provide an interpretive response to appropriately acknowledge the significant heritage value of this site (i.e. through replication or referencing of the glazed structure previously situated at the rear of the existing heritage building, through rehabilitation of the historic areaway on Carrall Street etc.).
- Any redevelopment proposal for this site shall also secure public access to the former CPR right-of-way, and include an appropriate public realm landscape treatment to this open space that supports active uses and public programming.

			Existing		Proposed		
		Application Type:	Dev. Permit	Rezoning	Dev. Permit	Rezoning	
GASTOWN		Height	75'	rezoning not supported	no change	no change	
		Density	no max, urban design performance based	rezoning not supported	no change	no change	
VICTORY SQUARE		Height	70'/100'	100'	75'/105' to support higher retail ceiling heights	Up to 105'	
		Density	5 FSR	no max, urban design performance based	- max 5 FSR - bonus density for social housing or secured mkt rental up to max 6 FSR	no change	
CHINATOWN	HA-1	Height	50'-75'	n/a	no change	no change	
	(Pender Street)	Density	no max, urban design performance based	n/a	no change	no change	
	HA-1A (Chinatown South)	Height	90'	120-150'	no change	no change	
		Density	no max, urban design performance based	no max, urban design performance based	no change	no change	
DOWNTOWN EASTSIDE OPPENHEIMER DISTRICT (DEOD)	Sub-Area 1 (Hastings & Main)	Height	98'	120' to Gore Ave (HAHR)	98', with bonus up to 120' on corner sites to Heatley Ave	Rezoning for additional density considered for 100% social housing or where zoning bonus density requirements are met.	
		Density	over 1 FSR to provide 20% social housing to a mex of 5 FSR	no mex, urban design performance based	- over 1 FSR to provide 60% social housing and 40% secured mkt rental - max 5 FSR, with bonus to 7 FSR on corner sites - max 1.5 FSR for expansion of existing commercial/industrial uses, without social housing required.		
	Sub- Areas 2, 3, 4 (Oppenheimer Park & Japantown)	Height	50'	Rezoning supported for 100% social housing	 max height 50' additional 25' considered for 100% social housing or heritage projects 	Rezoning for additional height and density up to approximately 100° and 5.0 FSR considered on a case-by-case basis for 100% social housing.	
		Density	over 1 FSR to provide 20% social housing to a max of 2.5 FSR	Rezoning supported for 100% social housing	- over 1 FSR to provide 60% social housing and 40% secured mkt rental - max of 2.5 FSR, with bonus to max 4.5 FSR for 100% social housing or heritage projects - max 1.5 FSR for expansion of existing commercial/industrial uses, without social housing required.		
HIGHER BUILDING SITES (425 Carrall and 99 W. Pender)		Height	Varies	150' (HAHR)	no change	no change	
		Density	Varies	no max, urban design performance based	no change	no change	
STRATHCONA AND KIWASSA	RT-3	Height	35'	no rezoning policy	no change	Rezoning only considered to intensify socia housing on existing sites or for social or secured market rental housing fronting on Gore Ave.	
		Density	0.75/0.95 FSR	no rezoning policy	no change		
	KIWASSA – WEST (I-2) (east of Raymur Ave, west of rail corridor)	Height	100'	n/a	no change	Rezoning for mixed-use dev't including residential, with 20% social housing: 50-70'	
		Density	5 FSR industrial use only	n/a	no change	2.5 - 3.0 FSR	
	KIWASSA - EAST (I-2) (east of rail corridor)	Height	100'	n/a	no change	Rezoning for mixed-use dev't including residential, with 20% social housing: 30-50'	
		Density	5 FSR industrial use only	n/a	no change	1.5 - 2.5 FSR	
HASTINGS EAST M1 - Heatley to Clark)		Height	100'	n/a	no change	Rezoning for mixed-use dev't including residential, with 20-30% social housing: • Heatley to Cambell 45'75' • Campbell to Clark 45'-120' • Two flat-iron sites 45'-150'	
		Density	5 FSR industrial use only	n/a	no change	 Heatley to Cambell 2.5-4.5 FSR Campbell to Clark 2.5-6.0 FSR Two flat-iron sites 2.5-7.0 FSR 	
THORNTON PARK portion of FC-1 - North of National Ave)		Height	75'-275'	no max, urban design performance based	no change	Rezoning for additional density considered to create new social housing.	
		Density	5 FSR	no max, urban design performance based	no change		
NDUSTRIAL M-2, I-2)		Height	100'	n/a	no change	no change	
		Density	5 FSR industrial use only	n/a	no change	no change	

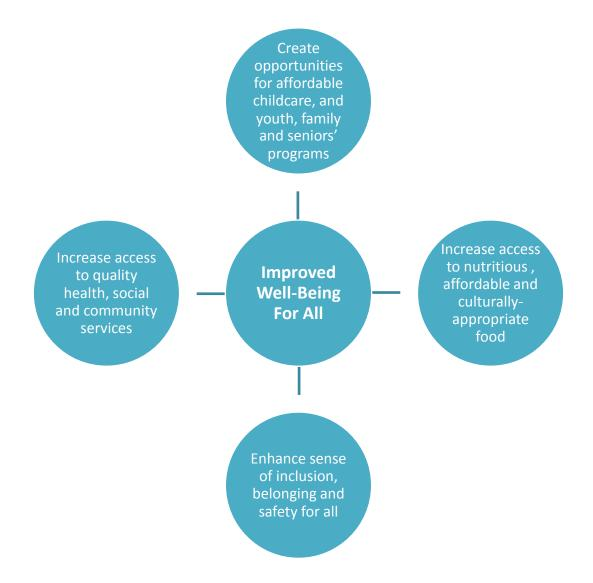
8.0 Community Well-being

Introduction

The City's goal of building a "Healthy City for All" means continually improving the conditions that enable all residents to enjoy the highest level of health and well-being possible. Achieving a healthy neighbourhood for all in the Downtown Eastside (DTES) means addressing significant health and social inequities by securing existing community assets and by leveraging new ones. A strong sense of belonging, inclusion, and dignity are fundamental to well-being. Ensuring that individuals have their basic needs (food, shelter and clothing) met is a critical principle guiding the plan.

Although the elements of well-being are many, the plan focuses on four directions:

- 1. Support for children, youth, families and seniors
- 2. Access to affordable, nutritious food
- 3. Access to high quality and inclusive health, social and community services
- 4. Promoting inclusion, belonging and safety



City-wide Context and Policies

Funding health and social services is the primary responsibility of the provincial and federal governments. The City has a role to play in leveraging its municipal tools and developing key partnerships with senior government, boards and agencies to support a range of programs and services.



Figure 8.1 Range of social development tools

Concurrently with the plan, a SIA of the neighbourhood (see Chapter 1.0 - Introduction) was also completed. Low-income residents identified important assets and gaps related to the key themes in the plan along with their hopes and fears about development and neighbourhood change. Much of the data gathered through this process and through plan consultations shaped the actions moving forward.

Health and Well-being

The City's *Healthy City Strategy* (to be finalized in 2014) will be Vancouver's social sustainability plan toward a "Healthy City for All". Based on the World Health Organization best practices and social determinants of health, the *Healthy City Strategy* focusses on "Healthy People" (taking care of the basics), "Healthy Communities" (cultivating connections), and "Healthy Environments" (ensuring livability now and into the future). The Strategy outlines 12 long term goals contributing to overall health and well-being.

In 2001, Council adopted the *Framework for Action: A Four Pillars Approach to Drug Problems in Vancouver* identifying the need for Prevention, Treatment, Enforcement and Harm Reduction as a comprehensive approach that balances public order and public health in order to create a safer, healthier community.

Just and Sustainable Food Systems

To become a global leader in urban food systems, the City's *Greenest City 2020 Action Plan* (2011) and *Vancouver Food Strategy* (2013) have set city-wide goals towards more just and sustainable food production, distribution, access, and waste management. Community food assets are supported through policy, supportive land-use, infrastructure, and grants aimed to increase capacity-building and local food jobs.

Children, Youth and Families

The City adopted the *Children's Policy* in 1992 outlining a set of principles and entitlements to guide the City's work on children's issues.

The City's *Civic Youth Strategy* (1995) states: ensure youth have a place in the city, ensure youth have a strong voice in decision-making, promote youth and their contributions as a resource to the City and strengthen the support base for youth.

Childcare

The City's childcare policies and guidelines outline strategies to guide childcare facility development and support for families with children. While the City does not directly deliver childcare services, it advocates, forms partnerships, and invests in childcare spaces through direct operating grants, capital grants, maintenance, and financing growth policy and tools.

The Vancouver Joint Council on Childcare (JCC), jointly established between City Council, the Park Board, and the Vancouver Board of Education, provides direction and leadership to support and advocate for a strong and coordinated system of childcare and early learning, including the equitable development of publicly-owned early care and learning facilities and services. City Council reinstated the JCC in 2011, with an objective of an increase of 500 childcare spaces across the city over the next three years (2012-2014)

Age-friendly Action Plan

The City of Vancouver Age Friendly Action Plan has over 60 actions to make Vancouver a more safe, inclusive, and engaging city for seniors, from fully independent seniors to those who are more vulnerable and require additional supports.

Aboriginal Peoples and Ethno-Cultural Diversity

The City aims to ensure that local services and programs are available and accessible to Aboriginal and ethno-cultural communities. The City supports urban Aboriginal communities and non-profit immigrant service providers through grants, land-use planning, infrastructure supports, as well as partnerships with agencies and other levels of government.

Beginning in June 2013, and in partnership with Reconciliation Canada, the City is supporting a Year of Reconciliation by acknowledging the negative cultural impacts and stereotypes that resulted from Canada's residential school system, to witness the process of reconciliation and healing, and advance with a greater shared understanding of the historical impacts that have shaped the experiences of Aboriginal people to date.

Safety for Sex Workers and Preventing Child and Youth Sexual Exploitation



Elderly community member at a local celebration

While senior governments have jurisdiction over a number of health and safety issues for sex workers, the City aims to protect vulnerable adults engaged in street-based sex work from violence and exploitation, and prevent sexual exploitation of children and youth. The City will also address negative impacts of sex work on neighbourhoods and will work to improve the health and safety for all residents.

The *Missing Women Commission of Inquiry* (MWCI) report released in December 2012 set out a number of recommendations to improve safety for sex workers including three for implementation by the City. The December 2013 *Report back on Missing Women Commission of Inquiry* and City's *Task Force on Sex Work and Sexual Exploitation* responded to the direction of the MWCI and called for a coordinated approach across City departments and with the Vancouver Police Department (VPD) to enhance the health and safety of individuals involved in the sex industry and of all Vancouver residents, to reduce the negative community impacts, and to support prevention of sexual exploitation.

Local Area Directions

Building a healthy neighbourhood for all DTES residents is a key goal of the plan. Additional efforts must be made to assist the neighbourhood's most vulnerable and marginalized groups who face challenges due to homelessness, poverty, unemployment, drug/alcohol misuse, and challenges accessing health and social services. Ensuring that resident's basic needs are met through access to healthy and nutritious food, adequate housing options and affordable places to shop are maintained and enhanced. Residents must have a strong sense of community belonging, inclusion, dignity and safety to promote overall personal and community health and well-being. Children, youth and families must have safe, affordable and accessible programs and services promoting healthy human development, strong families, and safe places to learn, work and play. Social and health services must be readily available and accessible for all residents but particularly for more vulnerable residents that struggle with mental health, addiction, homelessness or engage in survival sex work. It is also vitally important to preserve important community social assets and look for opportunities to leverage additional ones.

While the day-to-day vulnerabilities in the DTES are evident, they present unique challenges following emergencies and disasters. The City runs an emergency social services program that helps meet the basic needs of residents when they're displaced from their homes due to fire and other emergencies. The City is also working towards engaging the extensive local capacity, such that exists in the DTES, through community-based emergency response planning.

8.1 Children, Youth, Families and Seniors

At the most basic level, we all need a good start in life in order to grow into healthy, productive citizens. This requires promoting the health and well-being of children, youth and families, and creating opportunities for safe and affordable childcare and youth programs. Consistent with the city-wide target in the Healthy City Strategy the City is proposing that over the next 10 years that the DTES neighbourhood target should also decrease child vulnerability from 51 percent to 15 percent (EDI).

EDI-Early Development

Instrument: Measures children's school readiness on five domains: (1) Physical health and well-being; (2) social competence (3) emotional maturity (4) language and cognitive development (5) communication skills and general knowledge.

There are currently 336 licensed childcare spaces serving children ages 0-12 in the DTES (not including preschool), whereas current need is estimated at 519 spaces, leaving a shortfall of 183 spaces. Additional spaces are needed to meet existing and future demand, particularly for infants and toddlers (0 to 2 years) and school age children (5 to 12 years). Population and employment growth is expected to generate need for an additional 444 childcare spaces by 2041.

	Current Supply of Licensed Childcare Spaces	Current Spaces Needed	2013 Shortfall	Additional Need to 2041	Shortfall to 2041
Ages 0 to 4	196	277	81	238	319
Ages 5 to 12 (School Age Care)	140	242	102	206	308
Total (ages 0-12)	336	519	183	444	627

Table 8.1 DTES licensed childcare: current supply, need, and projected need (2041)

Lord Strathcona and Admiral Seymour Elementary are the two public elementary schools in the DTES. School-age care spaces are co-located onsite at Lord Strathcona elementary school, and the adjacent Strathcona Community Centre and after-school care programs at the Ray-Cam Co-operative Centre serve students of both schools. The City continues to work with the Vancouver School Board (VSB) to seek new opportunities to provide school-age care on or near school grounds in the DTES and nearby areas.

Ensuring access to affordable high-quality childcare, including Aboriginal-focused childcare is essential for future generations in the DTES to have the best opportunity for a

good start. The importance is underscored by high levels of child vulnerability in the area as indicated by Early Development Instrument (EDI) scores and by the proportion of children living in low-income households. Culturally-appropriate childcare is essential to meet the needs of the community's Aboriginal residents, particularly given the greater concentration of Aboriginal populations in the DTES relative to the city as a whole, and the over-representation of Aboriginal populations within vulnerable groups in the area.

Youth in the DTES can access recreational and social programming at Strathcona Community Centre, and Ray-Cam Co-operative Centre, as well as through non-profit, social service and cultural organizations. Support and resources to vulnerable youth around substance misuse and life skills training are offered through service providers in the neighbourhood but more safe spaces for youth to access services and supports (educational, vocational, primary health care and housing supports) are also needed. There is a current and projected additional need for services and/or coordination of existing services to support youth transitioning out of care, as well as for mental health and addictions supports.

Parenting and caregiver programs, food, health, and child development supports are available in the DTES at CRABtree Corner, through the Vancouver Native Health Society, Aboriginal Mother Centre, Downtown Eastside Neighbourhood House, Strathcona Community Centre, Ray-Cam Co-operative Centre, and through other non-profit service providers.

The DTES has a high percentage of seniors (21 percent) compared to the city as a whole (13 percent). Seniors can access social and recreational programming through the Carnegie Community Centre, the Downtown Eastside Women's Centre, as well as outreach and support services offered through nonprofit agencies – including linguistic and culturally specific services through agencies such as S.U.C.C.E.S.S. Low-income and non-English-speaking seniors face particular challenges locating accessible housing and supports. There is a need for more affordable and culturally relevant programming for Chinese and Aboriginal seniors.



MacLean Park in Strathcona



Lord Strathcona Elementary School

Policies

The key strategic policy directions to support children, youth and families are:

- 8.1.1 Create more accessible and culturally relevant childcare and after school care spaces, and enhance affordability supports.
 - Identify opportunities to create more licensed non-profit childcare spaces through new and innovative partnerships, through leveraging development opportunities, and capital allocations with a particular emphasis on serving children ages 0-2 and 5-12.
 - Create additional opportunities for children ages 5-12 through the City's partnership with the Vancouver Board of Education to increase before and after school care programs colocated with school facilities across the city, including in the DTES.
 - Promote childcare affordability through partnership with senior governments and by prioritizing programs serving the most vulnerable populations where possible within the City's social grants allocations.
 - Continue to support existing and new licensed childcare, including school-age childcare programs through civic grants and other available supports.
 - Work with the Joint Child Care Council and senior governments to increase availability of Aboriginal-focused childcare.
 - Re-evaluate the City's Child Care Enhancement Grant to optimize the funding model to support the highest-need families in existing childcare programs.
- 8.1.2 Increase services and service coordination for vulnerable youth.
 - Work with public and community partners to increase services and service coordination for vulnerable youth and youth transitioning out of care.
 - Support public awareness and prevention of child and youth sexual exploitation through a range of partnerships, City social grants and collaborative funding approaches.
 - Stabilize core funding for staff and programs for youth (including 'at-risk' youth) in partnership with other funders and levels of government that focus on prevention, early intervention and crisis supports.
- 8.1.3 Increase accessibility to neighbourhood programs for vulnerable groups.
 - Expand access for low income residents at existing City/Park Board social recreation facilities/community centres.
- 8.1.4 Continue to encourage well-designed spaces for seniors, and adaptation of existing services, programs and spaces to meet the needs of an aging population.
 - As part of future development of community facilities, work to expand multi-purpose space for seniors programs and services.
 - Prioritize City grants that support non-profit organizations that support non-English speaking seniors.
 - Continue to help older adults and seniors maintain, find, or relocate their accommodations through the Tenant Assistance and Disaster Assistance programs.
 - Develop partnerships to offer more dementia-friendly, caregiver-inclusive adult programs, including multilingual and multicultural programs, at the community centres and library.

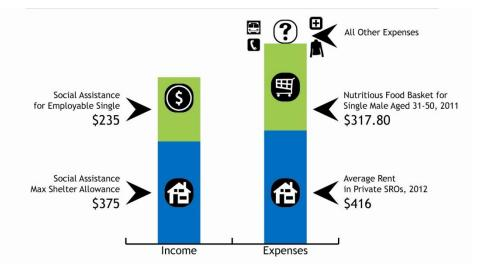
8.2 Access to Nutritious, Affordable and Culturally-appropriate Food

The availability of healthy and affordable food in the DTES has a direct impact on one's mental and physical well-being. Well over 6,500 residents receive Income Assistance in the DTES (refer to DTES Local Area Profile 2013) and have a lack of purchasing power (see Figure 8.2). This prevents them from accessing healthy and nutritious food because rates are not sufficient enough to cover basic necessities such as both food and shelter.

People who are homeless or have inadequate housing (e.g. living in an SRO with shared and/or limited kitchen facilities) further exacerbates limited access to food. While some organizations, such as the Downtown Eastside Community Kitchen, a program run by the Vancouver Food Bank, offer community kitchen programming, many residents rely on charitable or low-cost food with little nutritional value.

Neighbourhood Food

Networks are coalition of citizens, organizations, and agencies that work collaboratively to address food system issues with the goal of improving access to healthy, affordable, nutritious food for all. They are community-based engines that catalyze action, knowledge, and skill building through community programs.





Source: Ministry of Social Development and Social Innovation. Income assistance basic rates as of June 1, 2007; Dietitians of Canada. Cost of Eating in BC, 2011; City of Vancouver. Housing, 2012.

Opportunities to grow healthy food and create low-barrier employment have emerged in the DTES, via community gardens and three urban farms. City facilities and non-profit organizations also provide both immediate food relief and community development opportunities. The Evelyne Saller and Carnegie Centres provide low-cost and healthy meals for DTES residents, and Strathcona and Ray-Cam Cooperative Centre operate numerous food programs.

The DTES Neighbourhood House runs extensive food programs but their capacity is limited by their lack of space. The Downtown Eastside Kitchen Tables Project, a Potluck Café Society program, is a community-based social enterprise with seven community-driven food systems solutions, ranging from community economic development to food recovery. These organizations are part of the DTES Neighbourhood Food Network and contribute enormously to ensuring residents' health are prioritized, yet face funding instability and inadequately-sized facilities. There are also significant infrastructure gaps across the city for storing, processing and distributing healthy food. For example, the Vancouver Food Bank's renewed vision of increasing local, healthy, nutritious foods in partnership with local farmers and food businesses has meant more nutritious food is better distributed to high-needs communities. Their aging and insufficiently sized facility limits their ability to support higher volumes of local, healthy, nutritious foods in partnership with local farmers and local food businesses.

The Vancouver Food Strategy (2013) is the City's powerful new tool to help us meet our social, environmental, economic, and health goals. The strategy will help us create a just and sustainable food system for the city. It builds on years of food systems initiatives and grassroots community development, considering all aspects of the food system, from seed to table to compost heap and back again. We all have a stake in our food system. The ways we produce, access, prepare, eat and dispose of food are directly linked to our quality of life, vibrancy of our neighbourhoods and sustainability of our city.

The Food Strategy helps the City fully address Vancouver's food challenges and align the food system with broader City plans and processes through five main goals:

- 1. Support food friendly neighbourhoods.
- 2. Empower residents to take action.
- 3. Improve access to healthy, affordable, culturally diverse food for all residents.
- 4. Make food a centrepiece of Vancouver's green economy.
- 5. Advocate for a just and sustainable food system with partners and at all levels of government.

Although all five goals are important, the third goal relating to food access is particularly important in the DTES. Access to sufficient, safe, nutritious and affordable food is fundamental to health and equality, especially to vulnerable populations. Access means that it is within a reasonable walking, transit or cycling distance, as well as increased retail options such as community food markets, mobile healthy food vending or healthy corner stores. Vancouver's Food Strategy strives to achieve a 10 year target to increase neighbourhood food assets by 50 percent for food production, processing, distribution, access, and waste management.



Childcare centre

- 8.2.1 Source more local, sustainable, and nutritious food at key high volume food kitchens for lowincome/nutritionally-vulnerable residents.
 - Increase coordination and information of available charitable food sources including free and low cost meals.
 - Support businesses and social enterprises involved in processing and distribution of healthy, local, and sustainable food and connected to a food business incubator in the DTES.
- 8.2.2 Continue to support businesses, social enterprises and non- profit agencies involved in processing and distribution of affordable, healthy, local, and sustainable foods.
 - Pilot a healthy corner store program and/or community food market.
 - Pilot a mobile vending and/or green grocer project.
 - Provide grants support to the neighbourhood food networks to further their work in identifying food system challenges in the DTES and implementing solutions.

- Increase the percentage of local and sustainable food purchased by City facilities that also support local farmers and producers.
- 8.2.3 Increase individual and/or communal access to nutritious food preparation for tenants in existing and new buildings.
- 8.2.4 Continue to expand local food production and food growing opportunities.
 - Create new and support existing community gardens and/or urban farms.
 - Leverage urban agricultural opportunities in new developments.
- 8.2.5 Encourage more affordable restaurants/food retail businesses that serve the community through social enterprises or cooperatives.
 - Attract or facilitate the establishment of culturally appropriate, affordable food retail in areas of the neighbourhood.
 - Maximize food serving business assets that serve the low income community (particularly in the Community-based Development area) in accordance with the Social Impact Guidelines (see Chapter 18.0 Implementation).
- 8.2.6 Facilitate job creation in the food sector
 - Create food-related green jobs
 - Address challenges to growing, processing, warehousing and distributing local and sustainable foods.

8.3 Health and Social Services

Access to basic needs and high quality, low threshold health, social and community services is critical to the wellbeing of DTES residents. The DTES Local Area Profile describes the diversity of residents in the neighbourhood. The DTES is home to a large number of social and health services that provide critical support to residents but there are still some gaps and on-going challenges with coordination, funding and sustainability.

The DTES is also home to North America's first supervised injection site (INSITE). Significant research indicates that INSITE contributes to reduced overdose deaths, HIV, and Hepatitis C infection rates, improved access to other health and social services, and an increase in uptake of addictions treatment.

Recent City and academic studies (see Chapter 9.0 - Housing) have identified a "mental health crisis" in Vancouver with a significant number of people with severe mental health and addiction issues that do not have access to a continuum of treatment and supports. Although the primary mandate for the delivery of health services rests with the provincial government and Vancouver Coastal Health (VCH), the City plays a role in supporting the social service sector through advocacy, partnerships, leveraging grant funding, provision of space, and direct program and service delivery. Vancouver Coastal Health is currently developing a "Second Generation Health System Strategy for the DTES" with the goal to "support the evolution of local health services towards the provision of cost-effective, evidence-based care within a cohesive network of community-based health services." VCH has outlined 19 recommendations for action in supporting health care services to develop the best options for improving health outcomes in the DTES.

Although the DTES has a number of social/recreational facilities, the quality of the social infrastructure requires renewal and expansion to accommodate expected population growth. The Strathcona

Community Centre and Ray-Cam Co-operative Centre are essential places for children, youth, families and seniors and are highly valued by the community for social/recreational/cultural programs and services. The Evelyne Saller and Carnegie Centres are two City-owned social facilities that offer programs and services at no cost to patrons that enhance physical, mental, and social well-being. They serve as community living rooms primarily for low-income residents, seniors, and Aboriginal groups. The DTES Neighbourhood House provides programs and services but has space limitations at their current location.

Non-profit organizations provide community-based programs, services, and resources that strengthen neighbourhoods. There are a number of non-profits that deliver programs and services in the DTES that serve residents and visitors, but the need for affordable space is a challenge. Reviewing space needs and identifying co-location opportunities for non-profit organizations in the DTES would benefit a number of organizations, and maximize public benefits in the delivery of amenities.

The DTES has a high proportion of rental and social housing and high numbers of vulnerable residents (including isolated seniors, children, and people who may have underlying illness / existing health stress. These are all indicators for increased vulnerability to heat stress and associated illness. Although heat stress may appear less threatening in BC compared to the rest of the country, much of the BC population is less acclimatized to temperatures above 30 degrees Celsius and air conditioning is uncommon. Emergency room visits in Vancouver already increase with high summer temperatures and are expected to rise further with climate change and an aging population.

The plan's strategic direction in this area is to increase equitable access to high quality, accessible and inclusive health, social and community services and support organizations working with vulnerable residents. See Chapter 17.0 - Public Benefits for detailed actions related to social/recreational infrastructure.

- 8.3.1 Support programs serving Downtown Eastside residents within the City's range of policies and tools.
 - Utilize the City's social grants programs including Community Services, Childcare, Food, and Innovation Projects to support programs that serve DTES residents.
 - Explore opportunities to utilize City-owned space and/or privately owned sub-leased space at nominal rents for non-profit agencies.
- 8.3.2 Identify and protect social, recreational and cultural assets in the neighbourhood and leverage opportunities for new assets through development (see Chapter 17.0 Public Benefits).
- 8.3.3 Develop partnerships to identify and pilot new social programs and services for children, youth and families, seniors, newcomers and Aboriginal communities.
- 8.3.4 Through the Mayor's Task Force on Mental Health and Addictions, convene researchers, senior government, community partners, people with mental health and addictions issues, and Downtown Eastside residents to address the critical need for a continuum of supports for the most seriously addicted and mentally ill (see Housing Chapter 9.0 for actions).
- 8.3.5 Seek innovative low barrier service models to improve access to housing, food and support services with senior government and other partners for low income residents.

- Leverage funding partnerships with BC Housing and Vancouver Coastal Health to support Carnegie Community Centre and Evelyne Saller Centre to enhance work with vulnerable residents.
- Support the implementation of successful, evidence based, peer run support programs for those with mental health and/or addictions (e.g. managed alcohol program for illicit drinkers) through partnerships.
- 8.3.6 Work with community groups to identify actions to decrease the risk of heat related illness. Actions could include identification of community or building cool refuges, volunteer heat registries, patrols and improving access to drinking water.

8.4 Inclusion, Belonging and Safety

The DTES has many positive assets that are valued by residents because they make them feel like they are safe and included. It is also important for many residents to have spiritual connection, whether it's with one of the neighbourhood's many faith-based organizations or with nature and the outdoors. It is especially important for all residents to have a strong sense of safety, belonging, feel accepted and part of the diverse community in spite of its many health and social challenges. Many are feeling the negative effects of "gentrification" through rising rents, displacement from homes, poor nutrition, and lack of access to affordable programs and services. Despite these challenges, there is significant resilience, care and compassion to be found.

- 8.4.1 Enhance residents' sense of safety, inclusion and belonging.
 - Support projects that promote inclusion/belonging for all residents through grant funding.
 - Support neighbourhood-based safety and violence prevention initiatives and projects through grants and partnerships.
 - Support neighbourhood/VPD dialogues to promote increased community relations and improved safety.
- 8.4.2 Utilize regulatory policies, practices and new Community-based Development Program (pilot) Component (see Chapter 18.0 - Implementation) to retain existing assets and leverage new assets through development opportunities and the Capital planning process.
 - Proposals should not directly interfere with residents' ability to access or receive basic needs and supports.
 - Ensure that developments and businesses fit the DTES neighbourhood context, offer needed, locally serving uses and do not negatively impact the low-income community.
 - Support DTES groups (e.g. neighbourhood and resident groups, BIA's) to create a community-based "charter" linked to "good neighbour agreements" to promote inclusion and belonging for all residents.
 - Development proposals should strive to increase or promote local sense of community and social cohesion.
 - Community consultation shall be undertaken regarding how the proposal fits in the neighbourhood. If significant community concern is raised, amendments to proposals should be considered and/or agreements should be developed to help mitigate areas of concern.

- 8.4.3 Implement recommendations from City's Task Force on Sex Work and Sexual Exploitation and the report of the Missing Women Commission of Inquiry.
 - Allocate two staff to identify barriers affecting individual and community safety, identify policy/service gaps and best practices and work to improve safety and well-being.
 - Increase awareness of tenant rights, responsibilities and safety in SROs, with specific consideration for the needs of more vulnerable tenants (e.g women, sex workers, LGBTQ).
 - Support increased housing options for women involved in sex work.
 - Support the development of new programming to support sex workers who choose to transition to alternate lifestyles, including exiting sex work.
 - Continue VPD's Sister Watch program.
 - Support programs to prevent the sexual exploitation of children and youth.

9.0 Housing

Introduction

The Downtown Eastside (DTES) is a vibrant, historic and unique part of our city. Made up of a collection of neighbourhoods with distinct and mixed housing characteristics, the housing vision for the area balances the need for more affordability, buildings in good condition and healthier residents living within the existing housing fabric in each neighbourhood. As new homes in a variety of tenures, designs and forms are added to the area, the three-part vision of affordability, condition and supports will foster good health in quality housing in a healthy city with a greater diversity of housing types.

The DTES has historically been home to predominantly, but not exclusively, low-income residents. While many citizens across Vancouver are facing challenges with affordability, the income levels found in this neighbourhood make the affordability challenge most acute, as many of the residents have far less buying power and far fewer housing choices. The vision for the DTES is to be a vibrant hub of social innovation requiring housing for all income levels and in a diverse community. Sustainable urban development and land-use changes in this plan and across the city provide opportunities to solve some of the area's housing challenges.

Long-term sustainability and success must be supported by:

- Providing affordable housing choices for all incomes living in and wanting to live in the DTES because it provides the greatest housing affordability in the city
- Providing housing choice inside and outside the community for those who are homeless
- Maintaining and enhancing the level of affordability that currently exists for singles (including seniors) and families
- Improving the living conditions of low-income residents who still live in inadequate SRO rooms
- Assisting vulnerable residents dealing with mental health and addiction challenges to find and maintain housing with supports

The City acknowledges that revitalization and reinvestment in housing is a priority. A key challenge is to revitalize the area without displacing local residents who wish to remain in the DTES. Achieving housing affordability will remain a key objective in all neighbourhoods of the DTES. Partnerships are essential to providing sufficient affordable housing for the existing low-income community. The City needs to work and leverage other levels of government as well as private, non-profit and community stakeholders to assist in developing an affordable housing supply to meet local need. The DEOD will play a distinct role in terms of innovation to leverage partner equity as well as creativity to assist the City in both revitalizing the heritage SRO housing stock and also increasing social housing and affordable rental for low and moderate income households.

The first 10 years of the plan is focused on addressing immediate housing need, achieving best practice and more housing choice through scattered supportive housing sites as found through the Mental Health Commission of Canada's At Home/Chez Soi study, and encouraging affordable housing innovation with new types of partnerships resulting in new market and non-market housing models for singles (including seniors) and families. During and after the first 10 years, there will be opportunities to evaluate and build upon the success of these approaches through the creation of more affordable housing spanning across the continuum. Essential to the success of the plan will be the integrated linkages to a creative and thriving local economy, increased health and well-being, place-based neighbourhood improvements and distinguished urban design frameworks.

City-Wide Context and Policies

Council direction to develop a Downtown Eastside Local Area Plan included direction to accelerate and implement the Downtown Eastside Housing Plan (2005), thereby enhancing diversity in affordable market and non-market housing adjacent to the urban core. Other city-wide housing policies that set the context and foundation for this plan are referenced here.

Single Room Accommodation By-law (2003)

The SRA By-law was adopted in 2003 to manage the rate of change in the stock. The By-law covers rooming houses and Single Room Occupancy (SRO) hotels, non-market housing with rooms or studio units less than 320 square feet, as well as buildings and rooms that had been closed due to fire or other reasons, as these rooms could re-open as SROs.

Housing Plan for the Downtown Eastside (2005)

The Housing Plan focused on addressing the complex health and housing issues in the DTES. A key objective was revitalization of the neighbourhood without displacement of low-income residents, protecting 10,000 units of low-income housing as the area developed with new non-market and market development. Also included was the eventual replacement of all private owned SROs with self-contained social housing (at 100 units/year assuming the availability of senior government funding) and encouragement of more affordable market housing options (market rental, affordable homeownership).

Supportive Housing Strategy (2007)

The Supportive Housing Strategy was developed in partnership with Vancouver Coastal Health, BC Housing, and the City of Vancouver. The Strategy explored 'Housing First' congregate models (new construction) and scattered site models (rent and support subsidies in private market rental buildings). The first phase of housing delivery resulted in 14 supportive housing sites across the city, including a City land contribution (1,500 units city-wide) with 462 of the new supportive housing units located in the DTES (just under one quarter of the units).

Housing and Homelessness Strategy (2012-2021)

The Strategy outlines the City's overall strategic direction for housing, including what how much is needed, and how the City will enable the delivery of these housing units by 2021. The Strategy covers the entire housing continuum and a range of housing options available to all types of households. The three strategic directions of the Strategy are to:

- 1. Increase the supply of affordable housing
- 2. Encourage a housing mix across all neighbourhoods that enhances quality of life
- 3. Provide strong leadership and support partners to enhance housing stability





Rental 100 Program (2012)

The Rental 100 Program incentivizes new secured market rental housing throughout the city. This is an important part of the affordability continuum. Units remain rental for the life of the building or 60 years. One Rental 100 project is underway in the DTES, but there is the potential to use this policy to make more rental projects viable in the neighbourhood.

Defining Housing Need in the Downtown Eastside: Affordability, Condition and Health Supports

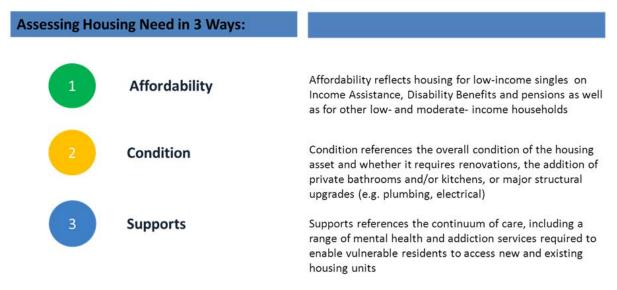


Table 9.1 Defining housing need in the Downtown Eastside

1. Need for More Affordability across the Housing Continuum

Housing affordability remains a challenge with a neighbourhood median income of \$13,691 in comparison to the city-wide median income of \$47,300. Approximately 50 percent of existing DTES residents live on fixed incomes, largely Income Assistance and small disability pensions, and the DTES is home to the largest number of homeless people in the city, some of whom have no discernible income (City of Vancouver Homeless Count, 2013). In 2013, 731 people were found homeless (124 unsheltered, 607 sheltered) in the DTES with the urban Aboriginal population continuing to be over-represented.

Traditionally, SROs have been the housing of last resort before homelessness. Around 1,100 BC Housingowned SRO rooms have been secured in terms of rents (\$375) and tenure, but the number of private rooms renting at or below shelter component of Income Assistance has fallen rapidly from 67 percent in 2007 to 26 percent in 2013. With fewer vacancies and a greater demand for affordable rental housing in the city, more and more SRO owners are choosing to rent to people who can afford higher rents. Even for those landlords who wish to provide more affordability, the very low shelter rate for those on Income Assistance make the business case of providing rooms at shelter rate extremely difficult without further subsidy. This trend puts more vulnerable people at risk of homelessness if alternative affordable housing is not available. It also significantly inhibits investment in renewing and refreshing the housing stock because it is very difficult to recover the investment when the existing tenants are low-income.

Approximately 1,000 other low-income singles and 650 families in the area are also currently paying more than they can afford on rent. During the life of the plan, it is estimated that another 1,900

households will also need social housing or an income subsidy to afford to live in market housing. To support this population, there is significant pressure for more affordable housing options throughout the 30-year life of the plan. The structure of families change over time, and the need for housing forms that are flexible to these changes will be key. Finally, there are newcomers to the area who are seeking more affordable homeownership options in this diverse and culturally vibrant community – a part of the continuum of housing need which also requires creativity, innovation and unique partnerships.

2. Need for Safer Housing in Better Condition

Balancing improvement of SRO conditions and keeping rents affordable to low-income singles remains an ongoing challenge. Approximately 5,000 low-income singles currently living in SROs will require improved conditions in their better housing within the 30-year life of the plan. Of these, 1,000 are living in publically owned SROs and 4,000 are living in privately owned SROs. The SRO Hotels are over 100 years old and the majority are in poor condition and becoming increasingly uninhabitable. The SRO Task Force has coordinated a number of tenant workshops to hear directly from tenants about actions that can be taken to improve conditions in SROs. The findings of the workshops also echoed the results of the 2013 Tenant Demographic Survey. Issues with safety, unsanitary conditions and lack of privacy with shared bathrooms, poor plumbing, pest infestation and a lack of cooking facilities and adequate food storage were identified as key concerns. Safety for women and seniors, particularly those who fear accessing shared bathrooms and other shared spaces in SROs, is an urgent issue. Through the coordinated partnership of the City of Vancouver Integrated Enforcement, and the Coordinated Working Group for Troubled Buildings, the City is now seeing a reduction in overall health and safety by-law violations, as well as, a reduction in the time to reach by-law compliance for most properties. In addition to building new affordable housing, providing safe, clean and upgraded SRO rooms will be key to improving the short and long term health of the people, their homes and their neighbourhood.

3. Need for More Health Supports for Mental Health and Addictions in Housing

Recent city and academic research indicates that at least two-thirds of the homeless and half of the SRO tenant population live with mental health and addictions issues and more importantly approximately two-thirds of these individuals either receive no or inadequate treatment (The Hotel Study, Honer et al. 2013) This amounts to approximately 3,500 people who currently require various levels of mental health and addictions support to both access and remain in healthy housing and approximately 2,100 of these who currently require additional supports. Many have current or previous episodes of homelessness and will require a range of flexible and adaptable long-term supports to ensure they have the best possible chance of staying in good health and remain housed over their lifetime.

Strategic Housing Directions



The housing vision over the 30-year life of this plan is to revitalize and reinvest in housing without displacing existing residents. It aligns with the City's Healthy City Strategy, with a focus on healthy homes for healthy people. The housing directions will contribute to a sustainable, inclusive and diverse community with a strong local economy, while preserving accessible and diverse amenities for local residents.

Diversity and Sustainability of Housing Options – Providing a range of affordable housing options to enable housing choice ensures the city's neighbourhoods remain diverse and resilient. This means that meeting the housing and support needs of the homeless, low-income SRO tenants, seniors, children and families require a wide array of housing solutions both inside and outside the Downtown Eastside.

Over the 30 years, the housing directions in this plan will address two-thirds of the existing and future social housing need in the DTES and the other third across the rest of the city, through other plans and major project sites. Inside the community, more housing options for low and moderate income families are needed in the private and non-profit sectors, as well as more market rental and affordable homeownership options for middle income households. Careful consideration regarding flexibility and housing mix in alignment with the housing character and objectives of each DTES neighbourhood will support goals for social and economic sustainability. These housing goals foster a range of housing types that reflect the need for existing and newcomer residents' cultures, tenures, unit sizes, incomes, ages and family structures (see also Chapter 6.0).

The City will continue to build on recent partnership creativity and innovation applied to the DTES, such as Atira Women's Resource Society's container social housing project for women near Oppenheimer

Park, the YWCA's social housing for single parents with children over a new Vancouver Public Library on East Hastings Street, Habitat for Humanity and Portland Hotel Society pilot project for affordable homeownership, Vancouver Native Housing Society Aboriginal healing lodge with social housing for lowincome artists and a new rent bank have achieved new opportunities in the neighbourhood and outside. Key partners such as non-profit housing providers, BC Housing and Streetohome have been integral to bringing these projects to fruition.

Affordability – Maintain and increase the supply of housing that is affordable to both existing and new residents. The priority need for affordability and replacement of SROs will be addressed by creating new social housing or rent subsidy programs over 30-years. The delivery of greater affordability for low-to-moderate income households will remain a priority as market rental and ownership housing options begins to diversify in the neighbourhood.

Social Housing – Target for Affordability

In terms of affordability, the city-wide target for rents in new social housing is 50 percent at rents ranging from Income Assistance shelter rates up to Household Income Limits (HILs) and 50 percent at affordable market rents. To address housing need in the Downtown Eastside and achieve the policy objectives of this plan, the target for affordability for new social housing for the Downtown Eastside will be one-third at shelter component of Income Assistance, one-third up to HILs and one-third at affordable market rents. In pursuing this target, greater flexibility may be required in terms of affordability to provide opportunities to maximize the delivery of social housing.

Renovated Rooms Designated Under the Single Room Accommodation By-law – Target for Affordability

Recognizing the significant role SRA designated rooms currently play in providing low-income housing for vulnerable tenants, the target for affordability for upgraded rooms will be one-third at shelter component of Income Assistance, one-third at no more than average SRO rent as defined by the City of Vancouver bi-annual Low-Income Housing Survey, and one-third at more than at average SRO rents for the DTES.

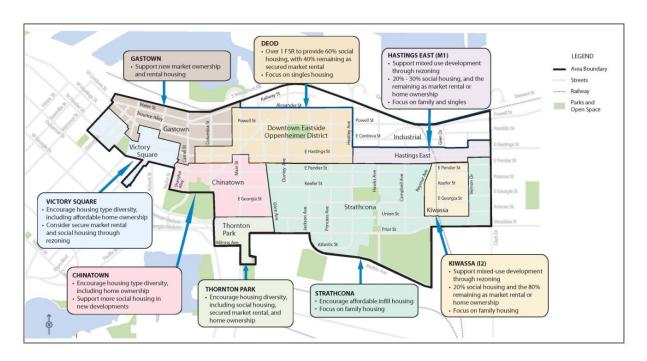
Condition – Improve conditions in rooms designated under the SRA By-law in the short term through grants to non-profit owners or operators while replacing them with self-contained social housing and other supportive housing options over the longer term. A key focus will be upgrading rooms while maintaining affordability and minimizing room loss as well as continuing to aggressively enforce health and safety by-laws and working with our partners (e.g. Vancouver Police Department and the Provincial Residential Tenancy Branch) to improve overall property management practices.

Supports – Work with the Province, Vancouver Coastal Health, and non-profit housing operators to increase availability of rent/income subsidies and health supports, including scattered site supported rental housing. Support approaches will be tailored to fit specific vulnerable groups, e.g. youth, aboriginal people, women, sex-workers.

Housing Objectives

Location of New Units by Sub-area

The housing objectives map below (Map 9.1) demonstrates the various opportunities to support diversity and affordability of housing in each neighbourhood of the DTES, highlighting the big change areas for housing, including the DEOD, Hastings East, and Kiwassa areas. Provincially-owned and non-profit owned sites should wherever possible be leveraged for more affordable housing through their



Map 9.1 Housing objectives

redevelopment potential within the life of the plan.

Summary of 10-Year and 30-Year Housing Objectives

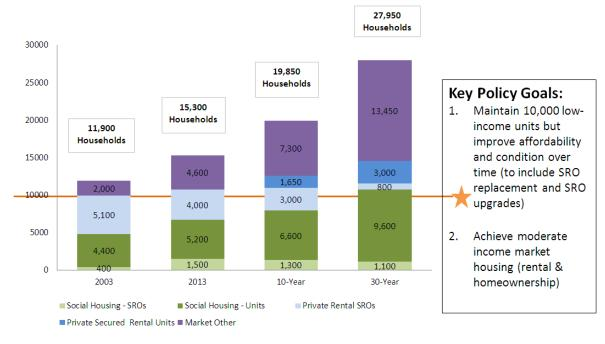
Given the sensitivity to the amount of housing need, condition of current low-income housing in the private sector (i.e. SROs) and consideration for mental health and addictions support services, the housing objectives for the DTES have been strategically staged over the life of the plan. The first 5-10 years will be to mobilize partnerships and innovation to address the current housing and health crisis in the neighbourhood. Years 10-30 will continue to build and sustain a vibrant and affordable community next to the urban core. A comprehensive summary of the housing objectives for the total 30 years are reflected below. Unique to this local area plan is the addition of targeted housing objectives to be met in the first 10 years in recognition of the urgency to meet specific housing need in the DTES.

Total 30-Year Objectives:

- 1. Create 4,400 new social housing units in the DTES
- 2. Address the need for an additional 3,350 social housing units for DTES residents outside the DTES (including social housing, supportive/scattered site housing or rent subsidies)
- 3. Request 1,650 ongoing rent subsidies from the Province for DTES residents to increase affordability in existing social housing and private market rental housing
- 4. Achieve partnership funding for 1,900 scattered sites (income and health supports) for DTES residents with mental health and addictions and 150 residential beds in the DTES
- 5. Encourage 2,200 upgrades to SRO rooms (including 1,100 renovated BC Housing rooms and 1,100 upgrades to non-profit operated rooms to contain private bathrooms and cooking facilities)
- 6. Create 3,000 new units of secured market rental housing (including Rental 100 projects, 40 percent market rental policy in DEOD, and converted SRO rooms to units)
- 7. Accommodate estimated 8,850 new affordable homeownership units

First 10-Years Objectives:

- 1. Create 1,400 new social housing units in the DTES
- 2. Request 1,650 new rent subsidies from the Province for DTES residents to increase affordability in existing social housing and private market rental housing
- 3. Achieve partnership funding for 1,300 scattered sites (income and health supports) for DTES residents with mental health and addictions and 150 residential beds in the DTES
- 4. Encourage 1,900 upgrades to SRO rooms (including 1,100 renovated BC Housing rooms and 800 upgrades to non-profit operated rooms to contain private bathrooms and cooking facilities)
- 5. Create 1,650 new units of secured market rental housing (including Rental 100 projects, 40 percent market rental policy in DEOD, and converted SRO rooms to units)
- 6. Create 1,650 new units of affordable market rental housing in the DTES



Proposed changes in Downtown Eastside housing stock

Figure 9.2 Downtown Eastside expected housing unit growth by type, 2003-2043

Figure 9.2 shows the expected number of housing units by type to be achieved in the 40-years since the 2005 DTES Housing Plan was created (using 2003 data). Two key policy objectives are visible in the change in housing types over the course of 40 years: the improvement to condition of housing with private SROs replaced with self-contained social housing, and the introduction of affordable market housing, including secure market rental housing and affordable homeownership.

Local Area Directions

9.1 Housing Diversity and Social Sustainability

A diversity of affordable housing and support options in and outside the DTES is needed to offer more choice for all residents, thereby assisting the community to become more resilient and neighbhourhoods city-wide to become more socially sustainable. Housing and health needs can change over the course of a lifetime so adaptable responses both inside and outside the neighbourhood will improve housing options for residents over the long-term. Affordable, flexible and appropriate housing and unit design that supports residents to age in place will continue to be important as the population ages. Culturally conscientious design attributes that consider the need for seniors and various types of family structures over the course of an individual's lifecycle in the DTES will support socially sustainable housing models for both individuals and families.

Local businesses and the economy will benefit from growth and diversification of housing options in the neighbourhood. The plan will increase market rent and affordable homeownership opportunities for moderate-income households and improve social sustainability close to jobs and the urban centre. Market development will be the fastest growing housing type over the next 30-years. Overall, an estimated 10,000 new units will be accommodated in this period and the following policies will assist in achieving greater housing diversity and social sustainability.

- 9.1.1 Offer a variety of housing choices and community facilities for a sustainable community that is home to a mix of households including tenure, size, income, age and culture (see Chapter 6.0 Places).
- 9.1.2 Seek special cultural considerations for housing for Aboriginal singles as well as families, including intergenerational housing.
- 9.1.3 Continue to seek additional social and market rental housing opportunities, including 'scattered supportive housing' options, across the city, to enable housing choice outside of the DTES.
- 9.1.4 Unless otherwise indicated, the target for family social housing units will be 25 percent of all social housing units in new developments. Family units will be two or three bedrooms designed in accordance with the High Density Housing for Families with Children and located on lower floors.
- 9.1.5 In market housing, unless otherwise indicated, require that a minimum of 25 percent of units in new multifamily developments have two and three bedroom units for families designed in accordance with the High Density Housing for Families with Children Guidelines and located on lower floors.
- 9.1.6 Explore incentives to facilitate development of rental housing, particularly on small frontage lots (less than 75 feet), in the area including exploring changes to the Parking Bylaw to provide tools to reduce the amount of parking required on site.
- 9.1.7 Encourage greater affordability for low-income singles (including seniors and youth) in secured market rental units (e.g. through a housing agreement resulting from grants or changes in unit sizes for converted SRO units).

- 9.1.8 Support market opportunities for secondary rental for individuals and families in the DTES (e.g. secondary suites, laneway houses, rented condos).
- 9.1.9 Consider mobility and sensory limitations of seniors and other individuals such as 'aging in place', by applying the safety and accessibility provision that are reflected in the Vancouver Building Bylaw.
- 9.1.10 Encourage affordable homeownership opportunities for individuals and families.

9.2 Increase Affordable Housing Options for Downtown Eastside Residents

The City's policies will support the creation of new social housing, encourage upgrades of the existing stock and encourage new forms of market housing however, but the City can only achieve a fraction of these ambitious goals without partners in senior government. Greater affordability and a higher number of supports could be achieved with a three way partnership across all levels of government. Working with the provincial and federal governments to achieve sufficient affordability (and appropriate supports if needed) in market and non-market rental units will be a key objective for the City.

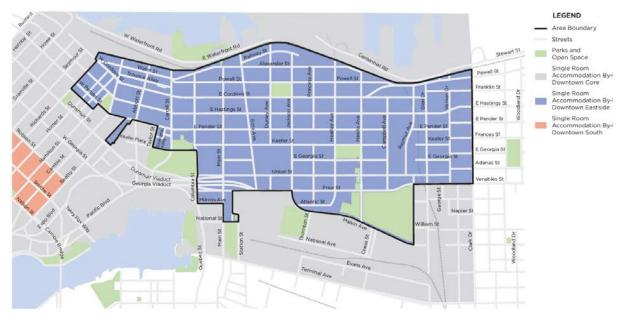
To achieve 4,400 new social housing units over the 30 years, the City will leverage three City-owned sites for social housing partner development and replace 200 City-owned SROs. There are 400 units of social housing already under construction and not yet occupied in the Downtown Eastside, and 460 additional units under review or likely to be in progress in the next 5-10 years, including city-owned sites (1015 East Hastings Street, 950 Main Street, and 177 West Pender Street) allocated for 100 percent social housing delivery by a senior government or non-profit partner. In addition, new land use policy has the potential to add another 1,400 units to the Downtown Eastside, with additional units (300) if the Viaducts are redeveloped. The housing objectives also include partner contributions of 1,500 net new units through infill or redevelopment of existing BC Housing social housing sites (MacLean Park and Stamp's Place) as well as the redevelopment of aging non-profit housing owned social housing stock in the DEOD and Strathcona. Other publically owned sites, such as the Vancouver Coastal Health Authority site on Hastings (DEOD), are likely to achieve social housing within the life of the plan.

Federal/Provincial rent subsidies would leverage the new market rental units which are being developed within the City's Rental 100 program and would allow a greater proportion of non-market housing to be targeted at those in the lowest income group of tenants – including families, youth and seniors. It is likely that the City on its own could enable more options for secured market rental and affordable homeownership delivered by the private sector for moderate income households.

- 9.2.1 Increase housing options for vulnerable community residents including people who are homeless, low-income SRO tenants and others at risk of homelessness, those with mental illness and addictions, persons with disabilities, youth and seniors, by identifying appropriate opportunities for social and supportive housing. New supportive housing may include developments and/or the use of a 'scattered sites'in market rental housing where rent subsidies and support services are provided to individuals living in rental.
- 9.2.2 Continue to seek strategic partnerships to maximize the delivery of more affordable housing across all neighbourhoods of the DTES to further address the need for units and affordability (e.g. senior government funding, non-profit partners, private sector).

- 9.2.3 In the DEOD Sub-area 1, additional density can be bonused above 1.0 FSR with bonus density up to 5.0 FSR for projects with 60 percent social housing units and 40 percent secured market rental housing units, with potential for additional bonus density above 5.0 FSR considered on a case-by-case basis to support project viability (see Chapters 6.0 and 7.0 and the Downtown Eastside Rezoning Policy).
- 9.2.4 In DEOD Sub-area 2, 3, and 4, additional density can be bonused above 1.0 FSR with bonus density up to 2.5 FSR (based on site context and urban design performance) for projects with 60 percent social housing units and 40 percent secured market rental housing units. Additional bonus density may be considered on a case-by-case basis when all of the residential use is social housing.
- 9.2.5 In Victory Square, through development permit, allow additional height up to 105 feet for a minimum of 2/3 social housing or 100 percent secured market rental (see Chapters 6.0 and 7.0).
- 9.2.6 In the Hastings East Street, all rezonings should achieve a minimum of 20-30 percent of units as social housing (see Chapters 6.0 and 7.0) with the balance as market rental or strata housing. Within social housing, target 25 percent of all units as two and three bedroom units for families (except seniors and supportive houisng), designed in accordance with the High Density Housing for Families with Children Guidelines.
- 9.2.7 In Kiwassa, all rezonings should achieve 20 percent of the units as social housing (see Chapters 6.0 and 7.0). These units should be targeted to low and moderate income families, including two and three bedroom units.
- 9.2.8 In all cases where social housing units are secured through provision of additional density, units will be delivered as completed social housing units enabling the partner to meet affordability objectives, on terms that are satisfactory to the City.
- 9.2.9 On redevelopment of sites with existing SRO rooms, ensure that all rooms are replaced with selfcontained social housing or deliver the percentage of social housing required under the inclusionary zoning policy for that zone, whichever is greater.
- 9.2.10 The amount of social housing or market rental housing to be provided in exchange for provision of additional density, as set out in this plan, may be subject to review as economic conditions change.
- 9.2.11 In all cases where tenants will be displaced as a result of demolition or renovations, a tenant relocation plan will be required to the satisfaction of the City.
- 9.2.12 On sites with existing social housing, ensure that older social housing buildings can be renewed if needed over the life of the plan, with the goal of increasing the number of social housing units and maintaining or improving the level of affordability being provided. Rezoning of these sites will be considered to renew and increase the stock of social housing, recognizing that projects may include a market housing component (rental or ownership) to assist with project funding (see Chapters 6.0 and 7.0 and the Downtown Eastside Rezoning Policy).
- 9.2.13 Unit size can be flexible to as low as 250 square feet (net) for new buildings for single selfcontained units, as well as encouraging more family units and two and three bedrooms where possible. The size, design and mix of units in the building must be satisfactory to the City, in accordance with the Micro Unit Policies and Guidelines.

9.3 Improve Conditions For People Living in Single Room Occupancy (SRO) Hotels



Map 9.2 Single Room Accommodation By-law boundaries

Single Room Occupancy Hotels (SROs) will continue to play a key role in the plan, especially in the first 10-20 years (see glossary of terms for definition of 'Single Room Occupancy hotel' and rooms designated under the 'Single Room Accommodation By-law'). BC Housing-owned SROs (1,100 rooms) will be upgraded in the first 10 years of the plan ensuring the buildings are safe, affordable and energy efficient - and protected over the long term for individuals who are at risk of homelessness. Approximately 4,000 private SROs will require varying levels of reinvestment. The long-term goal is to replace all SRO rooms with self-contained social housing or supportive housing units for low-income tenants, either in the existing building or within a new housing development, and allow a certain number of SRO buildings to become secure market rental In 30-years, the objective is to have incentivized 1,100 privately owned SROs in poor condition (800 in first 10-years) to become non-profit managed, upgraded secure market rental units with private bathrooms and cooking facilities, thereby securing affordability and improving condition while minimizing overall room loss. By the end of the plan, new self-contained social or supportive housing will replace SRO rooms (see Map 9.2 and Chapter 17.0 – Public Benefits) while, in addition, also retaining some of the SRO rooms in the housing stock (800 private, 1,100 BC Housing owned SROs).

- 9.3.1 Increase regular monitoring of the SRA By-law, continue annual SRO inspections and target enforcement (prosecution and/or injunctions) against owners who do not comply with City by-laws.
- 9.3.2 Increase compliance with City by-laws for offending property owners, as well as, a reduce the time to reach by-law compliance through coordinated partnerships and initiatives of the Integrated Enforcement, and the Coordinated Working Group for Troubled Buildings teams.

- 9.3.3 Continue tenant/landlord education campaign to provide information on City by-laws and the Residential Tenancy Act and require owners to post notice of "who to call" for assistance with City by-laws or the Residential Tenancy Act.
- 9.3.4 Provide an annual City grant to a non-profit organization to allow them to assist tenants through a Residential Tenancy Act arbitration process.
- 9.3.5 Work with the Residential Tenancy Branch to create a distinct SRA category in the Residential Tenancy Act that would clarify and improve definitions/requirements related to guest fees; eviction procedures for criminal behaviour; and request that rent increases be tied to the designated SRA unit rather than the tenant.
- 9.3.6 Encourage SRO upgrades to semi or self-contained units while securing affordability through Housing Agreements. Consider providing City grants to non-profit owned or operated buildings and work with a private lender to establish a loan fund that can be accessed by private owners.
- 9.3.7 Amend the Zoning and Development By-law to allow the Director of Planning flexibility to relax the minimum unit size for rooms designated under the SRA By-law that have been upgraded to include bathrooms and cooking facilities in order to improve conditions and overall loss of rooms.
- 9.3.8 To facilitate the upgrading of SROs, delegate Council authority to the Chief Housing Officer for an SRA permit for the purpose of conversion/demolition to upgrade designated rooms to include an addition of a bathroom and cooking facilities.
- 9.3.9 Ensure SRA By-law fees are charged in addition to Development Cost Levies (DCL). Request that the Province amend the Vancouver Charter and delete the requirement that SRA By-law fees be deducted from DCLs.

9.4 Improve Housing for People with Mental Health and Addictions Issues

A strategic approach is needed with key partners to keep people healthy and in better housing while preventing crisis and more costly responses such as shelters, corrections, hospitals and police services. The plan identifies the need for partners to provide more housing choice, including scattered supportive housing models (based on a Housing First approach) evidence-tested through the Mental Health Commission of Canada's At Home/Chez Soi project. Over 30-years, it is estimated that DTES residents will need an additional 1,900 mental health and addictions supports (1,300 in 10 years) in order to live independently. Depending on where the people who need these supports are living, these units may require rent subsidies to address the need for affordability. Better affordability, housing condition and supports in a scattered site model will provide more housing choice for people with mental health and addictions to live in rental housing where they choose, inside the DTES or in other parts of the City. A comprehensive continuum of care will address the crisis level in the community and partnerships with the Ministry of Health, Vancouver Coastal Health, the Provincial Health Authority, and Providence Health will be important in funding and delivering this component.

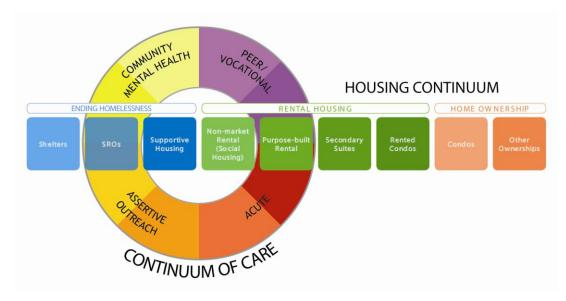


Figure 9.3 Continuum of care and Housing continuum

Policies

- 9.4.1 Work through the Mayor's Task Force on Mental Health and Addictions with community partners, the Ministry of Health, Vancouver Coastal Health the Provincial Health Services Authority and BC Housing to increase support services, particularly Assertive Community Treatment teams for tenants in existing supportive housing and SROs in the Downtown Eastside.
- 9.4.2 With government partners, leverage existing opportunities for additional 'scattered site' units to address the mental health and addictions needs of the homelessness and SRO tenants in the Downtown Eastside. Support services would be provided to individuals living in rental buildings with more choices to access housing and supports both inside and outside the Downtown Eastside.
- 9.4.3 Work with partners to increase hospital based and long term treatment capacity for people in acute crisis and those requiring longer term treatment and high levels of support to prevent self-harm and public safety issues.
- 9.4.4 Work with the Vancouver Police Department and Vancouver Coastal Health to develop a joint model (Rapid Response Team) for people with severe mental health challenges.

Conclusion

The housing policies in the DTES Local Area Plan strive to achieve diversity, sustainability and balance. The 2005 DTES Housing Plan set priorities for the neighbourhood to revitalize the area's housing, retail and commercial components without displacing existing residents. The Local Area Plan is an implementation strategy for these policies within a contemporary framework. Encouraging new forms of rental and affordable homeownership as well as social housing for seniors, families and people working in the city core will accommodate a growth in population of up to approximately 12,000 people. The ultimate goal over the 30 years will be to promote healthy people by bettering housing conditions, reducing housing anxiety with more affordability, and pursuing innovation and creativity through partnerships—partnerships with private, non-profit and government stakeholders that indicate a deep commitment to the vibrancy of this neighbourhood.

QUICK-START ACTIONS

Increase Housing Affordability for Individuals and Families with Low-Incomes

Complete approximately 850 social housing units currently in process in the first 5 years of the plan.

Develop a strategy to leverage an expanded and targeted DTES rent subsidy program linked to the Mayor's Task Force on Mental Health and Addictions initiative.

Request amendments to Residential Tenancy Act to stabilize tenancies in SROs by limiting rent increases, resulting from tenant change-over.

10-Year Objective: 1,400 social housing units, 1,650 rent subsidies.

Improve Conditions of Single Room Occupancy Hotels

Offer grants to non-profits for upgrades to SROs while maintaining affordability.

Support the renovation of BC Housing SRO rooms.

10-Year Objective: 1,900 improved SRO rooms.

Improve the Health Conditions of People with Mental Health and Addictions

Work with the Mayor's Task Force on Mental Health and Addictions to explore a range of housing and support interventions for people living with mental health and addictions.

Explore creative financing using a 'cost-benefit' approach for scattered supportive housing models (rent and income supplements).

10-Year Objective: 1,300 scattered supportive housing sites.

Encourage Housing Diversity

Explore ways to make Rental 100 more viable on smaller sites.

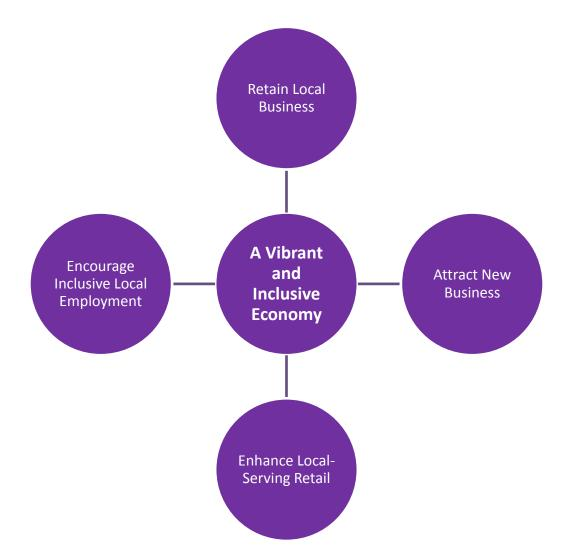
10-Year Objective: 1,650 secure market rental units.

Develop affordable homeownership models to enable easier access to homeownership for people on low to middle incomes.

10.0 Local Economy

Introduction

To meet the challenges facing the local economy in the Downtown Eastside (DTES), and achieve its goals and maximize all available opportunities, the strategies focus on four key directions as seen below:



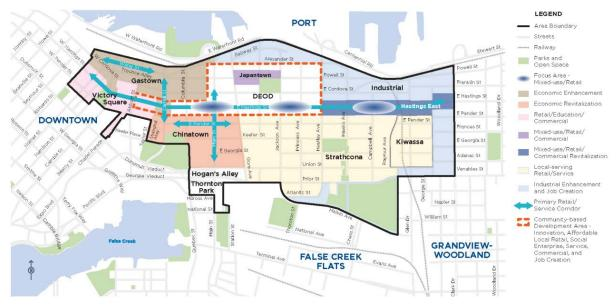
The City's economic goal is to foster a robust, competitive, resilient and sustainable economy and maintain a high quality of life for its residents and workers. In the DTES, local needs and livelihoods need to connect with the city-wide, regional and global economies. New and existing local businesses need to be supported and there should be stronger connections and closer working relationships between businesses and residents. Social enterprise and local economic innovation require an environment in which they can grow and thrive. Residents need to be able to access affordable goods and services close to where they live. And, most importantly, all residents need to make a living to afford to meet their basic needs and create a better life for themselves, their children and their community.

There are significant structural issues that create barriers to achieving employment and economic

prosperity for DTES residents and businesses. A large proportion of DTES residents experience poverty through living on fixed incomes and inadequate Income Assistance levels have remained the same (from 2007 to 2014) despite cost of living increases. This lack of purchasing power to support local businesses and an inability to participate fully in the economy is just one of the challenges facing this area. A 'digital divide' is also evident where many residents lack sufficient access to technological and communication tools and the opportunities associated with them. It is clear that the local economy cannot be separated from the housing issues, built form, history, heritage, safety and well-being of its residents. As a result, an integrated approach with support from senior levels of government is required.

This chapter builds on decades of work to revitalize the local economy in the DTES while accommodating growth and without displacing any existing residents. It proposes special actions and policies to encourage local economic development and build the mixed economy (micro to global economic activities)—while at the same time ensuring that commerce, retail services and employment opportunities are available for all residents into the future.

The DTES local economy strategies will be implemented in each neighbourhood as shown in the map below.



Map 10.1 Local economy strategies

City-wide Context and Policies

The local economy in the DTES involves many different economic activities ranging from small family businesses, community volunteering and survival livelihoods, to large international and global enterprises. There are approximately 2,800 businesses and industries in the area (including many social enterprises) and about 19,500 people working there. An estimated 13 percent of people who work in the DTES also live in the area. Statistics Canada estimated in 2006 that 11.3 percent of the people who could work were unemployed for various reasons. Volunteerism is high and deeply valued by many residents. In 2013, 2,075 volunteers contributed to 29 organizations funded by the City of Vancouver, giving 108,955 hours of their time. In addition, residents often participate in other informal and survival economic activities. There are opportunities for the economy to grow in such a way that the many residents who are interested in working could also benefit.

The DTES has mixed land uses and many diverse economic activities. In recent years, there have been signs of economic improvement, with new businesses locating in some neighbourhoods and a number of social enterprises creating local employment and services. The most prevalent DTES businesses are classified as professional, scientific and technical services, administration, support services, waste management and remediation and retail activities (Dunn and Bradstreet 2012), with Chinatown and Gastown seeing the most growth in



commercial floor space since 2001 (Local Area profile 2013). The DTES also has a long history of industrial activities such as apparel, food manufacturing and wholesaling and creative outlets.

Considerable growth in the digital creative industry, animation and design studios is occurring and more education institutions are attracting younger residents to the area. Many local businesses are moving towards 'green' enterprise models and practices and adapting their operations to align with global trends and, at the same time, helping the City achieve its Greenest City Action Plan sustainability objectives. Compared to city-wide trends, there is a large cluster of non-profit service agencies in DTES (estimated at 174 in 2012) sponsoring numerous social enterprises linked to low-barrier jobs (e.g. jobs with more casual work hours, on-the-job supports, graduated entry etc.) service industries and support for local businesses and residents. Some examples of the positive impact that social enterprises have already had include the fact that four of the larger social enterprises in the DTES employed 360 residents in 2012 and are believed to provide substantial savings to public service subsidies and programs.

The arts play an important role in the economic vitality of the DTES with a strong creative community contributing to positive change in the area. Artists tend to be attracted to this neighbourhood due to the inexpensive housing and easy access to resources such as studio space, galleries, rehearsal and performance spaces, artist-run centres and associations.

The future DTES community is expected to continue to include people with diverse social and economic backgrounds. Accordingly, the main challenges going forward are centred on building the economy to serve the interests of all residents of all incomes and business interests while also creating benefits for those who are unemployed, dependent on Income Assistance, pensions and/or the informal economy, the working poor and who are more vulnerable to the effects of change. The goal is to provide a base to support existing and new businesses and retail outlets, resulting in the tenanting of vacant storefronts and buildings while ensuring that low-income residents have better access to the inexpensive goods and services they need. Using the DTES SIA as a priority of the plan, Social Impact Objectives and a Social Impact Management Framework were developed as a result and are proposed as a tool for implementing local economic development strategies (See Chapter 18.0 - Implementation).

The strategic policy directions are explained in greater detail below.

"The arts are seen to play a central role in the social health of the community and it has been a recent perception that the 'artsiness' of DTES has played a role in gentrification of the neighbourhood. This trend has been the result of elite groups and institutions making the area a more 'trendy' destination, leading to rising property values, higher rents and displacement of lowerincome artists. This has also been accelerated by reduced funding from government, leading to it becoming considerably more difficult to work as an independent or emerging artist."

--Karen Ward LAPP committee member, Gallery Gachet

Policy Context

The City's economic goal is "to foster a robust, competitive, resilient and sustainable economy while maintaining a high quality of life for its residents/workers". This goal is associated with the following planning principles which have been drawn from all current and related policies:

- Develop strategic zones (i.e. green enterprise zones and digital business districts) that engage citizens and business leaders in the incubation, acceleration and demonstration of local innovations.
- Avoid displacement or destabilization of existing city-serving land uses including industrial and employment areas.
- Develop and refine employment space strategies that meet future growth needs, align with the City's economic action plan and align with the City's Economic Action Plan and align with local neighbourhoods.
- Consider the value of existing affordable commercial spaces.
- Ensure job space is well integrated with the transportation network. In doing so, provide higher proportions of office and other higher ridership uses in close proximity to transit stations.
- Ensure appropriate levels of office, entertainment, creative incubators, educational facilities and retail space are included in mixed-use development.
- Enhance and support local community economic development and innovative green enterprise in neighbourhood commercial districts.
- Engage businesses in improving housing affordability and choice to attract and retain a diverse workforce.
- Enhance the affordability and availability of childcare for working families.

The economic goal of the Healthy City Strategy is "Making Ends Meet and Working Well - Our residents have adequate income to cover the costs of basic necessities, and have access to a broad range of healthy employment opportunities", which speaks to the need for the economic strategies to be people-based as well.

Additional city-wide economic policy context is provided by the Vancouver Economic Action Strategy with four areas of focus: creating a *healthy climate for growth and prosperity*, providing *support for local business, new investment* and global trade, and *focus on people thereby attracting and retaining human capital*. The Regional Growth Strategy provides the land use framework for planning related to utilities (water, liquid waste and solid waste), transportation, housing and air quality. This strategy also shows how the region will accommodate the over one million people and 600,000 new jobs that are expected to come to Metro Vancouver in the next 30 years, to



2040. The plan takes these growth projections into account to ensure that growth targets are appropriate for the area and in line with regional policy.

Work on the Council-approved Chinatown Neighbourhood Economic Revitalization Strategy (2012) will also continue as part of the DTES LAP, alongside the community to help guide city policy decisions, priorities, budgets and capital plans in the Chinatown community.

The industrial land base is a critical component of a resilient and adaptive economy. Metro Vancouver's Regional Growth Strategy: Metro Vancouver 2040 - Shaping Our Future provides a framework on how to

accommodate the over one million people and 600,000 new jobs that are expected to come to Metro Vancouver in the next 30 years. A key goal of this plan is to protect the supply of industrial land throughout the region and in conjunction with municipalities. Accordingly, the Industrial Lands Policy identifies the boundaries of industrial land that should be retained for industry and/or other uses needed to support port/river-related industry needs. This policy identifies seven industrial areas in the city, each with their own area-specific policies, including the industrial lands of the DTES. The DTES local economy strategies align with the abovementioned policy framework.

Local Area Directions

The local economy strategies aim to build an inclusive and mixed local economy, retaining existing businesses where possible, attracting new business to the area, facilitating more retail neighbourhood centres to serve the day-to-day shopping needs of residents and more meaningful local employment for those who wish to work. The local economy strategies seek to meet the needs of the low-income residents dependent on survival activities (including micro-enterprises and volunteering) and create opportunities for employment and small business creation. At the same time, they strive to foster innovative partnerships between the City, other governments, Business Improvement Associations (BIAs), non-profit agencies and post-secondary institutions to develop a vibrant, diverse, successful, inclusive and localized economy enabling businesses to grow and improve viability in the regional and global contexts.

The strategies also focus on helping and benefiting the more vulnerable, low-income residents and local businesses affected by change as the plan is implemented, which is key to the economic, environmental and social well-being of everyone in the neighbourhood.

Finally, many residents and community organizations are busy on the ground and involved in innovative, grassroots initiatives that are already showing promising results when it comes to alleviating



economic barriers. Through these policies, the City is committed to building community capacity by acting as a supporter and facilitator of these local, place-based approaches already in action.

10.1 Retain Local Business

The diversity of existing businesses must be maintained and businesses that serve the local community (all residents of all incomes) need to be supported. It is also necessary to ensure developments and businesses offer where possible, locally-needed, locally-serving uses and not significantly exclude or negatively impact the low-income community. Over the next 10 years the target is to at least retain the existing estimated 2,800 businesses in the area.

- 10.1.1 Give support to existing businesses, foster business-to-business networking and create more demand for local products and services.
 - Adapt land use policies and building code modifications to allow mixed/multiple



business uses on ground floor premises and help accelerate small building conversions and renovations of business premises (especially in older buildings that are costly to maintain) for those businesses following the Community-based Development and Good Neighbour Practices components of the Social Impact Management Framework (see Chapter 18.0 - Implementation).

- Assist the BIAs to enhance the business environment through business-to-business networking, local funding innovations, local procurement and measures to achieve competitive advantages over other neighbourhoods.
- Support growth of existing commercial or industrial uses by permitting bonus density for retaining existing local business in the DEOD. This would be contingent on businesses working with components of the Social Impact Management Framework (see Chapter 18.0 -Implementation). For example, by creating local employment opportunities and utilizing Good Neighbour Practices.
- Continue to improve infrastructure, digital connectivity and the public realm environment to support business competitiveness, sharing between businesses and institutions and create opportunities for local residents for education, self-employment and micro business development.
- Facilitate green enterprise practices and innovative green business methods to achieve the Greenest City Action Plan objectives and create local employment (Examples include; Transformation of organic waste collection, green processing and related practices; Recycling innovations; Green roof development for enhanced access to community green space and local food production).
- 10.1.2 Direct special attention to locally-serving businesses, supporting successful social enterprises and maximizing the potential of the industrial lands and historic heritage areas
 - Identify, secure and maximize economic/business assets that serve the low-income community (particularly in the Community-based Development area) in accordance with the Social Impact Management Framework (see Chapter 18.0 -Implementation).
 - Ensure the regulatory environment and city infrastructure maximizes opportunities for industrial lands and existing industrial enterprises.



- Work with the BC Ministry of Jobs, Tourism and Skills Training to implement principles of the BC Small Business Accord (2013) which are designed to improve conditions across British Columbia to ensure that small businesses prosper.
- Promote a Social Procurement Policy for DTES involving a partnership between governments, institutions, non-profit service agencies and businesses to support economic and employment development.
- Initiate a partnership with BC Social Innovation Council to support the Action Plan for Social Innovation in BC. In particular, support strategies involving the Social Enterprise Investment tax credit, social procurement requirements, Community Contribution Companies and targeted strategies around social entrepreneurship.

- Explore the use of taxation instruments, financial tools, micro-lending programs and incentives to revitalize businesses in certain areas and consider tax incentives for initiatives providing social benefits.
- Strengthen the existing mixed-use neighbourhood in Gastown made up of unique heritage character and diverse commercial businesses, retail, tourism, restaurants, a vibrant creative economy and a residential live-work district.
- Continue to develop Victory Square as a focus area for commercial activity and education institutions, with continued encouragement of retail activities along main streets.
- Focus on economic revitalization in Chinatown, particularly in the retail centres along Pender and Keefer streets as outlined in the Chinatown Economic Revitalization Strategy (2010).
- 10.1.3 Support community-based initiatives that strengthen the local economy
 - Partner with community-based economic development organizations working to strengthen the local economy and build strong sustainable businesses.
 - Expand and validate market-selling in suitable and permanent premises to allow for safer survival vending according to changing needs and linked to future proposed neighbourhood retail centres.
 - Innovate and support opportunities for other market-selling opportunities for DTES residents, including local artists, arts, crafts, beadwork, local foods, flowers and busking in suitable retail areas (based on worldwide innovative best practice examples) in order to build the survival economy.
 - Enhance opportunities for local artists to sell their artwork on City and Park Board property.
 - Support and encourage local enterprise and micro-lending programs to help increase opportunities for growth of micro and small enterprises.
 - Continue to support business and community-based initiatives to develop green enterprises and broaden green business practices in support of the greenest City Action Plan.

10.2 Attract New Business

Attracting diverse new businesses to the DTES that are competitive but also a good neighbourhood fit is regarded as key to the future economic sustainability of the area. Ensuring new development or new business considers its potential location within the context of existing community assets is important in protecting critical community assets, supporting a strong sense of community, belonging and inclusion for vulnerable residents (particularly in the Community-Based Development Area). The ten-year-target is to facilitate a three to five percent growth in businesses, and to achieve a 50 percent reduction of vacant storefronts.





Policies

- 10.2.1 Work with VEC to introduce measures to reduce barriers to new business establishments (which are considered a good fit and needed in the neighbourhood) and support their integration into the social fabric of the neighbourhood.
 - Use retail strategies to attract suitable new enterprises, including tenant recruitment, marketing, activation of storefronts, enhancing tourism through events in historic areas, laneway and other public realm improvements.
 - Create locally-serving retail centres near the proposed library (720-730 East Hastings Street) and towards Ray-Cam Co-operative Centre (920 East Hastings Street). These areas will accommodate mixed-use development including industry (PDR – Production, Distribution and Repair) retail, fresh produce markets, affordable food outlets and community amenities serving local residents of all incomes (children, families, singles, seniors).
 - Prepare a development management 'tool kit' and/or checklist linked to the Communitybased Development Program component of the Social Impact Management Framework and Good Neighbour agreements (see Chapter 18.0 - Implementation) to facilitate new business integration.
 - Find ways to expedite business start-ups and assist new businesses to commence operations where they can align with components of the Social Impact Management Framework such as Good Neighbour Practices.

10.2.2 Review industrial land policies to ensure they remain attractive to business investment.

- Investigate ways to improve infrastructure and ensure an environment within which industry can remain competitive and sustainable in partnership with the BIAs, VEC and the industrial sector.
- Maximize opportunities in industrial lands for existing and new enterprise to support the Port and the regional economy.
- Investigate allowing limited new office uses for local needs in a portion of Railtown while respecting the integrity of the predominantly industrial zoned area (See Chapter 7.0 – Built).



10.2.3 Create opportunities for green enterprise, social enterprise and high tech business.

- Work with developers to allocate affordable space at appropriate grade and scale in suitable locations for important community assets and social enterprises (particularly in the Communitybased Development Area) that provide local services and local employment opportunities.
- Facilitate social and green enterprise start-ups with innovative funding opportunities (such as the City of Vancouver Social Innovation Fund) and facilitate necessary institutional supports.



• Support the establishment of community-based social enterprises and non-profit initiatives (for example: a Social Innovation and Technology Accelerator Centre) to create opportunities for social enterprise and an incubator environment for small business start-ups.

10.3 Enhance Local-Serving Retail

Local-serving retail (and services) in the DTES contribute to a sustainable local economy especially in the context of a growing mixed-income population over the next thirty years. The policies encourage culturally appropriate and accessible goods and services being easily available and in close proximity to all local residents. The ten-year-target is to attract at least two affordable grocers to serve local residents and continue to monitor the needs for additional retail and commercial businesses to meet local needs.

- 10.3.1 Ensure all residents, in particular low-income residents, have access to necessary affordable goods and services near where they live
 - Undertake an analysis of the retail and commercial needs of the low-income community to contribute to broader retail strategies and to ensure appropriate and adequate retail for people with low purchasing power.



- Facilitate the establishment of suitable and culturally appropriate affordable food and retail enterprises (e.g. restaurant, green grocer and produce markets) to areas of the neighbourhood where there are gaps in retail and amenities (for example; along sections of Hastings Street).
- Review the existing retail continuity policy and remove barriers to new enterprise, development and creativity in targeted areas of Strathcona, Chinatown and Hastings East, for those businesses aligning with components of the Social Management Framework such as Good Neighbour Practices.
- Investigate using city-owned space and/or privately owned sub-leased space for vulnerable critical community assets and social/micro/local-serving enterprise at stable, nominal rents.
- Investigate the utilization of revitalization tax supports, incentives and lease subsidy programs for new local-serving businesses wanting to establish themselves in the DTES and thereby increase the amount of community assets.
- Maintain and encourage fine-grained, small-scale commercial opportunities (for example, corner stores) in residential areas where demand exists and where their position may be secured with minimal impact on adjacent uses.
- 10.3.2 Formulate and implement retail strategies to attract new enterprise investment which is needed in the neighbourhood while achieving a good neighbourhood fit (see Chapter 18.0 'Implementation').
 - Assist and support existing retail areas (including Chinatown, Powell Street (Japantown) and Gastown) to have a vibrant mix of shops and services.
 - Facilitate revitalization of unique heritage retail centres according to community-based initiatives (for example: Powell Street (Japantown), Gastown and Strathcona) and implement

the Council approved Chinatown Economic Revitalization Action Plan in partnership with VEC and the BIAs.

- Implement place-making improvements in focus areas around the 'community hearts' and retail centres (such as street furniture, pedestrian lighting, signage, access improvements, traffic etc.) to meet local needs and priorities.
- Secure affordable local-serving retail and food outlets, encourage social enterprise development and guide new retail and restaurant investment
- Guide social service agencies to affordable space off or above the ground floor or closer to the residential areas they serve and to encourage local-serving retail at-grade.

10.4 Encourage Inclusive Local Employment

Creating employment in the local economy strengthens local business, improves purchasing power, entails a lower carbon footprint and creates community development. There are some residents who do not want work, only feel comfortable volunteering or participating in the informal economy or are unable to work and poverty is significant in the area. The unemployment rate is higher in DTES than across the city as a whole and these strategies seek to create opportunities for those who would choose to work. The ten-year-target is to facilitate a minimum 1,500 new jobs (to employ 50 percent of the estimated people currently unemployed). At a conservative growth estimate of five percent per annum beyond 10 years it is projected that employment could increase by a further 2,000 jobs to the year 2043.



Local resident vends flowers made possible by the Canadian Flowers for Food Society.

- 10.4.1 Create employment (especially low-barrier jobs) through inclusive, social impact hiring, and local employment opportunities.
 - Encourage development that connects housing construction and economic enterprises with job creation, job space, and services/training.
 - Encourage labour intensive local industry, light and service industry and the creative arts sector.
 - Foster a supportive environment for social and micro economic activity of residents to increase local self-employment opportunities.
 - Maintain industrial lands for industrial uses that contribute to local job creation.
- 10.4.2 Encourage employment supports for workers and support for those local businesses which hire workers with barriers to employment.
 - Support inclusive "social impact" local hiring policies, practices and organizations with an emphasis on assisting youth and Aboriginal communities as a priority.
 - Facilitate partnerships between local trainers, employment support organizations and the existing businesses in the area wanting to hire local residents.
 - Support the creation of retraining job programs for residents (particularly youth and Aboriginal community members) who have been out of employment.
- 10.4.3 Give support to existing community place-based approaches being undertaken by local residents and community organizations attempting to reduce barriers to economic sustainability.

- Encourage and support local, grassroots initiatives that are cultivating innovative partnerships between the community, local businesses and developers to leverage economic/employment opportunities, particularly for youth and Aboriginal residents.
- Recognize the role and contribution of volunteers in City-run programs and establishments in order to create appropriate and accredited volunteer programs to transfer skills and enable access to employment opportunities.

10.4.4 Build partnerships in training and skills development.

• Establish a working partnership between the BIAs (with member businesses), governments, non-profits and post-secondary education institutions to identify skills gaps, hiring needs/opportunities and skills training requirements.



Local resident vends at the DTES Street Market.

- Facilitate training programs, skills training and apprenticeships for local residents with access to appropriate financial support for those who wish to return to study.
- Encourage employment support programs, job readiness and mentorship partnership programs to prepare local residents seeking employment for the working environment.
- Partner with post-secondary institutions, BIAs and non-profits to carry out skills training and employment preparedness for adult earners wishing to access employment opportunities in green enterprise and high tech businesses.
- Work in partnership with resource centres and training organizations to strengthen artists' entrepreneurial capacity and skills.

QUICK-START ACTIONS

Retain local business

- Create a business directory for the DTES to enhance business-to-business networking.
- Investigate regulatory changes and building code modifications to accelerate small conversions and renovations of business premises (especially in older buildings that are costly to maintain) to allow business owners who wish to make physical improvements.
- Work with the four Business Improvement Associations to create a neighbourhood-wide business characteristics survey.

Attract new business

- Work with VEC and BIAs to attract suitable new enterprises with retail strategies, including: tenant recruitment, marketing, activation of storefronts, and laneway improvements.
- Support emerging enterprise clusters and hubs (for example, recycling, building deconstruction, digital and creative industries.

Enhance local-serving retail

- Attract suitable retail enterprises (e.g. green grocer and produce markets) to the eastern and western sections of Hastings Street.
- Use City-owned properties, affordable leases, and revitalization tax supports to provide affordable goods and services to the area.
- Undertake a study on vending alternatives and the establishment of neighbourhood market-selling facilities

Encourage inclusive local employment

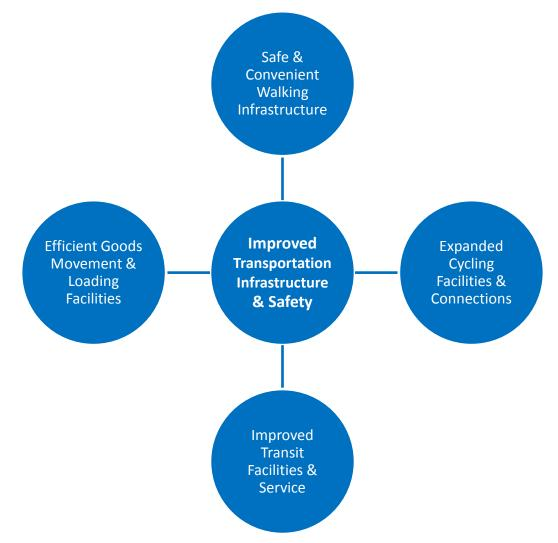
• Support a permanent location for the DTES Street Market for safer survival vending, and opportunities for sale of locally-produced arts and crafts.

11.0 Transportation

Introduction

The transportation network, which includes sidewalks, bikeways and greenways, transit routes, major and local streets, and laneways, is an essential component of our communities, the city, and the region. Enhancing sustainable transportation choices will allow us to address the challenge of continued growth without increased road space.

The City is responsible for building and maintaining our roads, sidewalks and public spaces, as well as managing how our streets are used. By working with external agencies, such as TransLink, the City provides an integrated transportation system. Providing and supporting a range of transportation options with vibrant and attractive streetscapes and public spaces in the Downtown Eastside (DTES) will continue to promote walking, cycling and transit, make efficient use of the road network, and support the local economy. This will make it easier, safer and more comfortable for people of all ages and abilities to get around the community, the city, and the region.



City-wide Context and Policies

The City recently approved the Transportation 2040 Plan (2012), which sets out ambitious targets for sustainable transportation and improved safety in Vancouver. The following are the key principles from Transportation 2040:

- Make walking safe, convenient and delightful. Ensure streets and sidewalks support a vibrant public life that encourages a walking culture, healthy lifestyles, and social connectedness.
- Make cycling safe, convenient, and comfortable for people of all ages and abilities. Prioritize connections to important destinations like schools, community centres, transit stations, and shopping areas.
- Support transit improvements to increase capacity and ensure service that is fast, frequent, reliable, fully accessible, and comfortable.
- Support the efficient movement and delivery of goods and services, while reducing negative impacts to the community and the environment.
- Manage the road network efficiently to improve safety, minimize congestion, and support a gradual reduction in car dependence. Make it easier to drive less. Accelerate the shift to low-carbon vehicles and car-share alternatives.
- Support shorter trips and sustainable transportation choices by creating compact, walkable, transitoriented neighbourhoods.

Transportation 2040 also established that the City's transportation decisions will generally reflect a "hierarchy of modes" for moving people, as prioritized below:

- 1. Walking
- 2. Cycling
- 3. Transit
- 4. Taxi / Commercial Transit / Shared Vehicles
- 5. Private Automobiles

The DTES is a walkable neighbourhood with a transportation network that provides a range of options for getting around within the neighbourhood and for connecting with the rest of Vancouver, as well as for the efficient movement of goods. For example, 65 percent of residents walk, bike or take transit to work (compared to



Pedestrian friendly commercial street

41 percent city-wide), whereas only 33 percent of residents drive to work (compared to 58 percent citywide). The neighbourhoods are connected by six major streets: Powell, Cordova, Hastings, Prior/Venables, Main, and Clark Drive. High traffic volumes along these streets pose barriers for walking

and cycling. There are several bike routes within the DTES, including the Adanac Bikeway, which is one of the busiest

and oldest in the City and provides a key connection to neighbouring communities. In general, the DTES is relatively well served by transit; however, affordability and safety of transit can be a concern for lowincome residents. The proximity of the Port to the DTES is also an important feature of the community and presents economic opportunities, as well as transportation and livability challenges for the neighbourhood. Working to improve walking and cycling connections over the rail tracks can help to connect the community both within and to adjacent neighbourhoods.

Local Area Directions

Various strategic policy directions to improve transportation amenities and safety are described below (see Map 11.1 and Map 11.2).



Map 11.1 Walking and cycling improvements

11.1 Walking

Pedestrian mobility is an important priority for the DTES Community, both as an active mode of transportation and as an affordable one. Concerns about walking safety and accessibility have been highlighted in various studies specific to the area and some of the highest pedestrian collision locations in Vancouver are located within the DTES. Recent changes to Hastings Street, such as reducing the speed

limit to 30 kilometres per hour, installation of countdown timers for pedestrians, and adding a mid-block crosswalk between Main Street and Columbia Street, are aimed at improving safety for people on foot. Focusing enforcement on unsafe behaviours, such as speeding, reckless driving and cycling, and failing to yield to people crossing the street in marked and unmarked crosswalks, is a high priority. Enhancing the comfort and safety of the streets throughout the neighbourhood can help to encourage walking. Potential connections to the waterfront and across the railway will help to improve the connectivity throughout the community.



Safety improvements along Hastings St, including a new 30 km/hr zone

Policies

Make walking safe, convenient and delightful, and ensure streets and sidewalks support a vibrant public life that encourages a walking culture, healthy lifestyles, and social connectedness.

- 11.1.1 Enhance streetscape and sidewalks along commercial streets, including at key intersections with bikeways/greenways. This may include wider sidewalks, new benches, lighting, landscaping, street trees, wayfinding, etc.
- 11.1.2 Explore enhancements to walking safety and comfort at intersection crossings on major streets, such as Hastings Street at Carrall Street, Main Street, Gore Avenue, and Jackson Street; Pender Street at Main Street and Abbott Street; and Venables Street at Vernon Street.
- 11.1.3 Explore improvements to walking safety, accessibility and comfort particularly along Hastings, Cordova, and Powell Streets with improvements such as wider sidewalks, adequate buffers from traffic, curb bulges, wider crossings and countdown timers.
- 11.1.4 Implement targeted public realm treatments on commercial streets, including Hastings, Main, Water, and Powell Street (Japantown).
- 11.1.5 Encourage the installation of and access to public washroom facilities to support accessibility throughout the community.
- 11.1.6 Improve public access, walkability and legibility of the Canadian Pacific Railway (CPR) right-of-way.
- 11.1.7 Connect adjacent and future neighbourhoods with the Port through walking and cycling routes or greenways, special places, and civic features.
- 11.1.8 Improve wayfinding, particularly along walking and cycling routes and commercial streets.

11.2 Cycling

Cycling provides a low-cost, healthy, and sustainable transportation option to the residents of the DTES, especially considering the close proximity to the downtown core. The Adanac Bikeway is one of the

busiest bike routes in the city and has recently undergone upgrades to make it safer and more comfortable for people of all ages and abilities. Providing additional east-west cycling routes will help provide alternate options to the Adanac Bikeway. New north-south bike routes will help improve connections to the waterfront, False Creek and, in the future, the updated Great Northern Way Campus. Routes should be designed to accommodate people of all ages and abilities and to reduce conflicts between road users. This may include separated bike lanes on high-volume routes.

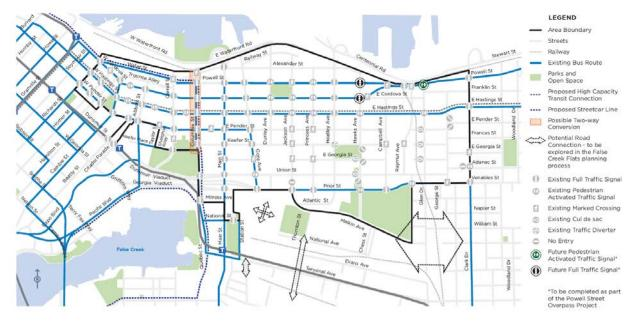


Improvements to the Adanac Bikeway

Policies

Make cycling safe, convenient, and comfortable for people of all ages and abilities. Prioritize connections to important destinations like schools, community centres, transit stations, and shopping areas.

- 11.2.1 Explore potential new walking and cycling routes on Charles Street, Prior Street, Keefer Street, Alexander Street, Water Street, Cambie Street, Gore Avenue, Princess Avenue, and Glen Drive. Support upgrades as opportunities arise through street reconstruction projects.
- 11.2.2 Consider new pedestrian and cyclist overpass connections over the rail tracks at Pender, Keefer, and East Georgia Streets.
- 11.2.3 Pursue improved walking and cycling connections over rail tracks at Pender Street, Keefer Street, and East Georgia Street as well as the foot of Carrall Street and Main Street to the seawall. This could include opportunities to create a new walking and cycling bridge at the north foot of Carrall Street to CRAB Park and improve access over the existing bridge.
- 11.2.4 Enhance existing walking and cycling routes including Keefer, Union, Heatley, and Quebec Streets.
- 11.2.5 Support public bike-share implementation and installation where possible.
- 11.2.6 Improve safety and comfort among all road users on high-volume bike routes such as Union/Adanac.
- 11.2.7 Improve cycling connections to rapid transit and other key destinations.
- **11.2.8** Support improved cycling infrastructure with end-of-trip facilities, bike racks, bike corrals and other supportive measures.



Map 11.2 Transit and road network improvements

11.3 Transit

The DTES is served by several bus routes and transit ridership in the community is high. The community is also accessible by SkyTrain and regional bus service. Future highcapacity transit along Hastings Street as well as the restoration of the streetcar routes could help to further improve transit connections in the DTES. Despite the availability of transit in the DTES, the cost of transit fares has been identified as a barrier to accessing transit for many residents. Safety and comfort around bus stops has also been identified as a concern for the community.



Transit along Pender St

Policies

Support transit improvements to increase capacity and ensure service that is fast, frequent, reliable, fully accessible, and comfortable.

- 11.3.1 Improve passenger waiting areas where possible with better sidewalks, seating, shelters, lighting, signage, and landscaping.
- 11.3.2 Support potential streetcar routes along Expo/Pacific Boulevard, Columbia Street, and the eastwest couplet on Cordova Street and Water Street.
- 11.3.3 Support a review of affordable transit options.
- 11.3.4 Work with Translink and Coast Mountain Bus Company to maintain and enhance a well-defined transit network with better linkages to rapid transit downtown and other areas of the city:
 - Support a comprehensive review of the downtown local bus services.
 - Support future high-capacity transit along Hastings Street

11.4 Goods Movement and Loading

The port adjacent to the DTES is linked by a north/south rail corridor and provides a significant asset and opportunity for the community. Mitigating the negative impacts of the movement of goods to the port may come through future improvements and road/rail separation.



Policies

Port of Vancouver and rail corridor

Support the efficient movement and delivery of goods and services, while reducing negative impacts to the community and the environment.

- 11.4.1 Support potential Port and rail improvements, including future road/rail separation where feasible.
- 11.4.2 While maintaining delivery and servicing needs, explore reducing the number of truck routes in the Downtown Eastside Oppenheimer District.

11.5 Motor Vehicles

Several key arterial routes run through the Downtown Eastside to connect to the downtown core and the wider greater Vancouver region, resulting in high vehicle volumes through the neighbourhood.

Policies

Manage the road network efficiently to improve safety, minimize congestion, and support a gradual reduction in car dependence. Make it easier to drive less. Accelerate the shift to low-carbon vehicles and car-share alternatives.

- 11.5.1 Implement measures to improve pedestrian safety and comfort including crossing opportunities and potential traffic calming elements on Hastings, Powell, Cordova, and Prior/Venables Streets.
- 11.5.2 Continue to explore opportunities for new east-west arterial road connections over the rail corridor including along Malkin Avenue or other alignments and review arterial road network requirements for streets such as Prior Street.
- 11.5.3 Explore opportunities to expand the road network within the Eastern Core area.
- 11.5.4 Continue to explore opportunities regarding the potential removal of the viaducts to improve neighbourhood liveability.

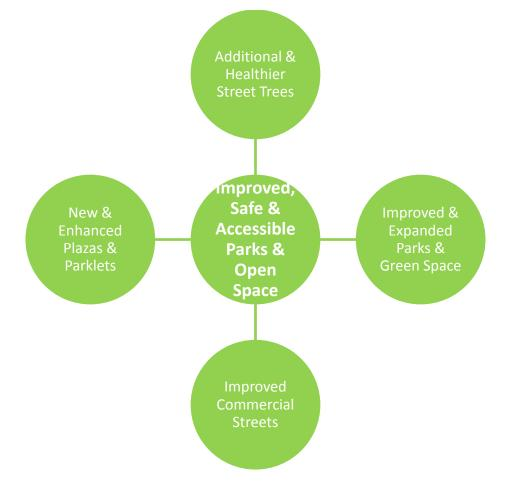
12.0 Parks, Open Space and Greening

Introduction

Vancouver's identity and reputation as one of the world's most livable cities, is strongly tied to its natural beauty. Whether it is our parks, community gardens, waterfront walkways, vibrant commercial streets, plazas, or that favourite bench, these spaces contribute to our sense of community by providing places for recreation and play, gathering and socializing, and connecting with nature. As the Downtown Eastside (DTES) grows and evolves over the next 30 years, maintaining, improving and expanding our parks and open spaces, as well as ensuring they are easily accessible to everyone, will become increasingly important.



Dr. Sun Yat-Sen Classical Chinese Garden in Chinatown



City-wide Context and Policies

The City is committed to ensuring that everyone has equal opportunity to enjoy our parks, open spaces and greenways. One of Vancouver's key policies in this regard, is the Greenest City 2020 Action Plan. Targets related to parks and open spaces in this plan include: ensuring everyone is within a five-minute walk of a park, greenway, or other natural space; and planting 150,000 new trees by 2020.



CRAB Park at Portside



Map 12.1 Parks, open space, and greening

Local Area Directions

12.1 Parks and Green Spaces

The DTES has a diversity of parks and green spaces, ranging from linear neighbourhood parks to the vibrant urban plazas. In addition, there are a number of parks and open spaces immediately adjacent to the neighbourhood including CRAB Park at Portside, the area's only waterfront beach park. These special places contribute greatly to the DTES's distinctive character. Green space is highly valued by residents and helps maintain livability in a high density community.

Fortunately, access to a park, greenway, or natural space is within a five-minute walk from almost everywhere within the DTES, with the exception of some parts of the largely industrial north-east section. DTES parks are generally in good condition as many, such as Oppenheimer Park, have been recently upgraded. Nevertheless, some park infrastructure is aging and in need of improvement. There are also opportunities for some of these spaces to be expanded, or improved with additional amenities, to better meet the needs of residents.

Policies

- 12.1.1 Enhance existing parks, green and open spaces, and natural areas to improve the quality, diversity and inclusiveness of spaces.
- 12.1.2 Expand neighbourhood green and open space, as opportunities arise, to ensure greater access to nature and parks space.
- 12.1.3 Pursue opportunities to create new public spaces accessible to everyone, such as parks, green and open spaces, as part of new developments particularly in areas with the greatest need, e.g. northeast section.
- 12.1.4 Support urban ecological systems, wildlife habitat, stormwater management, urban agriculture, and opportunities for connections with nature.



Beehive in Strathcona



Oppenheimer Park



Victory Square

12.2 Commercial Streets

Commercial street sidewalks, especially in the historic areas, are busy, vibrant places, and support commerce meeting the street, including patios and store displays. There are opportunities to improve the public realm along these streets to enhance and celebrate their distinctive character, improve walkability, and provide more opportunities for gathering.

- 12.2.1 Enhance the public realm on commercial streets to improve walkability and vibrancy, create gathering spaces, and support commerce and community use.
- 12.2.2 Reinforce and recognize the distinct identity of historic areas through streetscape treatments, design elements, and street furniture.
- 12.2.3 Enhance intersections on current/proposed active transportation corridors with bulges, seating, pedestrian-level lighting, bike parking, public art, wayfinding, washrooms, drinking fountains, and landscaping.



'Snapshots of History' by Cheng Shu Ren **on** Columbia St in Chinatown

12.3 Plazas and Parklets

The DTES has a wide range of hard-surface plazas, courtyards, squares, and gathering spaces—of varying quality—with seating and other elements. These open spaces contribute to a vibrant public life and foster a sense of place by providing opportunities for community events, displays, performances, and other programming. Public spaces create a sense of community by enabling people to meet, socialize, and linger. They are especially important in neighbourhoods where people live in small homes with limited private gathering space, or private outdoor space, and that they remain accessible to all people.

The Carrall Street Greenway is a significant public realm, investment in the DTES. It aims to join north False Creek with the Burrard Inlet and ultimately completes the seawall loop around the Downtown and Stanley Park, connecting several DTES neighbourhoods. The greenway links a series of parks, plazas and historic sites in the DTES, including those in Gastown and Chinatown. As an important active transportation connection for people of all ages and abilities, the Carrall Street greenway is often busy with people on foot, bicycles, skateboards, scooters, and other mobility aids. It also plays a key economic role to stimulate revitalization by providing a flexible space for a variety of uses and community programming to meet the needs of all people who live, work, and shop in the diverse DTES neighbourhoods.

As part of the VIVA Vancouver program, vibrant public spaces have been created throughout the city by reallocating parking spaces into parklets for people to sit, relax, and enjoy the city. These public spaces are open to everyone to enjoy. They can provide extra walking space where sidewalks are narrow or congested, and typically include seating, landscaping, bike parking, and other amenities.

Temporary social activities on Abbott St

- 12.3.1 Create new gathering spaces, such as parklets, by reallocating road and laneway space on a seasonal basis or permanent basis. On commercial streets, work with Business Improvement Associations and business owners, to prioritize potential locations, and on other streets work with community groups and residents associations.
- 12.3.2 Improve signage and enhance the distinct identity of the historic area's laneways as inviting pedestrian spaces, e.g. Market Alley, Shanghai and Suzhou Alley, Trounce Alley, and Blood Alley.
- 12.3.3 Improve existing and explore new opportunities for community access and programming in plazas, squares, and gathering spaces, including the Canadian Pacific Railway right-of-way, Dr. Sun Yat-Sen Courtyard, Carrall Street Greenway, and Blood Alley Square.
- 12.3.4 Encourage community stewardship and programming of plazas and green spaces, e.g. Carrall Street Greenway, Blood Alley Square, and Pigeon Park.
- 12.3.5 Ensure plazas and gathering spaces have infrastructure, (e.g. water, power, lighting, grey water disposal, and storage) to support community programming, and stewardship for all types of community events.

Seating in Dr. Sun Yat-Sen Garden



12.4 Street trees

The green, leafy residential streets contribute greatly to the DTES's distinctive character, with an important element being the mature street tree canopy in Strathcona. Street trees also enhance pedestrian comfort on major streets by providing a buffer from motor vehicles and a sense of enclosure. Though some areas in the DTES have a robust tree canopy, there are significant gaps where the sidewalks are narrow, along parts of the commercial streets, and in other locations. Ailing street trees will have to be replaced throughout the DTES over time.



Strathcona Linear Park

Policies

- 12.4.1 Maintain and enhance the street tree canopy by adding street trees, selecting species that do not negatively impact the streetscape, street surface and underground infrastructure, focusing on the following priority areas:
 - Gaps where trees have been removed and not yet replaced,
 - Residential streets with lower tree densities,
 - Major streets with lower tree densities. In historic areas, trees species should be selected to reflect and complement the historic character and not obscure buildings when mature.
- 12.4.2 Undertake a review and replacement program for street trees in the Downtown Eastside.
- 12.4.3 Work with the community to identify locations and stewardship opportunities for food tree plantings.
- 12.4.4 In residential areas, ensure that neighbourhood character is maintained through the planting of and/or replacement of street trees that help preserve/restore the tree canopy.

QUICK-START ACTIONS

- Convert over-paved or under-used areas into mini-parks or plazas where possible.
- Review existing street trees to fill gaps and replace ailing trees, and prioritize planting new trees in areas with few or no existing street trees.
- Rehabilitate Blood Alley Square/Trounce Alley in conjunction with adjacent development.
- Pursue public access to the Canadian Pacific Railway right-of-way to enhance walkability and public amenity.

13.0 Heritage

Introduction

The Downtown Eastside (DTES) is where Vancouver first grew and has a long and rich First Nations' history. This is also where many immigrants made their first home in Western Canada. The area contains many heritage resources including buildings, monuments, and places of historical and cultural significance. These physical and spiritual sites should be preserved and celebrated to educate all Vancouver residents about their significance and to maintain the area character and uniqueness.

The heritage resources in the DTES are affected by numerous challenges including the lack of understanding of their value and the need to identify and protect them. In addition, the neighbourhood is experiencing increased development activities, making conservation of heritage resources even more relevant, while working within constraints of limited funding to achieve this.

In meeting these challenges, it is important to seek partnership with other agencies, groups and senior government. It will also require ongoing support for the Heritage Conservation Program and its incentive programs, as presented by four Local Area directions with associated policies to be implemented (see diagram below).



City-wide Context and Policies

The DTES has very diverse and culturally rich communities. Some of its areas, like Gastown and Chinatown, have been recognized at the municipal and national level for their heritage value and significance, with policies in place for their heritage conservation and management. Other areas, like Powell Street (Japantown), Strathcona, historic alleys, (together with characteristic "H" frame utility poles), areaways, or significant heritage themes like Aboriginal traditions, are emerging as City cultural and heritage assets requiring new heritage policies to be developed. In addition, many of the area's heritage values are intangible in nature, like spiritual and values of traditions, which need to be further identified, evaluated and protected.

There are currently approximately 500 DTES buildings listed on the Vancouver Heritage Register (VHR), accounting for nearly 20 percent of all registered heritage buildings citywide (see Map 13.1). The Register which identifies a number of heritage sites throughout the city does not necessarily include all historic resources, nor does it address important intangible values. Because of that, the VHR would need to be updated and upgraded to become a more relevant and inclusive document.

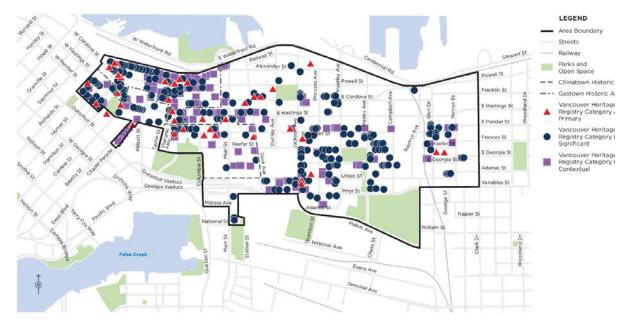


Oppenheimer Park and Powell Street (Japantown)



Society buildings in Chinatown

The Heritage Building Rehabilitation Program and Heritage Façade Rehabilitation Program provide some incentives for heritage conservation but they are geographically limited to Gastown, Chinatown, Victory Square and Hastings Street Corridor. These programs could be adapted to assist owners throughout the DTES in their efforts to conserve heritage's tangible and intangible values.



Map 13.1 Vancouver Heritage Register sites

Local Area Directions

13.1 Better Public Heritage Awareness

Build public awareness of the history, and rich physical, social and cultural heritage of the DTES.

Policies

- 13.1.1 Identify, preserve and improve places with social and cultural meaning to the community, such as CRAB Park, Gastown, Pigeon Park, Oppenheimer Park, Powell Street (Japantown), Chinatown, Strathcona, historic laneways and alleys.
- 13.1.2 Recognize and support community efforts to acknowledge the social heritage of the area, like the labour movement, the low-income community, the historic role of faith-based organizations, as well as the manufacturing heritage legacy of the industrial and mixed-use areas of the DTES.
- 13.1.3 Celebrate and support activities, practices and events of all cultural communities with heritage roots in the DTES.
- 13.1.4 Celebrate significant historical events and community traditions to raise awareness of less tangible heritage value in the communities and neighbourhoods.

13.2 Support Community Heritage Initiatives

Each of the DTES subareas has a unique heritage. Chinatown is the historic heart of Vancouver's Chinese-Canadian community. In 2011, a section of Chinatown (HA-1) was formally recognized as a National Historic Site of Canada. This area and its existing heritage urban fabric should be preserved. In Chinatown South, (HA-1A) Council endorses additional height for the purposes of supporting innovative heritage approach, cultural, affordable and social housing projects.

The Oppenheimer area was home to the Coast Salish people before they were dislocated by the establishment of a working town, which brought many immigrant workers to the area. Support should be given to Aboriginal community to identify and conserve its tangible and intangible heritage in this area.

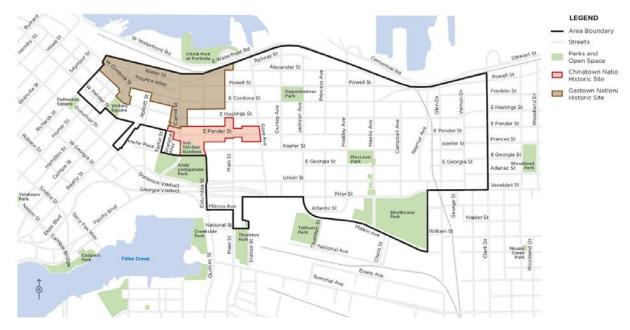


Maikawa Building

By early 1920, most of the Japanese-Canadian residents lived in or within walking distance of Powell Street (Japantown). Recent heritage rehabilitation of the Vancouver Japanese Language School and Japanese Hall is a step forward in preserving the cultural legacy of the Japanese-Canadian community.

Gastown, another National Historic Site of Canada, is the area where commerce first started for Vancouver. It has recently witnessed a number of rehabilitated historic buildings. There is strong interest to maintain its important heritage inventory and heritage character.

Policies



Map 13.2 National Historic Sites

- 13.2.1 Support preservation and rehabilitation of the Chinatown Benevolent Society heritage buildings as cultural anchors for the community.
- 13.2.2 Support Chinatown community efforts to explore potential international recognition of its heritage values, such as the United Nations Educational, Scientific and Cultural Organization (UNESCO) Heritage Site listing. Support the Aboriginal community based initiative to explore the opportunities of developing the "Salish Sea Civilization"

concept, honouring the legacy of the First Nations.

13.2.3 Increase awareness of the *Historical and Cultural Review* - *Powell Street (Japantown)* report outcomes, support the community's efforts to recognize the area for its heritage significance, and develop adequate planning policies and programs to protect its values.



Oppenheimer Park



Japanese Language School and Hall

13.3 Broader Heritage Values

DTES, as a starting place for Vancouver, was originally home to the Coast Salish people. Through the course of city's history and its evolution, the DTES became a place of a variety of people, values and activities. These activities were usually reflected by building types and associated uses. Although some of original uses have changed, many of them like the manufacturing heritage legacy, still lives on. Places for artists and artisans often include the manufacturing component.

Through community discussions, it was noted that the public is sometimes lacking an awareness of some community heritage values, in particular the nonphysical ones (e.g. social ideas and themes, or culture traditions). The Vancouver Heritage Register needs to be updated to reflect and capture these less tangible moments.



Skwachays Lodge

Policies

13.3.1 Update the Vancouver Heritage Register to reflect broader heritage values, e.g., social movements, significant street events, traditions, public places and historic areas (such as Powell Street (Japantown), and other building sites and places of heritage value which are currently not on the heritage register.

13.4 Enhanced Tools and Partnerships

Protect heritage resources by enhancing planning tools and incentives. Seek ways to integrate Heritage Conservation Program with other City objectives and initiatives to achieve multiple planning goals. The use of heritage incentives to rehabilitate heritage buildings providing social /affordable housing, cultural or other compatible city-prioritized uses, is an example of integrated heritage incentive application.

Seek opportunities for strategic partnerships with non-government agencies, and with senior government for support to meet heritage conservation objectives, in particular for nationally designated historic areas.

- 13.4.1 Extend the Heritage Building Rehabilitation Program (HBRP) and Heritage Façade Rehabilitation Program (HFRP), and expand the programs to include Powell Street (Japantown).
- 13.4.2 Review incentive and support programs to introduce innovative heritage conservation strategies and conservation tools (e.g. zoning tools, disincentives to demolish heritage designated sites).
- 13.4.3 Enhance social housing proposals by applying heritage incentive programs to rehabilitate heritage buildings, in particular SROs and the Chinese Benevolent Society buildings.
- 13.4.4 Integrate the Heritage Building Rehabilitation Program and Heritage Façade Rehabilitation
 Program with other initiatives, such as the SRO improvement strategy, and social enterprise
 creation, in order to support local serving retail needs and job creation opportunities (see Chapter
 9.0 Housing and Chapter 10.0 Local Economy).

13.4.5 Ensure Heritage conservation takes into consideration potential social impacts and the Social Impact Management Framework (see Chapter 18.0 - Implementation).

QUICK-START ACTIONS

- Support community efforts to recognize Aboriginal heritage and the Salish Sea Civilization concept
- Support community initiatives raised and noted in the Historical and Cultural Review Powell Street (Japantown) document, such as raising the stature of the Japanese-Canadian heritage, applying for designation of the Vancouver Japanese Language School and Hall site as a National Historic Site of Canada, and preparing a Statement of Significance for the Powell Street (Japantown) area and its character buildings.
- Initiate the work on updating the Vancouver Heritage Register.
- Create a framework and business plan for a Chinatown Society Building Grants Program.
- Implement the Council approved "Chinatown Neighbourhood Plan and Economic Revitalization Strategy" in the context of heritage.

14.0 Arts and Culture

Introduction

Arts and culture can play an important role in contributing to the quality of life as well as the social and economic vitality of cities. For an individual, the arts can stimulate, inspire and entertain. At the neighbourhood level, strong creative communities contribute to positive change in local economies, social environments, social justice, neighbourhood character and demographics. The Downtown Eastside (DTES) is home to one of the highest per capita concentrations of artists in Vancouver and a plethora of arts and culture nonprofit organizations and businesses. The DTES also hosts a number of arts and cultural events and festivals throughout the year including but not limited to Aboriginal Day celebrations, the Powell Street Festival, the Vancouver Chinatown Spring Festival and Parade and the Heart of the City Festival.



'Belonging Action', by Melanie Schambach



City-wide Context and Policies

Culture Plan (2008, Strategic Directions 2013)

The central vision of the 2008 Culture Plan is to promote and enhance the culture and creative diversity of the City of Vancouver to the benefit of our citizens, our creative community, and our visitors. The plan builds upon Vancouver's diverse and plentiful artistic and entertainment offerings to create a new dynamism and pride in Vancouver's cultural life.

In 2013, City Council received *Vancouver's Culture Plan: Strategic Directions - the Next Five Years*. Key objectives articulated in the *Directions* include increasing participation and engagement in arts and culture, integrating arts and culture in community plans and entering into partnerships to retain, enhance and develop affordable, sustainable spaces.

Cultural Facilities Priorities Plan (2008)

The Cultural Facilities Plan works to enable the sustainable creation and operation of cultural spaces through partnerships, resources (including the Cultural Infrastructure grant Program) and capacity

building. The Cultural Facilities Plan is evolving towards a stronger partnership model for advancing Vancouver's cultural facility ecology. Long-term goals include: empowering the private sector and arts and cultural community in the development and operation of cultural spaces; using City investment to leverage additional resources for the purpose of developing and operating cultural facilities; securing key cultural assets in the public domain through ownership by non-profits, foundations and other agencies; and optimizing existing civic assets.

Vancouver Chinese Cultural Centre

Public Art Program

The Public Art Program aims to engage residents and visitors through a stimulating program of public art throughout the city. Contemporary art is incorporated into city planning and development through civic and community art initiatives, required private-development artist commissions, temporary projects and donations. The Program offers a range of opportunities and mentors less experienced artists, supporting excellence in public art of many kinds, in new and traditional media, and through award-winning commissions and artist collaborations.

Arts have been interwoven into the Downtown Eastside's culture since time immemorial. We have professional artists, emerging artists, community artists, student artists and lovers of the arts. We have poets, musicians, actors, dancers and a folk orchestra. We have theatres and theatre companies, art galleries, contemporary and traditional dancers, musicians, film makers, writers, visual artists, festivals, community choirs, a music academy, performing arts programs, and a university School for the Contemporary Arts...murals, Aboriginal and Chinese drummers, Flamenco artists, Pow Wow and West Coast dance.

--adapted from Savannah Walling's (Vancouver Moving Theatre) words in the $10^{\rm th}$ Annual DTES Heart of the City Festival Program Guide.

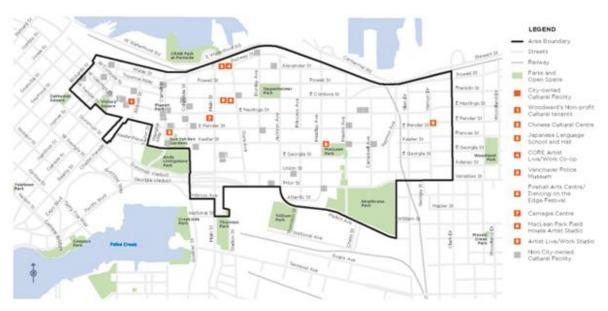
Local Area Directions

There is an active and vibrant arts and culture community in the DTES, one that reflects the area's rich cultural heritage from First Nations peoples through successive immigrations from around the world. The arts empower people and community. They give voice to individual and collective dreams, build bridges across groups and interests within the DTES community and generate appreciation, empathy and collaboration with the larger city. The work of artists, cultural groups and businesses is a fundamental underpinning to the social and economic well-being of the neighbourhood. However some organizations and artists struggle with access to limited resources and opportunities



Dr. Sun Yat-Sen Classical Chinese Garden courtyard mosaic art tile by Jane Cameron

to present their products, programs and services. Re-development of existing buildings and rising costs are affecting the supply and affordability of cultural spaces. Many of the existing spaces lack key safety and suitability for effective artistic and cultural production and presentation. All of which, limits growth in the neighbourhood and it's creative sector. The plan seeks to support a vibrant and sustainable creative sector including opportunities for low income artists.



Map 14.1 Arts and cultural assets

14.1 Arts and Cultural Facilities

Arts and cultural spaces are vital to every community. They serve residents, attract tourists, enable business development and enhance the quality of life. Artists, cultural workers and creative commercial businesses contribute to our local economy. The spaces in which creative work is undertaken also enable

connections and opportunities for people to learn, share, and participate in their community and city. Cultural spaces or facilities include discipline specific venues such as theatres as well as multiuse flexible spaces such as outdoor event areas. At the neighbourhood level, all communities seek access to multi-use, flexible, affordable and accessible spaces for creation, production and presentation of arts and culture.

Further to this, a community such as the DTES with its rich ecology of artists and arts and cultural organizations, may seek more specific arts and culture spaces. These spaces may be large (e.g. Firehall Arts Centre) or small (e.g. Centre A), and may serve the city and the entire region beyond the neighbourhood audiences. In the DTES, the existing inventory of cultural spaces includes: artists' studios, artist-run centres, commercial galleries, performing arts venues, cultural centres, and community centres with arts and cultural programming.

Firehall Arts Centre

Some examples of existing arts and cultural facilities in the DTES include:

- Artist studios and rehearsal/production spaces
- Chinese Cultural Centre (multifunctional space)
- Gallery Gachet (creation, production, presentation space)
- Goldcorp Centre for the Arts at SFU Woodward's (creation/production/presentation space)
- Firehall Arts Centre (creation, production, presentation space)Russian Hall (multifunctional space)Office spaces for various non-profit cultural organizations

221A Artist Run Centre (creation/production/presentation space)As a general statement of principles with regards to developing arts and cultural facilities, it is critical to ensure that the cultural space to be upgraded or created addresses a real gap in cultural infrastructure through an analysis of demand, existing supply, and evolving priorities and practices in the arts and cultural community. Any investment in cultural space must also address issues of sustainability including affordability, suitability and tenure (i.e. securing the asset for the longest period possible), and the long-term operational viability of the cultural space.

- 14.1.1 Stabilize existing key cultural spaces (City-owned or non-City owned) through appropriate (re)investment and (re)capitalization in the physical asset.
- 14.1.2 Preserve and secure key cultural spaces in the public domain through ownership by non-profits, foundations, government or other agencies.
- 14.1.3 Retain, enhance or create flexible, multi-use and accessible neighbourhood cultural spaces including non-profit office spaces, indoor/outdoor event spaces, artist studios and rehearsal spaces.

- 14.1.4 Encourage the development of creative commercial neighbourhood spaces, e.g. small cinemas, galleries, bookstores.
- 14.1.5 Enable the development of affordable and accessible community cultural spaces in both privatelyand publicly-owned facilities.
- 14.1.6 Respond to new and evolving needs of the arts and culture community and neighbourhood, including creative commercial manufacturers and suppliers to artists and cultural organizations, as identified through culture-based workshops to seek high-level direction for neighbourhood-specific targets for arts and cultural facilities.

14.2 Co-locating Cultural and Community Space

The purposeful co-location of cultural and community groups is an opportunity that can realize improvements in the economic viability of organizations and service delivery. Finding the right groups with shared values and interest in collaborative work, in addition to sharing space and possible services, is essential to a successful co-location project. Where possible, cultural space should be considered as part of co-location options in a neighbourhood. However, it is understood that some cultural spaces will not be suitable for co-location and that any endeavour to co-locate and develop shared space will require additional resources and time to realize.



Skwachàys Residence and Healing Lodge, and Urban Aboriginal Fair trade Art Gallery | Artists: Knut Whee Mul Uck (Francis Horne Sr.) Simon Daniel James, Ian Reid, Vincent Farleigh

Policies

14.2.1 Pursue opportunities for arts and culture groups and services to be co-located in shared spaces where appropriate.

14.3 Art in Public Places

The DTES is home to a diverse range of public art. This includes examples of commissioned works by internationally recognized neighbourhood-based artists as well as community-inspired and engaged murals and mosaics that reflect the neighbourhood's history and diverse communities. In addition to permanent installations, public art has also been manifested in temporary installations and events.

Policies

14.3.1 Encourage opportunities for public art to engage with and reflect the neighbourhood, and wherever possible, involve neighbourhood-based artists.



Russian Hall, mural by Richard Tetrault

15.0 Energy and Climate Change

Introduction

Climate change has been called one of the greatest threats in history to human health, the economy, and the environment. Scientists anticipate that the changes Vancouver will experience include an increased frequency and intensity of rain and wind storms; hotter, drier summers; and flooding from sea level rise. The extent of climate change we experience can be limited by concerted global effort to decrease causal activities such as consuming energy in the heating and cooling of our homes, burning fuel to power vehicles and industrial processes that produce consumer goods, discarding large volumes of waste into landfills that produce methane, and much more. It is also important to start adapting to climate change—taking action to prepare for the impacts of more rain and storms or taking advantage of the opportunities.

In Vancouver, we value the beauty of our natural setting, and rely on the prosperity that has been created from our abundant natural resources. We want an environment that is healthy, homes that are safe, and jobs that are rewarding and secure.

But, while we live in what is widely recognized as one of the most livable cities in the world, our ecological footprint is currently three times larger than the earth can sustain. The decisions we make about how our communities grow, how we move around the city and within our community, what we buy, and how we deal with our waste means that we currently use far more than our share of the Earth's resources.



City-wide Context and Policies

Vancouver has the goal of being the greenest city in the world by 2020. This includes aspirations to reduce dependence on fossil fuels and lead the world in green building design and construction. The Greenest City 2020 Action Plan is a bold initiative that is addressing Vancouver's environmental challenges, focusing on the following three overarching areas while undertaking strategies to adapt to the changing climate: reducing carbon, reducing waste, and supporting healthy ecosystems.

Local Area Directions

By implementing green building design, greenhouse gas (GHG) emissions associated with population growth can be offset. The Downtown Eastside's (DTES) current emissions levels could be maintained despite population increases through complete communities, connectivity to a neighbourhood energy system (NES), building retrofits, as well as incorporating passive design to increase comfort and building energy performance. This will put the city on the path to sustainability, and helping us reach our goal to be the greenest city in the world by 2020.

15.1 Neighbourhood Energy

Mixed-use compact communities, such as the DTES, provide an ideal context for neighbourhood energy systems as peak energy demand for businesses and residences tend to occur at different times of day, helping to maximize energy system efficiency. DTES neighbourhoods are well-connected by an extensive transit network, with walking and cycling as convenient ways for residents to get around to the local shops, services, and amenities.

Providing heating and hot water to buildings is one of the highest contributors to Vancouver's GHG emissions. To reduce some of this impact, neighbourhood energy systems provide a more efficient low-carbon approach to delivering the thermal energy.

The Council-approved Neighbourhood Energy Strategy and Energy Centre Guidelines address the Greenest City 2020 Action Plan objective of reducing 120,000 tonnes of carbon dioxide per year through the deployment of sustainable energy systems for high density neighbourhoods. The strategy identifies Neighbourhood Energy Priority and Opportunity Zones, qualifying areas of high growth potential, infill opportunities, or plans for building renewal.



The Southeast False Creek neighbourhood energy utility is an example of a system that uses sewer heat recovery and has reduced carbon pollution by 70 percent.

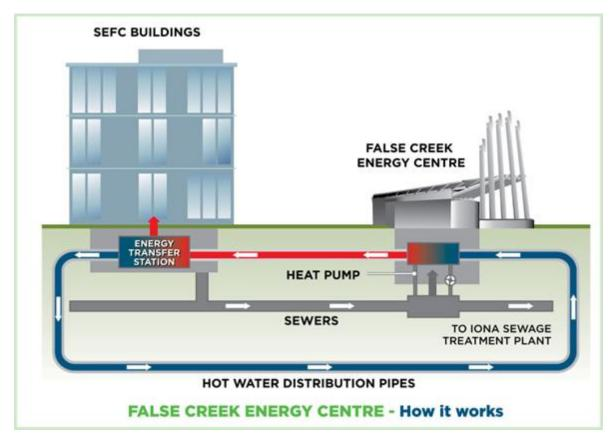
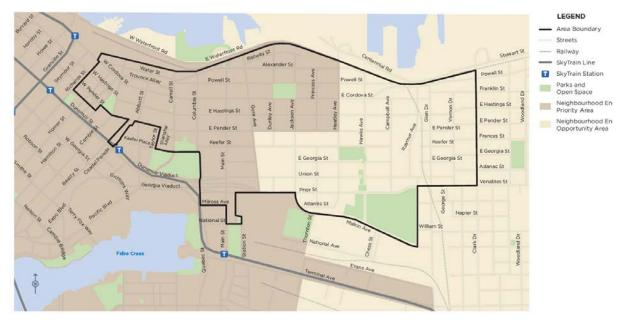


Figure 15.1 How the False Creek Energy Centre works

The combination of a high proportion of publically owned buildings slated for refurbishment, several older, hydronically-heated buildings (amenable to neighbourhood energy connection), and proximity to existing neighbourhood energy systems in the downtown core makes the DTES (particularly sites within the historic areas, Downtown Eastside Oppenheimer District, and on the higher building sites identified through the Historic Area Height Review) a priority area for neighbourhood energy systems. This builds upon the Green Building policies in the Chinatown HA-1 and HA-1A Design Guidelines adopted in 2011. Sites further to the east (Hastings East and Kiwassa east of Raymur Avenue) fall within the Opportunity Zone.



Map 15.1 Neighbourhood Energy Areas

The City intends to facilitate expansion of neighbourhood energy services where it is technically and economically viable (i.e. cost competitive with traditional forms of heating). A recent neighbourhood energy feasibility study determined the total energy load within the DTES to be approximately 200,000 Megawatt hours (MWh) annually, not including future redevelopments' heating demands. Of this, 143,000 MWh was deemed suitable for neighbourhood energy system connection. Depending on the final low carbon fuel source selected, a neighbourhood energy system has the potential to reduce the greenhouse gas intensity of buildings in the DTES by up to half.

- 15.1.1 Identify suitable potential locations for a neighbourhood energy centre or centres to serve the Downtown Eastside.
- 15.1.2 Expand the existing neighbourhood energy services area to apply to all of the Downtown Eastside, particularly in the historic areas, Downtown Eastside Oppenheimer District, Hastings East, Kiwassa (east of Raymur Avenue), as well as the higher building sites.
- 15.1.3 Require designs of all new developments in the Downtown Eastside over 2000 square metres to use hydronic (hot water) heating systems, and required to connect to a neighbourhood energy system when one is in place.

15.2 Green Building Design

Design solutions for energy, water, materials, waste, and indoor environmental quality can help to maximize energy efficiency and health performance of buildings. The City has a wide range of green building programs and policies that influence new developments in the DTES, including LEED Gold requirement for all rezonings, passive design solutions, green home building policies for all new one and two-family homes, and green demolition practices. As sustainability policies develop city-wide, more stringent requirements will apply as we transition buildings to be no longer dependent on fossils fuels.



Policies

15.2.1 Maximize environmental performance of all new buildings. All new buildings are subject to the green requirements in the Vancouver Building By-law and all rezoning applications are subject to the City's Green Building Policy for Rezonings. As sustainability policies develop city-wide, those requirements will apply to the Downtown Eastside as well.

15.3 Energy Conservation and Retrofit

In Vancouver, 56 percent of all GHG emissions come from buildings. 36 percent of building-related emissions are from the residential sector (2011 Energy and Emissions Inventory). Due to poor energy efficiency performance, older buildings consume more energy and have greater GHG emissions than newer buildings.

Most of the existing housing stock in the DTES was built before 1975, representing a significant opportunity for energy savings and emissions reductions within the



community. The City will look for opportunities to partner with utilities to assist homeowners, landlords, and housing providers to improve the energy efficiency of the building stock—most notably in the large number of government-owned social housing buildings in the DTES community. Ideally, with new buildings emitting much less carbon pollution, the energy upgrades to homes and business can allow the DTES community to reduce its total carbon footprint over time despite projected population growth.

Policies

15.3.1 Offset building energy use from new construction through retrofit programs for existing buildings, with the goal of reducing the Downtown Eastside's total energy use over time despite a projected growth in population over the next 30 years.

15.4 Preparing for Climate Change

While we decrease our greenhouse gas emissions through the activities discussed above, we also need to prepare for the extent of climate change that we will experience given global emission rates. City staff worked with scientists to identify and prioritize anticipated changes, such as increased rainfall intensity,

and related impacts such as increased street flooding events. The Adaptation Strategy details actions that will increase the resilience of city-wide programs, services and infrastructure to existing and anticipated climate extremes.

2011 City-wide CO2e Emissions by Source

Total emissions 2.58 MtCO2e

- Building Natural Gas Emissions
- Building Electricity Emissions
- Light Duty Vehicles
- Heavy Trucks
- Solid Waste

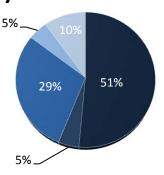


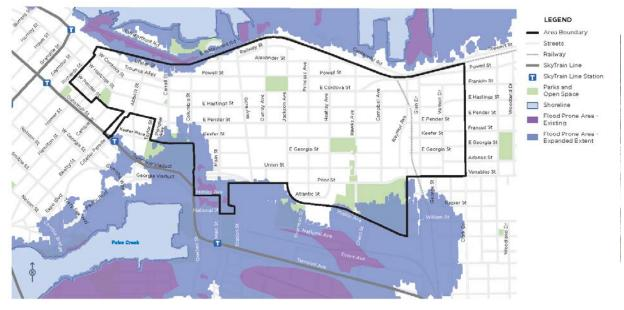
Figure 15.2 City-wide C02e emissions by source

The characteristics of the DTES indicate vulnerability to climate change on several fronts:

- As sea levels rise, there is likely to be an increase in shoreline flooding during storm events. This may affect flood prone areas adjacent to the Port lands and in lower areas close to the False Creek Flats.
- Rainwater enters catch basins around Vancouver and is carried by gravity to the ocean and Fraser River. As rainfall frequency and intensity increases, soft infrastructure measures such as more green spaces and pervious surfaces will build resilience to overland flooding. The Carrall Street Greenway incorporates a variety of innovative stormwater management features. Anticipating future sea-level rise, Map 15.2 illustrates the potential effects of coastal flooding on the DTES in the event of an extreme storm event.



Examples of the sustainable design elements in the Carrall Street Greenway include stormwater infiltration planter boxes, a permeable paver system, and rainwater channels.





*Estimated worst case scenario of potential coastal flooding during an extreme storm event in the year 2100.

Increased stress on stormwater systems and urban trees, forests and green spaces is anticipated as a result of increased intensity and frequency of rain events and extreme weather. Trees and green spaces contribute to decreasing our community greenhouse gases by absorbing and storing carbon. They also play a significant role in decreasing the impacts felt from a changing climate. Parks, green spaces, and rain gardens can be used for detention and infiltration of stormwater during heavy rainfall thereby decreasing the stress on our stormwater system. Along with street trees, they also help keep the city cooler in the summer providing shade refuge, a healthier environment and lowering the need for air conditioning.

Though portions of the DTES have a mature tree canopy, there is a need for additional tree cover in the northern section of the plan area. See Chapter 12.0 - Parks, Open Space and Greening for more details. Models have shown that areas with a high proportion of pavement can be almost nine degrees Celsius warmer than areas with heavy vegetation such as parks.

Policies

- 15.4.1 Encourage stewardship of trees, green spaces and green stormwater infrastructure, e.g. rain gardens, and bioswales. Plant shade trees where appropriate and species that are hardy to changing climate conditions.
- 15.4.2 Incorporate new mapping findings from the Coastal Flood Risk Assessment in any near-shore planning and development. Meet flood construction levels and implement flood resilient design in flood prone areas.

16.0 Utilities and Services

Introduction

Utilities and services are sometimes hidden, but are vitally important for a City to function. The water, sanitary, stormwater and solid waste systems are key to the city's sustainability, as well as to our health and well-being.

Vancouver has:

Safe, accessible drinking water

Vancouver's water is collected in the Capilano, Seymour and Coquitlam mountain reservoirs. On an average day, the water system delivers 330 million litres of drinking water throughout the city.

Water conservation and protection

Using our water efficiently, being aware of what goes into the sewer and how local waterways are affected, are important parts of working towards the goal of becoming the greenest city in the world by 2020.

Environmental protection

Replacing combined sewer systems with separated sewer systems ensures sufficient capacity and prevents sewage from entering Vancouver's waterways, protecting the environment.

Emergency preparedness

A major disaster, such as an earthquake, could make our conventional fire protection system unusable. Our Dedicated Fire Protection System (DFPS) is designed to pump potable water, plus salt water when needed. Plans for a hardened grid of water mains city-wide will provide further system resiliency. Maintaining and upgrading the Downtown Eastside (DTES) utilities and services will be essential to meeting our sustainability goals, supporting a growing population, and helping ensure our future health and well-being.

City-wide Context and Policies

Vancouver has the goal of being the greenest city in the world by 2020. To help achieve this, key plans and strategies relating to utilities and services include:

Greenest City 2020 Action Plan (2011)

- Provide the best drinking water quality of any major city by 2020.
- Reduce potable water use by 33 percent by 2020.
- Protect Vancouver's waterways.
- Reduce solid waste going to landfill or incinerator by 50 percent from 2008 levels.

Climate Change Adaptation Strategy (2012)

- Complete and implement a city-wide Integrated Stormwater Management Plan.
- Separate combined sewers.

Metro Vancouver Sustainable Region Initiative (2002-2011)

- Drinking Water Management Plan
- Integrated Liquid Waste and Resource Management Plan

• Integrated Solid Waste and Resource Management Plan

Local Area Directions

16.1 Waterworks and Sewer System

Waterworks

There are 39.9 kilometres of water pipes in the DTES. The age of the pipes is as follows:

	Built before 1950	Built/Rebuilt: 1950-1980	Built/Rebuilt: since 1980	TOTAL
DTES Area	12.0 km	13.8 km	14.1 km	39.9 km

 Table 16.1
 Age of water pipes in the Downtown Eastside

Vancouver has maintained a program to replace deteriorating water mains at a rate of approximately 11 kilometres annually, which is equivalent to 0.8 percent, of the city's water system each year. Prioritization of replacement water mains is based on various physical factors that affect their services lives. Over the next 30 years a portion of the water mains in the DTES will be replaced.

Some water mains in the community may be undersized for an increase in density. Generally, these are mains with diameters of 15 centimetres or less. However, even the larger diameter mains may require upgrading



Utility infrastructure maintenance

depending on the fire flow demands for a given form of development.

Where a new development will trigger an upgrade before its scheduled replacement, upgrade costs will be expected to be the responsibility of the development and captured during rezoning or permitting process. It is anticipated that a revised funding formula for growth-related infrastructure upgrades could be advanced prior to major replacement requirements in the DTES.

Improving Public Access to Water

Public access to water in the DTES is available from drinking fountains at various parks, along greenways, and in community centres, including Victory, and Pioneer squares, Oppenheimer, Maclean, and Strathcona parks, and at the intersection of Hastings and Gore Streets, Union and Hawks avenues. There is also a bottle filling station outside Carnegie Community Centre. However, there are further opportunities for additional drinking fountains or bottle filling stations in the DTES neighbourhood that can be leveraged from adjacent redevelopments. Ideal locations for drinking fountains include parks, public spaces/plazas, and along greenways or bikeways.

Dedicated Fire Protection System (DFPS)

A portion of the DTES neighbourhood falls into the coverage area for the City's dedicated fire protection system. The DFPS is a dedicated pipe network constructed to withstand a seismic event and provide fire protection in a post disaster scenario, as well as complement the conventional distribution network in the case of a large fire. An expansion of the system further into the neighbourhood may be needed as the population grows in the DTES.

Drinking Water Conservation

Using water sustainably benefits the ecosystem, and ensures present and future generations have access to safe and high quality drinking water, and makes sense economically. Reducing demand and conserving water now, helps to avoid future expansions of the mountain reservoirs that supply Vancouver's drinking water. Reducing discretionary water use, such as that used for landscaping, is being achieved through lawn sprinkling regulations and enforcement. Water wise landscape design guidelines also help property owners minimize irrigation needs. Seasonal rates reflect the availability of water in the drier, summer months and encourage conservation.



Public drinking fountain

It is expected that new development across the city will consider water efficiency as an overarching design imperative. This includes the consideration of high efficiency water fixtures, permeable surfaces to reduce the runoff into our storm sewer system, and alternate sources of water to reduce the overall demand for drinking water for non-potable uses such as irrigation.

Aligning building and health regulations at all levels of government to support greywater use and responsible rainwater harvesting will significantly reduce demand on the drinking water supply.

Public Washrooms

Waterworks and sewer system are integral to ensuring that Automatic Public Toilets are conveniently located for residents and the general public. There are eight Automated Public Toilets in the downtown area, located primarily on commercial streets. In the DTES there are two Automated Public Toilets, one at the one at the intersection of Powell and Main, and the other at the intersection of Hastings and Carrall Streets. They are available and free to the public to use 24 hours a day, and are automatically cleaned and sanitized after each use. These help make our urban spaces more pleasant and livable.

There are also public washrooms located at Main and Hastings, and in Victory Square. These washrooms have extensive opening hours and are maintained by staff. In addition, there are public washrooms in Oppenheimer, Strathcona, and Maclean parks, as well as in the Carnegie, Strathcona Community, and Ray-Cam Co-operative centres. Access to public washrooms and toilets increase the health, dignity, and safety of residents, as well as reducing urination and defecation in public areas. This is especially important in the DTES where many do not have regular access to toilet facilities.

Sewers

There are 84 kilometres sewer mains in the DTES, which is divided into three drainage districts: Grandview Woodlands, Terminal, and Downtown North basins.

The sewer system in the DTES was largely rebuilt, and separated during the 1970s and early 1980s. Today, the sewer system separation is nearly complete with only a few isolated sections of combined sanitary and stormwater mains remaining to be separated within the next 10 years as part of an ongoing long-term Sewer Separation Program. The majority of the



Sewer pipes

system's remaining combined sewer mains are in the process of being eliminated via abandonment as they are no longer required to provide sewer service.

The sanitary system can accommodate the DTES's current population and moderate growth, with the exception of some areas that have pipes built in the early 1970s. Design standards in that era were less conservative. In these areas, significantly increased population densities may require sanitary sewer upgrades. It is anticipated that a revised funding formula for growth-related infrastructure upgrades could be advanced prior to major replacement requirements in the DTES.

	Combined Sewer Pipes	Sanitary Sewer Pipes	Storm Sewer Pipes	TOTAL
DTES Area	8 km	39 km	37 km	84 km

 Table 16.2
 Length of sewer pipes in the Downtown Eastside

Integrated Stormwater Management

Stormwater is primarily drained via storm sewers; however, where possible green infrastructure is used to handle drainage needs and improve the quality of the stormwater especially in neighbourhoods with separated sewer mains. Street and laneway designs can minimize impermeable surfaces and optimize absorbent materials to reduce surface flooding and divert stormwater runoff from the sewer system. The absorbed water is filtered by the ground and released slowly into local water bodies, similar to nature's own processes. These designs protect the water bodies into which separated storm sewers drain and help create more attractive and enjoyable neighbourhoods. The City also currently requires stormwater detention and treatment on development sites greater than two acres.

The City is currently working on a city-wide Integrated Stormwater management plan, which follows a whole system approach that embraces the ecological principles of rainwater and stormwater management. The plan will provide a toolbox of stormwater management techniques categorized by the appropriate land use. It is anticipated that the plan will be completed by the end of 2014.

Policies

Maintain and expand water and sewer systems, and improve stormwater management.

- 16.1.1 Pursue opportunities for additional drinking fountains or bottle filling stations, such as in parks, public spaces, plazas, along bikeways and greenways, and as part of new developments, when opportunities arise.
- 16.1.2 Identify potential locations for additional Automated Public Toilets, particularly those that are fully accessible, noting available space, utility service, and demand levels requirements.
- 16.1.3 Encourage all levels of government to provide public washrooms at their facilities.
- 16.1.4 Seek to use integrated stormwater management techniques, such as infiltration bulges and permeable surfaces, through redevelopment and other improvements where feasible.
- 16.1.5 Continue to expand water distribution services to meet development needs.
- 16.1.6 Support the completion of the City's Integrated Stormwater Management Plan.
- 16.1.7 Support future review and creation of a revised funding formula to address development needs for sewer and other utility upgrades.

16.2 Zero Waste

Current programs that are helping the Vancouver reach this target:

Green Bin Program

Food scraps and food soiled paper represent about 40 percent by weight of garbage disposed to landfill or incinerator in the region. The Green Bin Program is part of the City's strategy to maximize diversion of compostable organic waste. Currently, the City only collects food scraps primarily from single-family and duplex homes; however, there are future plans to support multi-unit residential buildings, such as rental apartments and condominium complexes, as well.

Construction and Demolition Waste

Construction, renovation and demolition activity generates one of the largest waste streams in Vancouver, with almost 100,000 tonnes of building materials disposed annually. In order to meet Vancouver's "zero waste" target, the City is focused on significantly reducing the volume of building materials disposed in the landfill. In 2012, the City implemented a program to encourage building deconstruction for renovation and demolition projects. Deconstruction is the practice of systematically disassembling a building in order to maximize the reuse, recycling or recovery of building materials, thereby avoiding disposal to landfill or incinerator. By using deconstruction practices, it is possible in some cases to keep over 90 percent of a building out of the waste stream.

Deconstruction is a strategy that can achieve multiple benefits including waste diversion, green job creation, improved site cleanliness and safety, and can actually aid in the preservation of heritage structures by making appropriate period materials more available.

Policies

- 16.2.1 Support expanded food scraps recycling services for single-family, multi-unit residential buildings, and businesses.
- 16.2.2 Support the city's efforts to divert waste from demolition, land clearing, and construction.

17.0 Public Benefits

Introduction

A Public Benefits Strategy (PBS) provides strategic direction for future capital investments in a community over the long-term (30 years). It covers six areas that support livable, healthy and sustainable communities: community facilities, parks and open spaces, heritage, affordable housing, public safety, transportation, and utilities. Each PBS takes into account the existing network of amenities and infrastructure within the community, as well as district-serving and city-serving amenities located beyond the community's boundary.

There are four key steps in preparing a PBS:

- 1. Assessing local needs within a city-wide context.
- 2. Developing an amenity and infrastructure strategy (including outcomes and/or targets) for addressing the identified needs.
- 3. Providing a rough order-of-magnitude cost to fulfill the strategy.
- 4. Outlining a financial strategy to support the outcome-based strategy.

The needs assessment considers the following:

- Current gaps, deficiencies or shortfalls in service and program delivery, if any; and
- New demands anticipated from population and job growth over the next 30 years.

The amenity and infrastructure strategy considers the following:

- Existing amenities and infrastructure to be renewed over the next 30 years; and
- An optimal network of amenities and infrastructure that supports service and program delivery at city-wide, district and local levels.

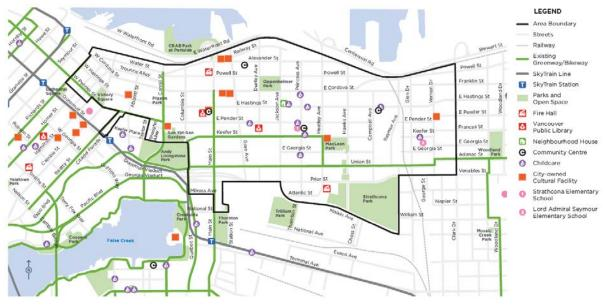
The outcome-based strategy for the local community is developed within an overall city-wide framework that includes the following guiding principles:

- Provide core services across communities; determine best model for delivering each service.
- Partner strategically across all sectors (government, non-profit and private).
- Adapt to demographic changes and service needs; build flexible, adaptable and scale-able amenities.
- Prioritize renewal of existing amenities and infrastructure to support services delivery.
- Prioritize multi-use facilities.
- Phase large-scale projects; enhance cross-project coordination to optimize efficiency.
- Ensure long-term operational/financial sustainability.

The PBS is an aspirational plan that reflects the needs and desires of the community, and is intended to provide strategic direction to guide the City (including City Council, Park Board and Library Board) in making investment decisions on public amenities and infrastructure in the Downtown Eastside (DTES) over the next 30 years. The City's fiscal capacity, emerging opportunities and evolving needs in this community and across the city will be determinates of the actual amenity package that will be delivered incrementally over the long-term horizon. As such, the PBS will be reviewed and refined periodically and integrated into the City's 10-year Capital Strategic Outlook, 3-year Capital Plan and annual Capital Budget for prioritization and funding consideration on a city-wide level.

Public Benefits in the Downtown Eastside

The DTES has many existing public amenities and facilities, such as affordable housing, childcare, community facilities, parks and public realm improvements. The plan proposes public amenities and services to meet the community's needs as the neighbourhood grows and evolves.



Map 17.1 Existing public facilities and amenities

Throughout the Local Area Plan process, a number of priorities have been identified for the DTES. Below is a brief assessment of existing facilities and services, followed by a long-term strategy and key policies for each category.

Growth Estimates

In 2012, approximately 18,500 people lived in the area covered by the DTES Local Area Plan.

It is estimated that by 2041, an additional 10,000 to 12,000 people could live in the neighbourhood, for a total of 28,000 to 30,000 residents.

The target for creating employment in the local DTES economy is 1,500 additional jobs within the first 10 years, and a further 2,000 jobs beyond.

17.1 Housing

City-wide

In July 2011, City Council approved the Housing and Homelessness Strategy 2012–2021 and committed to improving choice and affordability for all residents and in all communities across the city. The Housing and Homelessness Strategy considers the entire housing continuum—the range of housing options available to households of all income levels, extending from emergency shelter and housing for the homeless through to affordable rental housing and homeownership. To meet the demand for affordable housing, the strategy includes targets for all types of housing along the continuum (see Chapter 9.0 - Housing).The degree of housing affordability results from the relationship between the cost of housing and household income.

The City achieves affordable housing through a range of tools, including partnerships to develop social housing on City-owned land, capital grants to support non-profit housing projects, and inclusionary housing policies that require and incentivize the inclusion of affordable housing in private developments. The City has a number of funding sources for delivering affordable housing including development cost levies (DCLs), Capital Plan resources, and through development (e.g. density bonusing and inclusionary policies). The City uses these funding sources to leverage significant contributions from partners, including senior governments, non-profits and the private sector. The tools applied in each neighbourhood will reflect the opportunities and unique characteristics of each area. As well, the City will work with senior governments and community partners on a mid to long-term strategy to rehabilitate and renew existing non-market housing stock city-wide.

Ultimately, the amount and type of housing that is delivered in each community will reflect both citywide needs and the unique needs and opportunities within each community. The housing strategies for the Downtown Eastside respond to the unique conditions in the community and are balanced with the overall PBS for the area.

Downtown Eastside

The Downtown Eastside has about 6,700 units of non-market (social) housing, including approximately 1,500 publically owned SRO rooms. This currently represents about 44 percent of housing stock in the neighbourhood and about 27 percent of the non-market housing in the entire city.

	Market SRO		Non-market Housing	Market Housing	TOTAL
DTES Total	3,975	1,488	5,244	4,630	15,337

Table 17.1 2013 Housing mix

Need for Additional Social and Supportive Housing

The Downtown Eastside has the highest housing need of any community in Vancouver. The March 2013 homeless count identified over 700 people who are homeless in the neighbourhood. There are currently 5,500 SROs rooms of which 5,000 are still in need of replacement with self-contained social housing over the long-term. In addition, approximately 1,650 households in private market housing are spending more than they can afford on rent and the need for social and supportive housing is expected to grow by about 2,000 units over the life of the plan. In total, the need for social and supportive housing in the Downtown Eastside is approximately 9,400 units over the life of the plan, reflecting both existing need and a share of future growth (see Table 17.2). Over the 30 years of the plan, approximately two-

	Current Need
Homeless Population	731
Single Room Occupancy Rooms Needing Replacement	5,000
Core Need Singles not in SRO	1000
Core Need Families not in SRO	650
Sub-Total: Current Need in the Downtown Eastside	7,400
Core Need Households Generated Through Population Growth	2,000
Total Need Over the Next 30 years	9,400 units

Table 17.2 Summary of identified housing need

thirds of this need will be met within the DTES and one-third outside.

Delivery of Social and Supportive Housing Over 30-years

The need for social and supportive housing will be achieved through both the construction of new units, upgrading existing SRO rooms and working with senior governments to provide income and health supports to individuals in the private rental sector. Broadening the approach to address housing need both inside and outside of the community will maximize housing choice and build upon best practice.

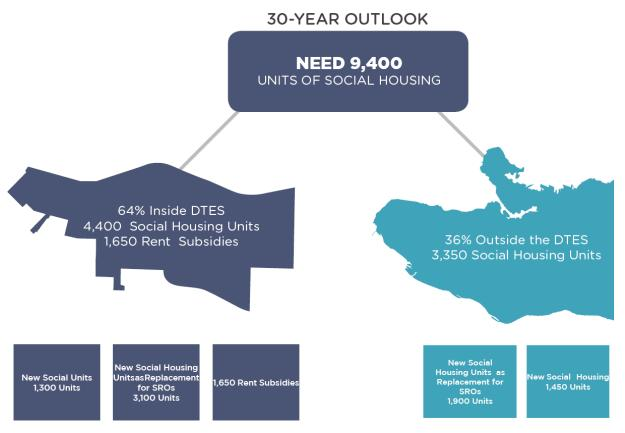


Figure 17.1 Housing need and opportunities, 30 year outlook

In the first 10 years of the plan, the objective to address current need is to achieve 1,400 new social housing units and 1,650 rent and health supports for residents. If this target is met, an additional 3,000 social housing units (total 4,400) would be needed to be achieved inside the DTES by 2043. This assumes 3,350 new social housing units would be delivered outside of the DTES to provide greater housing choice for people who wish to live in other neighbourhoods.

To achieve a total of 4,400 new social housing units inside the DTES over the 30 years, the City will leverage three City-owned sites for social housing partner development and replace 200 City-owned SROs. An additional 200 non-market SROs will be also be replaced with self-contained units in the life of the plan.

Through the City's partnership with BC Housing, the Streetohome Foundation and non-profit partners, two new supportive housing projects (111 and 220 Princess Avenue), committed but not yet occupied, will address current need through the provision of 286 units for people who are homeless and at risk of homelessness. These projects are scheduled to open in 2014. An additional 96 social housing units, also

committed but not yet occupied, are also scheduled to open in 2015 at 211 Gore Avenue (former Remand Centre).

Projects under review or likely to be in progress in the next 5-10 years are estimated to yield 460 units. These would include 100 percent social housing projects developed by a partner on dedicated cityowned sites (1015 East Hastings Street, 950 Main Street, and 177 West Pender Street) as well approximately 200 units in new development. New land use policy has the potential to add another 2,240 units to the Downtown Eastside, with the potential for approximately 300 additional units if the Viaducts are redeveloped. Thirty year housing objectives also include partner contributions of 1,500 new units through infill or redevelopment of existing BC Housing social housing sites (MacLean Park and Stamp's Place) as well as the redevelopment of aging non-profit housing owned social housing stock in the DEOD and Strathcona. Other publically owned sites, such as the Vancouver Coastal Health Authority site on Hastings (DEOD), are likely to achieve social housing within the life of the plan.

Partnerships to Achieve Additional Affordability and Supports

To diversify housing options and improve affordability and supports in new and existing rental housing, the City will develop a strategy to work with the provincial government to leverage an expanded and targeted rent subsidy program for the DTES. If successful, approximately 1,650 units of subsidized units will be achieved in this way, needing substantial partner contribution from senior government partners. Applying 'housing first' strategies such as rent and health supports is a much more cost effective strategy than alternatives such as shelters, emergency service provision, and other long-term health and justice system interventions. New supportive housing scattered sites will be based on the best practices learned from the Mental Health Commission of Canada's study, At Home/Chez Soi and the City will be working with government and other partners to leverage additional opportunities for this type of supportive housing model inside and outside of the DTES.

Additional rent supplements may be required beyond these 1,650 identified to meet affordability gaps in market and non-market housing over the 30 years, depending on senior government funding and partner equity available. Rent supplements with additional health supports could be focused on social housing including congregate supportive housing as well as new scattered supportive housing sites in private market rental housing in the DTES.

To address the immediate mental health and addictions crisis, the City will also support the Ministry of Health and Vancouver Coastal Health in meeting the needs for half of the 300 beds identified for DTES residents with severe mental health and addiction issues who are in acute crisis and requiring long-term treatment, with the other half located outside of the community.

Delivery of Secured Market Rental Housing

A significant amount of secured market rental housing will be achieved through plan policies and zoning changes over the 30 years. In the DEOD, approximately 900 units of secured market rental housing could be achieved through land use policy which provides additional density for projects that deliver 60 percent of units as social housing and 40 percent of units as secured market rental housing. An additional 1,300 units will be secured through the conversion of SRO housing in the area to units with private bathrooms and cooking facilities. In addition, Rental 100, the City's incentive program for secured market rental housing projects will be an option for Gastown, Chinatown, Thornton Park and Strathcona. Finally, the zoning in the Victory square neighbourhood will be amended to allow additional density for projects which provide two-thirds of units as secured market rental housing. Overall the 30 year goal for secured market rental housing is 3,000 additional units.

Strategy for the Next 30 Years

- Pursue adding new social housing units to the Downtown Eastside (target is 4,400 units). Approximately 400 of these units are currently under construction but not yet occupied with costs already committed (includes City contribution, developer contribution and partnership contribution).
- Support upgrade of privately owned SRO rooms in poor condition through: incentivizing non-profit operators, encouraging affordability, gaining quality units with private bathrooms and cooking facilities and minimizing room loss by allowing smaller unit sizes (target is 1,100 privately owned, non-profit operated units).
- Work with senior government partners to commit ongoing funding for income and health supports (if needed) for 1,650 households in need living in private market rental housing inside the DTES.
- Increase the number of secured market rental housing units in the Downtown Eastside to 3,000 units.

Ten-Year Strategies

- Build an additional 1,400 units of new social housing units in the Downtown Eastside (includes 400 units already in development with previously committed costs).
- Incentivize upgrade of 800 SRO rooms continued to be owned by the private sector, operated by non-profit housing agencies, to include a private bathroom and cooking facilities.
- Work with senior government partners to commit new funding for income and health supports (if needed) for 1,650 households in need living in private market rental housing inside the DTES.
- Increase the number of secured market rental housing units in the Downtown Eastside to 1,650 units.

17.2 Community Facilities

Social Facilities

City-wide

The City has been actively involved in the provision of social facilities since the 1970s. This includes a network of facilities that support a range of capacity-building programs and resources. Vancouver's social infrastructure falls into three broad categories:

- 1. Those that welcome the full range of a neighbourhood demographic (e.g. neighbourhood houses);
- 2. Those targeting a particular demographic (e.g. family places and seniors' centres);
- 3. Facilities that provide targeted services for vulnerable populations (e.g. Carnegie Centre, WISH Drop-in Centre Society, and Aboriginal Friendship Centre).

Neighbourhood houses and family places have been part of the city's social fabric since the 1940s when Gordon Neighbourhood House opened its doors to the West End and West Side Family Place first offered services to Kitsilano residents in 1975. There are now 11 neighbourhood houses and five family places across the city. While only five out of the 11 neighbourhood houses are City-owned, all receive either capital investment or programming grants to ensure space and affordable programs are available. The City also supports age-friendly social facilities, such as family places and youth hubs. Aside from the West Side Family Place, four of the five family places are City-owned. Three out of four youth hubs are city owned. Youth hubs provide valuable resources, services, programs and housing for at-risk youth.

The City also owns and operates the Carnegie Community Centre, Evelyne Saller Centre, and the Gathering Place. These facilities offer free programs and services that enhance the social, physical, and mental well-being of vulnerable populations in the DTES and Downtown South. While the Gathering Place is the newest (built in 1995), both Evelyne Saller Centre and Carnegie Community Centre were opened in the 1980s, with Carngie being located in a building that was constructed in 1903. All three facilities are in need of upgrades.

The process of renewing existing aging facilities started in the 1980s and will continue over the coming decades, requiring dedicated resources for renewal and possible expansion. The location



Carnegie Community Centre and library is often referred to as the living room of the Downtown Eastside, providing social, educational, cultural and recreational activities.

and size of social facilities are reviewed as part of the renewal process.-As well, opportunities to integrate multiple functions across various community services and programs will be explored to enhance program delivery and operational efficiencies.

Downtown Eastside

The DTES is home to a number of social facilities and non-profit organizations that provide essential basic survival needs for low-income and at-risk individuals. City-owned social facilities in the DTES—namely Carnegie Community Centre and Evelyne Saller Centre—prioritize *survival needs* for DTES residents. Their programming and service delivery aims to stabilise more marginal populations and are geared largely towards individuals who face mental, physical, and social challenges. This includes improving access to food, housing, and health services. While most social facilities in other Vancouver neighbourhoods (e.g., neighbourhood houses) primarily serve families, immigrants, and refugees, the Carnegie Centre and Evelyne Saller provide free adult-focussed programming, mainly for the high proportion of low-income individuals living in the DTES.

City-owned Social Facilities

Residents rely heavily on two City-owned social facilities that serve the DTES's diverse social and recreational needs: Carnegie Community Centre and Evelyne Saller Centre. Carnegie Community Centre and Evelyne Saller Centre are on city land and both receive some level of funding from BC Housing. These centres offer inclusive and affordable programs; however, both facilities are aging and require renewal. Although there is no family place in the Downtown Eastside, Ray-Cam Co-operative Centre (see section on Recreational Facilities) offers family-oriented and child development programming.

At 38,000 square feet, Carnegie Community Centre is considered the social and cultural heart of the community, providing a range of services from food skills training, volunteer programming, and literacy. However, the centre is severely limited by its infrastructure and forced to find space off site for the BC Housing outreach team. Given that Carnegie is considered the living room for many at-risk groups, the centre could greatly benefit from a large flexible community meeting space. Evelyne Saller operates from a 10,000 square feet space and delivers food, housing, and clothing needs for residents living in single room occupancies. Though the building was remediated in recent years, it still requires improved space configuration and facility renewal to continue providing needed community services.

Non-Profit Organizations

There are approximately 150 non-profit organizations in the DTES, many of which provide social services to residents. Ensuring that non-profit organizations have accessible, sufficient, and welcoming spaces for community programs and administrative functions is essential for social and economic vibrancy. Still, many social non-profit organizations continue to struggle with affordable, sufficiently sized, and appropriately designed space, and will require upgrades, expansion, or renewal over the next decade to continue offering services.

Strategy for the next 30 years:

• Renew the Carnegie Centre and Evelyne Saller Centre. The estimated cost for both facilities is \$18 to \$22 million.

Ten-year policies:

- Renew Evelyne Saller Centre, possibly as part of Roddan Lodge renewal.
- Develop a renewal and expansion strategy for social facilities to determine short and long-term priorities, including opportunities for co-location and integration of non-profit organizations.

Recreation Facilities

City-wide



The Strathcona Community Centre has been serving the community with recreational services for over 40 years.

Vancouver's network of recreation facilities was built up during the 1945 to 1980 period. The process to renew the oldest facilities started in the late 1990s and, to date, five community centres (Hillcrest, Killarney, Mount Pleasant, Sunset and Trout Lake), three pools (Hillcrest, Killarney and Renfrew) and three ice rinks (Hillcrest, Killarney and Trout Lake) have been renewed. It is anticipated that the renewal process will continue for the next 20-plus years. The location and size of recreation facilities is reviewed as part of the renewal process.

On occasion, the City will add a recreation facility where there will be sufficient concentrated population growth that is not well served by existing facilities, as was the case with the Roundhouse, Coal Harbour and Creekside community centres. Two additional facilities are in the planning stages: community centres in Oakridge and Fraserlands. The City also has the ability to expand existing facilities to address needs generated by population growth.

A city-wide Recreation Strategy will be developed to guide future investments in this area. As well, opportunities for functional integration across various community services and programs will be explored to enhance customer service and operational efficiencies.

Downtown Eastside

There are two community centres in the DTES. Strathcona Community Centre was built in 1972, and expanded in 1980 and 1989. The 17,000 square feet facility has a gym and a small fitness centre. It offers licensed childcare and preschool spaces, as well as programs for youths, adults and seniors. It is one of the few community centres in Vancouver that runs a Breakfast and Food Security Program for children. Ray-Cam Co-operative Centre opened in 1975 and was expanded in 1988 and 2001. The 26,000 square feet facility offers many important services for residents of the neighbourhood, such as daycare, afterschool care, and many programs for youths, families and seniors. Ray-Cam has a gym and a weight room. Both community centres are in need of renewal over the next 30 years.

Page 157

The nearest pools are Britannia to the east and the Vancouver Aquatic Centre to the west. Renewal or replacement of the Aquatic Centre, which serves the entire downtown and beyond, is one of the next priorities for the Park Board. The nearest ice rinks are at Britannia, and at the West End Community Centre. An ice rink is being considered as part of the redevelopment of the Plaza of Nations.

Strategy for the next 30 years:

• Renew Strathcona Community Centre and Ray-Cam Co-operative Centre and design them to accommodate future growth. The estimated cost is \$25-30 million.

Ten-year policies:

• Develop a renewal and expansion strategy for social and recreational facilities to determine short and long-term priorities and opportunities for co-location and integration of community services and programs.

17.3 Childcare

City-wide

Childcare for Children under Five Years Old

High quality early childhood education has demonstrated long-lasting effects on child development, including a reduction in vulnerability, and an increase in school readiness, educational attainment, and healthy lifestyles. In turn, these benefits support a strong economy and a healthier city for all.

Services for children under five years old include all-day childcare that support working parents (five days a week or part-time, operating year-round) and preschool programs (typically half-day sessions one or more days a week, operating September to June). While most facilities offer either childcare or preschool, there are some facilities that offer both.

There are approximately 25,000 children under five years old living in Vancouver, and approximately 3,800 licensed childcare spaces and 3,000 preschool spaces currently available. Approximately 1,600 childcare spaces and 630 preschool spaces are delivered in City and Park Board facilities, with the assistance of non-profit childcare operators. Of these, about 650 childcare spaces and 137 preschool spaces have been created in the last 10 years.

Renewal of existing childcare facilities will become gradually more important as older buildings constructed 30 to 40 years ago reach the end of their service lives.

While preschool programs are well supplied across the city, there is a clear shortage of childcare spaces for working parents, particularly for children under three years old. It is estimated that about 9,700 additional childcare spaces serving 0 to 4 year olds are needed to meet current need, and this figure is anticipated to increase as Vancouver's population grows in the future.

The City, Park Board and School Board are committed to increasing the number of childcare spaces and have forged a strong partnership with non-profit childcare operators. The City continues to advocate for the participation of the Federal and/or Provincial Governments in the delivery of childcare services.

Childcare for School-age Children

Childcare services for school-age children (5 to 12 years old) include out-of-school programs for before and after school (five days a week, operating September to June). Ideally, the programs are located at elementary schools. Some programs are offered off-site because of the physical limitations at the schools. There are instances where a childcare facility offers programs for both school-age children and children under five years old. There are approximately 37,000 children between the ages of 5 and 12 years old living in Vancouver, and approximately 3,900 licensed out-of-school care spaces currently available. Approximately 2,500 spaces are currently delivered on-site at Vancouver School Board elementary schools and 460 spaces at City and Park Board facilities, with the assistance of non-profit childcare operators. Of these, about 76 spaces have been created in the last 10 years.

Because most programs are offered at elementary schools, renewal and expansion of existing childcare facilities can be achieved when the school is renewed.

There is a clear shortage of out-of-school care spaces. It is estimated that about 10,000 additional spaces serving ages 5 to 12 are needed to meet current need, and this figure is anticipated to increase as Vancouver's population grows in the future.

The City, Park Board and School Board are committed to increasing the number of childcare spaces for school-aged children and have forged a strong partnership with non-profit childcare operators. The City continues to advocate for the participation of the Federal and/or Provincial governments in the delivery of childcare services.

Downtown Eastside

The majority of the DTES local plan area is located in the Strathcona local area. The Strathcona local area has the highest percentage of children who are not ready for school when they enter kindergarten (UBC HELP, 2013), and the highest percentage of children under 6 living in low-income households (2006 Census). In the DTES, the highest unmet childcare need is for infant/toddler spaces (age 0-2) and school age care (ages 5-12). Due to the large number of low-income families and a high proportion of Aboriginal groups in the DTES, there is a pressing need for affordability supports and Aboriginal-focused childcare.

In the DTES, there are presently 196 licensed full-time childcare spaces serving ages 0-4 and 140 licensed childcare spaces serving ages 5-12. There are also 86 licensed spaces for part-time preschool programs serving ages 3-4.

	Current Supply of Licensed Spaces	Current Spaces Needed	2103 Shortfall	Additional Need to 2041	Shortfall to 2041
Ages 0 to 4	196	277	81	238	319
Ages 5 to 12 (school-age care)	140	242	102	206	308
Total (ages 0-12)	336	519	183	444	627

Table 17.4 DTES licensed childcare: current supply, need, and projected need (2041)

Recognizing that childcare is primarily the responsibility of senior governments, but also recognizing the commitment of City Council to contribute to closing the shortfall, staff have proposed a city-wide target of 10,000 new city-facilitated childcare spaces by 2041¹. Based on evaluation of childcare need in the DTES, the area's proportion of total city-wide spaces,

Age	Spaces		
0 to 4	148		
5 to 12	144		
Total	292		

Table 17.3Childcare space targets to 2041 byage group for the Downtown Eastside

¹ This proposed target includes new City-facilitated built and committed spaces in licensed group care, but not replacement spaces, family childcare spaces, unlicensed care, or preschool.

and neighbourhood-level child vulnerability scores, approximately 292 of these target spaces should be created in the DTES, split between the age groups as noted in Table 17.3.

The targeted 148 spaces for the 0-4 age group may be provided in a number of ways – as part of one or more major developments or through expansion of existing facilities. Cost-effective options will be pursued as much as possible, including co-locating childcare with other family services. Depending on development and expansion opportunities, type of construction, and on the availability of public land, providing these spaces is estimated to cost within the range of \$13-17 million (including investments from all partners).

Providing the targeted 144 spaces for the 5-12 age group is estimated to cost within the range of \$1 million (including investments from all partners), depending on availability of space within school buildings or land on school sites, and on the availability of other opportunities near schools.

Strategy for the next 30 years:

- Seek opportunities to provide additional childcare for children 0-4 years of age (target is 148 spaces) with emphasis on infants/toddlers and Aboriginal-focused care as population grows. The estimated cost is \$13-17 million (includes City contribution, development industry contribution and partnership contribution).
- Work with the Vancouver Board of Education and other partners to seek new opportunities to provide school age care spaces on or near school grounds (target is 144 spaces). The estimated cost is \$1 million (includes City contribution, development industry contribution and partnership contribution).
- Promote affordability of childcare in the Downtown Eastside through partnership with senior levels of government, and through prioritizing programs serving the most vulnerable populations where possible within the City's social grants allocations supporting childcare affordability

Ten-year policies:

- Review opportunities at publicly-owned sites (including land/buildings owned by the City, Park Board, schools) and as part of new developments
- Develop an implementation strategy, and work with non-profit and senior government partners and the development industry to facilitate additional childcare spaces in the Downtown Eastside to meet need.
- Optimize and target grant-based supports to affordability and quality of non-profit childcare programs serving vulnerable populations.

17.4 Cultural Facilities

City-wide

Arts and cultural spaces are vital to every community. They serve residents, attract tourists, enable business development and enhance the quality of life. Artists, cultural workers and creative commercial businesses contribute to our local economy. Spaces in which creative work is undertaken also enable connections and opportunities for people to learn, share, and participate in their community and city.

Vancouver's Culture Plan and Strategic Directions (2008/2013) aim to enhance, promote and support the culture and creative diversity of the city to the benefit of its citizens, creative community and visitors. The Cultural Facilities Priorities Plan (also 2008) provides a detailed strategy specific to cultural spaces/facilities that focuses on the sustainable creation and operation of cultural spaces. The City provides support for cultural facilities through the provision of space, technical advice and regulatory assistance, and through the capital plan via the Cultural Infrastructure Grant Program, development-

related investment (community amenity contributions, or CACs) and occasional land contributions.

Cultural spaces tend to be unique, singular spaces (no two are alike) that result from a synchronicity of opportunity—that of a clearly identified need, a development opportunity, and an organization capable of addressing the need. The City uses blended staff/community peer review panels to assess priorities and proposals to ensure that investment in cultural spaces addresses critical priorities for arts and culture.

The Cultural Facilities Plan is moving towards a stronger partnership model for advancing Vancouver's cultural facility ecology. Long-term goals include: empowering the private sector and arts and cultural community in the development and operation of cultural spaces; using City investment to leverage additional resources for the purpose of developing and operating cultural facilities; securing key cultural assets in the public domain through ownership by non-profits, foundations and other agencies; and optimizing and stabilizing existing civic assets for operational and financial sustainability.

There are approximately 50-plus City-owned or controlled spaces, and 500 non-City-owned cultural spaces across Vancouver. Renewal of key cultural spaces will be an important priority in the implementation of all community plans. In addition there is an interest in the strategic co-location of cultural organizations where appropriate.

Finally, there is an interest in maximizing the effectiveness of existing facilities through investment in the physical structure and in the security of the asset where it may be in a vulnerable ownership or lease situation. Growth in absolute numbers of cultural facilities is less important than strategic and effective investment in existing spaces that improves their long term affordability, suitability and viability as cultural spaces.

Downtown Eastside

The DTES is one of several creative hubs in Vancouver with one of the city's highest concentrations of artists and cultural workers. It is a significant area for studios, galleries, rehearsal and performance spaces and administrative headquarters for non-profit cultural organizations.

Strategy for the next 30 years:

- As the community grows and changes, the Public Benefits Strategy must consider and respond to
 new and evolving needs of the neighbourhood including the arts and cultural community. Inclusive
 of the 10-year targets below, additional neighbourhood consultation and research into demand,
 supply and gaps in cultural infrastructure will position the community to best respond to new
 opportunities. Priorities for new or re-investment must address need (through an understanding of
 demand, supply and gaps) and the ability to provide affordable, viable, suitable space that is secured
 for the long-term.
- Pending future development opportunities, allocate funds to address key gaps in arts and culture spaces.

Ten-year policies:

Priorities for investment per the following will be determined through consideration of the planning principles and policies (Section 14.0) of this plan and the need for, and ability to provide, affordable, viable, suitable space that is secured for the long-term and that best matches the opportunities as they present themselves.

- Stabilize the physical asset of existing key cultural spaces (City-owned or non-City owned).
- Preserve and secure key existing cultural spaces through ownership in the public domain.

- Retain/create flexible, multi-use and accessible neighbourhood spaces such as studios, offices, rehearsal/production and indoor/outdoor event space.
- Pursue co-location (i.e. cultural hub) opportunities for cultural space as appropriate.
- Include art in public places.

17.5 Libraries

City-wide

Vancouver's network of libraries includes a Central Library and 20 branch libraries. The Central Library was originally located in Carnegie Community Centre at Main Street and Hastings Street in 1903, relocated to Robson Street and Burrard Street in 1957, and moved to its current location at Robson and Homer Streets in 1995.

A network of branch libraries to serve more neighbourhoods was created in 1927, grew modestly until 1945, and then saw rapid expansion during the 1945 to 1980 period, in which 16 branch libraries were established. Since 1980, two libraries have been added to the system and 10 existing libraries have been renewed. The renewal process will continue for the next 20-plus years. The location, size and service area of libraries are reviewed by the Library Board and the City as part of the renewal process.

On occasion, the Library Board will recommend adding or relocating library services where there will be sufficient concentrated population growth that is not well served by existing facilities, as was the case with the Terry Salman Branch (relocation and expansion) and the new full-service Downtown Eastside/Strathcona Branch (planned for 2015).

Downtown Eastside:

The City of Vancouver, the Vancouver Public Library and the Metro Vancouver YWCA are working together to open a new facility on Hastings Street in 2015. The site will feature a new full-service DTES/Strathcona Branch, as well as supportive housing units for single mothers and their children operated by the YWCA. The new library will replace the current Strathcona Branch and complement the services offered by the Carnegie Reading Room. It will service the needs of the neighbourhood over the next thirty years.



17.6 Parks, Open Space and Greening

City-wide

Vancouver has 220 parks. While parks are relatively well-distributed across the city, the ratio of neighbourhood parks to residents is much higher in some areas than in others. Grandview-Woodland and Fairview have the lowest neighbourhood park ratios. The Greenest City 2020 Action Plan target is for all Vancouver residents to live within a five-minute walk of a park, greenway or other green space. This will be achieved through a variety of approaches including converting portions of city roads to small green spaces and plazas, designing mini-parks into developments occurring on large sites across the city, and targeting acquisition of small sites for conversion to green space. Communities that have a lower park ratio and gaps in access to green space will be given priority for these approaches to increase access to green space. These spaces will be designed to maximize functionality and to create active and highly useable public spaces that are unique to their location and reflect neighbourhood character.

Many of Vancouver's 220 parks have be renewed over the past 20 years, while many others have never been updated and are not as useable as they could be. Given the high land cost of acquiring new park space, a major objective to address the growing need for useable green spaces is to optimize the use of existing parks. Vancouver has an ongoing program of park renewal to upgrade and improve the variety of facilities in existing parks to make them more attractive and functional for a wider range of the population. This program generally targets upgrading one or two major parks in the city annually. All parks across the city in need of upgrading are ranked based on overall condition, current need, recent and projected area population growth and costs to upgrade. Estimated upgrading costs for the top ranked parks are then included in the City's 3-year Capital Plan and are reviewed as part of the annual Capital Budget. The objective is to allocate limited resources equitably and to address areas with the greatest needs first.

Downtown Eastside

Within the DTES, there are nine city parks, totalling just over 17 ha in size. In addition, five parks (with over nine hectares of parks space) are located immediately adjacent to the neighbourhood. More park space will be developed immediately adjacent to the DTES as part of the Trillium property. Most parks have been renewed in the past 10 to 15 years. While the overall amount of parks space is sufficient, several parks would benefit from new features to make them more attractive and functional. Some parts of the north east sector of the plan area, which consists mainly of industrial lands, do not have access to nature within a five-minute walk. Existing public plazas should be enhanced to improve useability and public access across the CPR Rail yards to CRAB Park, located on the waterfront, needs to be improved.

Tree canopy coverage is sparse in the DTES, and a comprehensive street tree planting program should be developed and implemented.

Strategy for the next 30 years:

- Make existing parks more useable by adding new features. The estimated cost is \$6 million.
- Enhance Maple Tree Square and Blood Alley to improve the quality and inclusiveness of spaces. The estimated cost is \$5 million.

Ten-year policies:

- Pursue opportunities to create mini parks and urban plazas, primarily in the northeast
- Renew Blood Alley as a historic public open space.
- Explore opportunities to improve access to CRAB Park, including a pedestrian bridge noted in the Transportation section.
- Develop a street tree planting program to increase canopy coverage.

17.7 Heritage

City-wide

The conservation of heritage resources is a city-wide amenity that is enjoyed by all Vancouver citizens and visitors. Sites with heritage value are identified on the Vancouver Heritage Register and can include city-wide and neighbourhood landmarks, and vernacular buildings or sites which tell the story of the city's social, cultural and physical development over time. These can be individual sites, clusters and precincts, and streetscapes located in neighbourhoods. Often, other public benefits such as cultural facilities or housing can be accommodated in a heritage building, or public art can incorporate elements of a neighbourhood's history resulting in multiple public benefits being achieved.

The City has an array of tools available to facilitate heritage conservation. Council policy encourages the

conservation of resources identified on the Heritage Register, which is often done by providing incentives. One of the primary ways to do this is through the use of relaxations and variances to regulations. In some areas, capital grants and property tax exemption is also available. Another key tool is the creation and transfer of heritage amenity density, which involves the allocation of community amenity contributions, through a rezoning, towards the purchase of heritage amenity density.

Downtown Eastside

The DTES has the most significant concentration of heritage resources. There are approximately 500 buildings in the neighbourhood that are listed on the Vancouver Heritage Register, which represents 20 percent off all listed buildings. Gastown and Chinatown, both located in the DTES, are municipally and nationally designated historic areas. The HA-1 zoned area of Chinatown is home to many of Chinatown's historic Society Buildings.

In Chinatown, Gastown, Victory Square and Hastings Street Corridor, the City of Vancouver offers additional incentives for the retention and conservation of eligible heritage buildings, including façade grants and property tax exemption. Since 2003, these incentives are available through the Heritage Façade Rehabilitation Program (HFRP) and Heritage Building Rehabilitation Program (HFRP). Recently, Council endorsed additional heights through rezoning in certain parts of Chinatown HA-1A district, to support the allocation of some CACs towards supporting innovative heritage, cultural, affordable and social housing projects, such as Chinatown Society Buildings.

Strategy for the next 30 years:

- Integrate heritage conservation efforts with other public benefit objectives such as public realm improvements, housing, cultural and social planning goals.
- Extend the Heritage Façade Rehabilitation and Heritage Building Rehabilitation Programs and expand the eligibility area to include Powell Street (Japantown) character area. The cost for the programs is estimated to be \$200,000 annually or \$2 million for 10 years, and \$300,000 annually after that for a total of \$8 million over 30 years.
- Review incentive and support programs to achieve heritage conservation objectives.

Ten-year policies:

- Review and update the Vancouver Heritage Register to incorporate significant heritage resources in the Downtown Eastside.
- Create a framework and business plan and explore leveraging additional funding to augment current public benefit funds for the Chinatown Society Building Grants program. The City may contribute up to 10 percent of renewal cost (up to \$15 M out of an estimated \$150 M, if all 12 buildings are renewed).

17.8 Transportation

City-wide

Transportation 2040, the City's recently approved transportation plan, sets a target that two thirds of all trips will be by sustainable modes (walking, cycling or transit) by 2040 and that we will work toward a zero transportation-related fatalities. Walking is the City's top transportation priority. Transportation 2040 includes policies that aim to make streets safer and more convenient for walking and to close gaps in the pedestrian network. Key initiatives to implement these policies include widening sidewalks in commercial areas and near transit and improving crossings along the three False Creek bridges.

With over 255 kilometres of bikeways, the cycling network has become an integral part of the City's transportation system. Policies in Transportation 2040 include building cycling routes that feel safe, comfortable, and convenient for users of all ages and abilities (AAA routes), especially in and close to downtown, and improving and expanding the cycling network generally.

There are 67 kilometres of rapid transit (SkyTrain and Canada Line) in the Lower Mainland. Vancouver's transit system includes 24.5 kilometres of rapid transit and numerous bus services across the city. The 2005 Vancouver/UBC Area Transit Plan identified B-Line transit service upgrades to the existing #135 bus along Hastings Street, and the main policies in Transportation 2040 are to advance new and improve existing rapid and local transit services. Currently, the top city-wide transit priority is high-capacity rapid transit in the Broadway Corridor.

Improving walking, cycling and transit also requires reinvestment in maintaining and repairing current sidewalks, bikeways, roads and bridges. The City's Asset Management Strategy provides directions for minimizing life cycle costs while providing appropriate service levels by ensuring infrastructure is renewed on a regular basis. Renewal is focused on the following key areas:

- Sidewalks in areas with high pedestrian volumes or where there is significant need to improve conditions to enhance walking safety.
- Priority transportation routes where restoring the condition of the street pavements is critical for maintaining effective transit service, goods movement, and ensuring safe and comfortable transportation service for all road users.
- Local streets where rehabilitation is coordinated with other utility renewals or addresses priority routes such as local bikeways.

Downtown Eastside

Walking is the most important way of getting around in the Downtown Eastside. A primary focus for the community is safety and comfort for people crossing major intersections on foot or with mobility aids, which could be improved through shorter crossings, signal upgrades, and sidewalk-level lighting. Comfort and safety can be further enhanced by investing in high-quality, walking-friendly streets, which could include additional transit shelters, seating, public plazas, and drinking fountains. Easy access to public washrooms is also essential in the Downtown Eastside and there is a need to install more public toilets in the neighbourhood. There are currently two Automated Public Toilets (APT) and several Comfort Stations (public washrooms) available to use.

Both the walking and cycling networks show some gaps, and some aging sidewalks need to be rebuilt, while better crossings over railway tracks are required in some locations. Both east-west and north-south active transportation connections are needed not only to connect important existing bikeways and greenways, but also to improve access to the waterfront and other key destinations. Walking and cycling access to the waterfront could be enhanced through a new crossing over the railway tracks at Carrall Street and an improved crossing at Main Street. Better east-west connections could also be made over the railway tracks along Raymur Avenue. The Powell Street overpass is currently under construction, and will include new walking and cycling facilities that will provide another east-west connection to the downtown.

The Downtown Eastside has a number of major roads that are part of a designated network of arterial streets that are important to transit service, goods movement as well as local and regional transportation. Although no significant road capacity expansions are currently envisioned, all of the major roads in the Downtown Eastside will need to be repaved over the next 30 years.

As part of the Vancouver/UBC Area Transit Plan, the #135 bus service was identified for upgrades to a new B-Line service along Hastings Street. Reserved bus lanes are already in place on Hastings Street through the Downtown Eastside. Therefore, only relatively minor upgrades would be required to make a B-Line operational. Implementation of the service is dependent on TransLink either expanding service hours and fleet or reallocating existing B-Line articulated buses to accommodate the new service. In the longer term, Hastings Street could also accommodate a high-capacity rapid transit service.

Strategy for the next 30 years:

- Maintain existing walking infrastructure in a state of good repair (estimated cost: \$7-8 million).
- Improve walking and cycling conditions to make walking and cycling in the Downtown Eastside safer, more comfortable, and more convenient for people of all ages and abilities:
 - new sidewalk, curb ramps and pedestrian-cyclist signals (estimated cost: \$2.5 million);
 - public realm improvements (estimated cost: \$9-\$9.5 million);
 - new drinking fountains and automated public toilets (estimated cost: \$0.5 million);
 - improvements to existing bikeways and creation of new bikeways (estimated cost: \$9.5 million); and
 - improvements to existing pedestrian-cyclist overpasses above railways (estimated cost: \$13.5 million).
- Pursue implementation of the 95 B-Line express bus service and explore future high-capacity transit service along Hastings St. (To be determined, future discussions with TransLink required)
- Support future streetcar service by protecting rights-of-way.
- Implement transit improvements and make minor modifications to road network (e.g. converting one-way portion of Columbia Street to a two-way street) (estimated cost is \$2-3 million).
- Renew current roads as required, including reconstruction of Water Street in Gastown (estimated cost is \$20 million).

Ten-year policies:

- Improve safety of major street crossings
- Maintain the sidewalk network in good condition
- Implement potential AAA cycling route along Alexander and Powell Streets as the Powell Street Overpass is completed
- Repave major roads based on the city-wide standards and schedule
- Pursue grade-separated crossings of railways as part of False Creek Flats work
- Improve pedestrian waiting areas and public spaces with better sidewalks, seating, shelters, lighting, and signage.
- Identify locations and explore options to provide more public washrooms.

17.9 Fire Halls

City-wide

Vancouver's network of fire halls was built up as the city increased in size and population between the 1880s and the mid-1970s, growing to 19 fire halls overall. Since then, the focus has been on renewing fire halls as they age. Since 1975, 11 fire halls have been rebuilt or renovated. There are four fire halls that are currently more than 50 years old and these are priorities for renewal. The location and size of fire halls is reviewed as part of the renewal process.

Two fire halls are located in the Downtown Eastside: Fire Hall # 1 is located on Heatley Avenue at Prior Street Fire Hall #2 is located on Main Street at Powell Street.

Strategy for the next 30 years:

• Renew Fire Hall #1 and explore relocation options for both the firefighting functions, administrative facility, service yard and potential co-location with EOC, 311 and housing. The estimated cost is \$40 million.

Ten-year policies:

- Prepare city-wide fire hall and fire service deployment strategy.
- Renew Fire Hall #1.

17.10 Utilities and Services

City-wide

The City has generally maintained a program to replace deteriorating water mains at a rate of 11 kilometres annually (equivalent to 0.8 percent of the City's water system each year). Replacement candidates are prioritized based on various physical factors that affect their service lives. It is expected that new development across the city consider water efficiency as an overarching design imperative. This includes the consideration of high efficiency water fixtures, permeable surfaces to reduce the loads on the storm sewer system, and alternate sources of water to reduce the overall demand for drinking water for non-potable uses such as irrigation.

Since the early 1970s, the City has been transitioning its sewer system from a combined system (sanitary sewage and stormwater conveyed in the same pipe) to a separated system (sanitary and storm in separate pipes). Combined systems were designed to overflow mixed sanitary and stormwater to the nearest water-body during intense rain storms. Under the Provincially-mandated Liquid Waste Management Plan, the City must eliminate these combined sewer overflows by 2050 by separating its remaining combined sewer system at an average rate of one percent per year. Other important criteria that factor into the combined sewer replacement program include replacing seriously deteriorated pipes as well as pipes at risk of causing flooding during rain events.

The City's sanitary system, of which some sections date back to the 1930s, is at or near capacity in some areas. This limits the City's ability to accommodate additional density without sanitary sewer upgrades. The storm sewer system can occasionally have similar issues; however, the City's various policies limiting maximum site runoff to predevelopment levels can usually limit the necessity for off-site storm sewer upgrades.

Downtown Eastside

Waterworks:

The water infrastructure in the DTES is generally considered adequate to accommodate future growth. However, some water mains are nearing the end of their service lives and are undersized for the densities proposed.

An important aspect of water infrastructure in the DTES is the public access to drinking water at public drinking fountains and bottle filling stations. There are already many fountains in parks and community centres, as well as one bottle filling station, but further drinking fountains and bottle filling stations should be provided when development occurs.

Sewer:

The sewer system in the Downtown Eastside was largely rebuilt and separated during the 1970s and 1980s. Today, the sewer system separation is nearly complete, with only a few isolated sections of combined sanitary and stormwater mains remaining to be separated within the next 10 years as part of the ongoing long-term Sewer Separation Program. The system is designed to handle current population levels and moderate growth; however, significant population growth in some areas may require sanitary sewer upgrades.

Easy access to public washrooms is essential in the DTES and there is a need to install more public toilets in the neighbourhood. There are currently two Automated Public Toilets and several Comfort Stations (public washrooms) available to use.

Strategy for the next 30 years:

- Replace approximately 25 percent of water infrastructure the estimated cost is \$12 million.
- Finalize separation of main sewer system estimated cost \$1 million
- Upgrade sanitary sewers and water mains where required to accommodate population growth the estimated cost is \$3 million for sewers and \$4 million for water.

Ten-year policies:

- Continue with on-going replacement program for water mains.
- Complete sewer separation.
- Provide additional drinking fountains.
- Identify locations and explore options to provide more public washrooms.

17.11 Schools

Schools Serving the Downtown Eastside Community

Strathcona Elementary, Seymour Elementary and Britannia Secondary are the main schools serving children and youth living in the Downtown Eastside community. All of the schools serving the Downtown Eastside community have capacity to accommodate future enrollment growth.

Vancouver School Board is targeting a new elementary school at International Village, located at 55 Expo Blvd, to be completed in 2015. Once the new elementary school is completed, Strathcona's catchment area will be reconfigured to serve children living east of Main Street and the school's capacity will be reduced to serve a smaller geographic area. Strathcona Elementary will be undergoing seismic mitigation in the next few years where the school program will be consolidated into the Senior Building, Auditorium and Junior Building. At the completion of the seismic project, the Primary Building would be surplus to the school's needs and become available for future repurposing. Seymour Elementary requires seismic mitigation and is noted in the Vancouver School Board's 2013/2014 Five Year Capital Plan. Britannia Secondary located at 1001 Cotton Drive, within the Britannia Community Services Complex, serves youth living in the Downtown Eastside community. Britannia Secondary's classroom block, gym and cafeteria areas have been seismically upgraded. The remainder of the school requires further seismic mitigation and is noted in the Vancouver School Board's 2013/2014 Five Year Capital Plan. Timing of funding approval is subject to Ministry of Education timelines.

17.12 Value of Public Benefits Strategy and Proposed Funding Strategy

The Public Benefits Strategy for the DTES includes projects that renew existing facilities and infrastructure as well as projects that address current gaps or demands anticipated from population and jobs growth. As currently developed, the value of the PBS is estimated to be approximately \$1 billion for the next 30 years, as noted in Table 17.5.

Renewal of existing amenities and infrastructure are typically funded from property taxes and utility fees ("City contribution"). Provision of new or upgraded amenities and infrastructure are typically funded from "City contributions through developer". These include a combination of Community Amenity Contributions (CACs), City-wide Development Cost Levies (CW-DCLs) and direct contributions from developers toward amenities and infrastructure upgrades, augmented by financial and/or in-kind contributions from other governments and non-profit partners ("Partnership contribution").

To augment the above City contributions, the City leverages additional funding from senior governments and non-profit agencies ("Partnership contribution").

Category	Renewal of existing amenities & infrastructure	New or upgraded amenities & infrastructure	TOTAL		City contribution	City contribution through developer	Partnership contribution (incl. other gov't & non- profits)
AFFORDABLE HOUSING	\$165 M	\$655 M	\$820 M	78%	\$50 M	\$245 M	\$525 M
Social facilities	\$18-22M	TBD	\$18-22M		\$17-21M	\$0	\$1M
Recreation facilities	\$25-30M	\$0M	\$25-30M		\$25-30M	\$0	\$0
Childcare 0-4 years old	\$6-8M	\$13-17M	\$19-25M		\$9-11M	\$7-11M	\$3M
Childcare 5-12 years old	TBD	\$1M	\$1M		\$0.2 M	\$0.6 M	\$0.2 M
Cultural facilities	TBD ⁺	TBD ⁺	TBD ⁺		TBD ⁺	TBD†	TBD ⁺
Libraries	\$0	\$0	\$0		n.a.	n.a	n.a.
COMMUNITY FACILITIES	\$49-60M	\$14-18M	\$63-78M	7%	\$51-62M	\$8-12M	\$4.2M
PARKS AND OPEN SPACES	\$5M	\$6 M	\$11 M	1%	\$5 M	\$6 M	\$0
HERITAGE	\$23M	n.a.	\$23M	2%	\$15M	\$8M	\$0
TRANSPORTATION	\$27-28M	\$37-38M	\$64-66M	6%	\$38-40M	\$24M	\$2M
PUBLIC SAFETY	\$25M	\$15M	\$40M	4%	\$40M	\$0	\$0

Value of Public Benefits Strategy (all figures in 2013 dollars)

UTILITIES	\$13M	\$7 M	\$20 M	2%	\$13M	\$7M	\$0
TOTAL*	~\$315M	~\$735M	~\$1,050 M	100%	~\$220M	~\$300M	~\$530 M
Percentage of total	~30%	~70%	100%		~20%	~30%	~50%

*Totals may differ due to rounding.

⁺TBD – Investment in cultural spaces will be determined at the time opportunities are identified, based on alignment with the City's cultural strategy, needs, and operators' viability.

Table 17.5 Value of Public Benefits Strategy

The PBS is an aspirational plan that reflects the needs and desires of the community, and is intended to provide strategic direction to guide the City (including City Council, Park Board and Library Board) in making investment decisions on public amenities and infrastructure in the DTES over the next 30 years. The City's fiscal capacity, emerging opportunities and evolving needs in this community and across the city will be determinates of the actual amenity package that will be delivered incrementally over the long-term horizon. As such, the PBS will be reviewed and refined periodically and integrated into the City's 10-year Capital Strategic Outlook, Three Year Capital Plan and annual Capital Budget for prioritization and funding consideration on a city-wide level.

Certain areas like housing, childcare, social, cultural, and recreational programs that build on innovative partnerships with senior levels of government, charities, and non-profit organizations will require strategic alignment and coordination with partner entities.

Capital investments, especially for new/upgraded amenities and infrastructure, often result in ongoing financial implications associated with programming and facility operation, maintenance and rehabilitation. The budget impact will likely be added incrementally over the 30-year period as projects get completed and will be considered as part of the long-term financial plan.

18.0 Implementation

Introduction

The Downtown Eastside (DTES) Local Area Plan is designed to help guide future decision-making on a broad range of issues that are important to all people living and working here. Implementation of the related policies and actions outlined in this plan is essential to making meaningful change to improve the quality of life for all. Much of the work that will be done will utilize existing City programs and initiatives but new approaches are also presented.



This chapter identifies some of the most important ways the plan will be implemented to achieve the desired future vision (see chapter 5.0 – Plan Concept) and the Social Impact Objectives (see Chapter 1.0 - Introduction). Implementation of the plan will be carried out using six strategic approaches: Land Use and Development Policies and By-law Amendments, a Social Impact Management Framework,

Community and Stakeholder Partnerships, a Public Benefit Strategy, a Single Room Occupancy Hotel (SRO) Strategy, and a set of actions and projects (refer to Action Plan below).

Local Area Implementation Strategies

18.1 Land Use and Development Policies and By-Law Amendments

Directions have been identified though this plan for all neighbourhoods or sub-areas in the DTES, including some new bold new directions in several areas (see Chapter 7.0 - Built Form for specific directions for each neighbourhood). A significant aspect of plan implementation involves amendments to existing land use and development policies, as well as amendments to several by-laws, including:

- Adoption of a DTES Rezoning Policy
- Amendments to the Downtown Eastside Oppenheimer District Official Development Plan, Downtown District Official Development Plan, Zoning and Development By-law and Parking By-law

Additional amendments to policies and by-laws are anticipated through plan implementation. This includes the development of a detailed Urban Design Framework for both the Hastings Street and Kiwassa areas. Work will include the preparation of Urban Design Guidelines and a Public Realm Plan for specified sub-areas. The plan also proposes to review retail policies in order to support locally-serving businesses and foster a vibrant local economy. This work may result in additional amendments to policies and by-laws to implement resulting recommendations. Other work to implement the plan may also lead to recommendations of additional amendments to policies or by-laws in order to meet the principles of the Plan.

18.2 Social Impact Management Framework

For years, many DTES residents have received substantial programs primarily aligned to economic, social and health needs, linked to sub-areas. Separate planning exercises have tried to address urgent calls for revitalization or heritage restoration without being able to facilitate cooperation between communities. Increased disparity between groups has seen increased divergence and estrangement in an area where there are no clear boundaries and where cooperation and interdependencies should exist. Growing calls for a Local Area Plan resulted in a change to the planning approach adopted in the past and this process included residents and groups representing a much broader perspective than in the past.

It is possible to change things and achieve greater cooperation across DTES if all work together and change the way things are done through more inclusive, transparent and innovative partnerships. There are many organizations, agencies, groups and individuals working to achieve improved conditions, deliver services and develop new accommodation, businesses and amenities. If we could find ways to cooperate better to achieve shared impact around the community assets (identified hearts and special places) then successful implementation of this plan could be the key to future change. The Social Impact Management Framework described below sets out the details of the implementation strategies to achieve this approach.

The DTES Social Impact Assessment (SIA) resulted in the creation of a set of Social Impact Objectives (see Chapter 1.0 - Introduction) which provide the foundation for the ongoing implementation of the plan and management of change in the area. These objectives centre on maintaining critical community assets, ensuring adequate health and social service provision, fostering inclusive economic development, encouraging good neighbour practices and socially sensitive development that does not significantly exclude or negatively impact the low-income community. Additionally, the SIA proposes ongoing mitigation and monitoring strategies as well as education and awareness tools for City staff and the

general public use (see section 18.7 below).

In order to achieve the Social Impact Objectives through the Local Area Plan, an implementation framework is proposed using four complimentary components: Community Asset Management, a Community-based Development Program (pilot), Regulatory Tools, and Good Neighbour Practices (see diagram below).

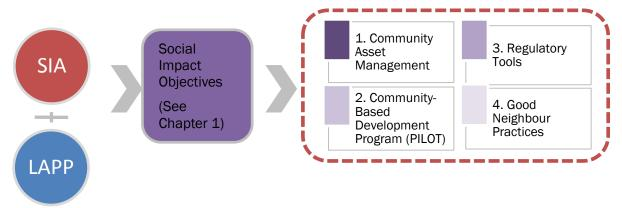


Figure 18.1 Key components of the Social Impact Management Framework

Component 1: Community Asset Management Program

Asset mapping exercises and community consultation held during both the SIA and LAP confirmed that there are over 90 community assets that are important to community quality of life in the DTES, including recreation facilities, housing, shelters, access to food, social services, health services, local retail, parks, gathering space, community gardens and cultural heritage supports. Other intangible assets were also identified such as sense of community, belonging, affordability, support and respect (for a list of asset categories see section 18.7 - Monitoring and Evaluation). Some of these assets are involved in the provision of the most basic of needs for low-income people, and therefore deemed critical. In total, there were 34 critical assets identified and they are from the categories Food—Retail, Food—Production, Food—Restaurant, Housing/Shelter, Other Retail and Social Services.

While having a focus on the assets which are important to low-income residents, it is also understood that all residents benefit from DTES assets. Accordingly, a community asset management program is proposed (focused in the CBDA) to monitor existing assets, ensure the retention or replacement of critical assets and create awareness about the importance of these assets to achieve a healthier neighbourhood.

A partnership approach will be established between DTES residents, communities, businesses, BIAs, private sector developers and governments to protect and manage critical assets. Where possible, enhancement of existing assets will be sought through new development and businesses coming into the area.

Elements of this implementation component will include:

- Further identification of physical and intangible assets and gaps.
- Descriptions and categories of community assets to highlight those deemed critical.
- Investigation and analysis of the adequacy of assets based on current needs and future population growth.
- Asset monitoring tools (see section 18.7 Monitoring and Evaluation)
- Implementation of strategies to close or fill asset gaps.
- Mitigation strategies to minimize effects of change over time.

- Asset management tools including advocacy, policies and regulations, provision of infrastructure/space and funding/grants.
- Education and awareness materials to raise the profile of critical assets.

- 18.2.1 Develop a Community Asset Management program (focused on the CBDA) to monitor existing assets regarded as essential for vulnerable groups living in the DTES, facilitate sustainable asset creation to fill identified gaps and create awareness in the community and across the city about the importance of these assets.
- 18.2.2 Perform further work to identify, categorize and define critical community assets including a retail and social service analysis to determine needs, gaps and opportunities.
- 18.2.3 Develop mitigation strategies to retain and/or replace critical assets where necessary.
- 18.2.4 Encourage partnerships between residents, businesses, developers and governments in managing the assets towards building the neighbourhood in terms of the vision of the DTES LAP.

QUICK-START ACTIONS

Community Asset Management Program

- Inventory City-owned space potentially available for asset retention.
- Assist in the creation of an SIA information, education and awareness package in partnership with the City and community associations.

Component 2: Community-based Development Program (Pilot)

Community consultation as part of both the SIA and the plan called for a more creative and innovative way of developing and conducting business in the DTES due to the complex social dynamics, diverse needs and the high proportion of vulnerable groups living in the area. Ideally, all new development and/or business proposals in the DTES would work towards achieving the Social Impact Objectives of this plan, particularly those in the Community-based Development Area (see Chapter 6 - Places).

In order to do this, applicants would ensure that consideration is given to the proximity and relationship of their proposed development or business to existing community assets (especially critical assets) and consider their possible protection or enhancement. Applications for major development (particularly rezoning) would be requested to increase or promote local sense of community and social cohesion between residents, newcomers and existing community members. Where possible, they would strive to make low-income residents feel included and minimize aspects that may make them feel excluded. Community consultation would also be undertaken regarding how proposals fit in the neighbourhood. If significant community concern is raised through this consultation, amendments to proposals would be considered and/or agreements should be developed to help mitigate areas of concern.

Accordingly, a Community-based Development Program (pilot) is proposed to help manage and evaluate future developments and ensure building a healthy neighbourhood for all residents. This program will lead to the preparation of management principles and guidelines to assist future development and business proposals. It will provide information to guide new developments and ensure they do not

directly interfere with low-income residents' ability to access or receive the basic needs and supports these assets provide—for example, low-cost or free food options, clothing resources, shelter, health/harm reduction services and social services. Staff will guide new developments and business applications in relation to the location of these assets and any associated impacts to them. This program will facilitate the enhancement of any existing assets through new development or businesses coming to the area where possible. It will also encourage social innovation to achieve healthy urban planning and development outcomes.

Working collaboratively to maximize opportunities and minimize any negative impacts is important for the future of all people living here and for the success of this program. Partners would include the development community, community advisory groups and City departments such as Planning, Development Services, Permits and Licencing, Housing Policy, Social Policy and Real Estate Services.

Elements of this pilot implementation program will involve:

- The creation and utilization of an evaluation tool such as a checklist and explanatory notes for new development and business applications in key sub-areas.
- Using internal City structures and review processes to evaluate new proposals (see diagram below).
- Regular meetings will be held between the DTES Management Group and various associations of residents, community groups and stakeholders in a community forum. These meetings would monitor implementation progress according to agreed indicators and the action plan (see also Section 18.6 below).
- Development management tools including education and awareness materials, incentives, policies and regulations, partnerships, and provision of infrastructure/space and/or funding/grants.

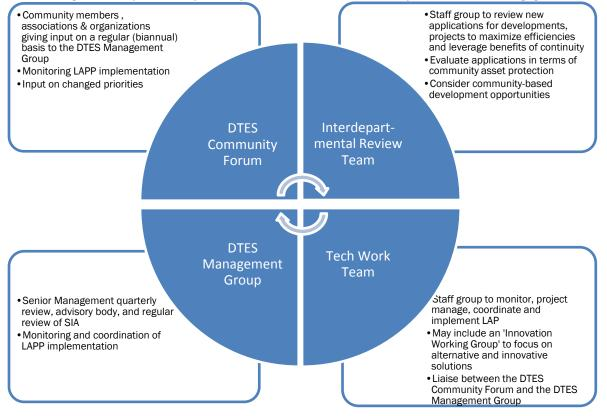


Figure 18.2 Post-Local Area Plan Internal Review Strategy

- 18.2.5 Develop a Community-based Development Program (Two year pilot) that fosters and encourages new developments to achieve more benefits for the low-income community and cause less negative impact, primarily in the Community-based Development Area.
 - Develop a checklist for all new development and business licence applications that guides applicants on how a proposal could meet the DTES Social Impact Objectives.
 - Create a suite of incentives to offer to new development and business licence applicants in exchange for incorporating elements in their proposals that would help the City achieve the DTES Social Impact Objectives.
 - Incorporate the use of a Community Forum involving community members, associations and organizations to give input on a regular basis to the DTES Management Team.
- 18.2.6 Investigate opportunities for partnerships with funding agencies and foundations to create innovative funding and incentive packages to implement the DTES Local Area Plan
 - Provide loans and/or grants for community-based development, including micro, green and social enterprises, social programs in heritage, wellbeing and youth development and local employment and social procurement.
 - Formulate funding criteria and priorities for access to innovative funding opportunities.

QUICK-START ACTIONS

Community-based Development Program (Pilot)

- Give an SIA information, education and awareness package to all new development applicants and business license applicants
- Set up and train an interdepartmental staff review team to assess new applications for developments, projects and businesses to maximize efficiencies, manage community assets and leverage benefits of continuity. Streamline DTES-related applications and include this group in the application review.
- Create a staff technical team to monitor, manage and implement the plan in conjunction with the proposed future community forum and other relevant stakeholders

Component 3: Regulatory Tools Component

The third component of the Social Impact Management Framework relates to the City's regulatory tools, such as by-laws, policies, and guidelines that govern land use and development, among other things. These regulatory tools support and ensure that new developments fit their specific context and contribute positively to community where they are located. In addition, the use of regulatory tools is how the City is able to coordinate efforts towards meeting city-wide goals and objectives.

With regard to the Social Impact Management Framework, the City will continue to look for new ways to use regulatory tools to support and implement the Social Impact Objectives and Healthy City Strategy (see Chapter 1). This will include the development of Social Impact Management Guidelines, which will be informed by the Community-based Development Program pilot mentioned above, and the amendment of policies and zoning related to fostering locally-serving retail areas.

18.2.7 Explore and develop new regulatory tools or amendments to existing tools that support and implement the DTES Social Impact Objectives and Healthy City Strategy.

Component 4: Good Neighbour Practices Program

Community consultation emphasized the need to enhance local economic development in the DTES while encouraging commercial/industrial developers and local businesses to be sensitive to the context within which they do business (respectful of surrounding scale, urban pattern, social and community needs). People also emphasized the need for affordable commercial spaces and locally-serving uses that do not significantly exclude the low-income community. The four BIAs in the DTES also expressed the desire to work collectively to maximize opportunities for economic development on a larger, more coordinated scale while maintaining each organization's autonomy and diverse interests. Overall, people wanted to see more good neighbour practices implemented in the community.

LAPP Committee Member Perspective:

This initiative "aims to create a healthier dialogue between low-income residents and businesses, old or new, build social capital, and deal with a range of issues regarding exclusion, inclusion, accessibility and encourages social impact hiring and purchasing through the creation of a "Good Neighbours" Charter and recognition program."

"Businesses need support in order to better understand their impacts in a low-income area like the Downtown Eastside. Residents similarly could benefit from support in understanding the opportunities that new businesses present in our community. The outcome of this project will be the creation of a decal and recognition program identifying charter member businesses that have gone through an appropriate, but not onerous, education, dialogue and work-shopping module that can help them to improve their understanding of social inclusion strategies and put them into practice. This would include better understanding of common mental health issues in the DTES and how to more effectively deal with a situation involving someone with a mental health or addiction barrier, the opportunities they have as businesses to incorporate socially inclusive items or services that are affordable to lower income residents, and knowledge of the supports available to them as businesses to hire and retain residents from the area, including residents with barriers to traditional employment."

--Wes Regan (LAPP committee member and executive director of Hastings Crossing BIA)

Ideally, all residents, associations, organizations and businesses (particularly in the Community-based Development area) in the DTES would work towards achieving the Social Impact Objectives of this plan. In order to do this, new development and business proposals would try to ensure that they fit the DTES neighbourhood context and also offer locally-serving uses and not exclude, displace or negatively impact the low-income community or affect community assets without making provision for their relocation or replacement. Local businesses and communities would also work together to promote inclusion and belonging for all residents.

Partnerships are the key to creating a more neighbourly community. DTES community members, residents, community associations and organizations, non-profit agencies, BIAs, businesses and property owners all need to make this work. Elements of this implementation component will include:

- Education, sensitivity and awareness tools
- A DTES Community Charter

- Good Neighbour Agreements
- A BIA Good Neighbour Accreditation program
- Networking and community-bridging opportunities
- Support for new businesses coming to the neighbourhood

- 18.2.8 Develop a Good Neighbour Practices program to support local business, bridge the local resident community with the local business community, maximize opportunities to leverage community benefits from these connections and promote inclusive community economic development
 - Support the DTES BIAs and community group (see Section 18.3) to create a Good Neighbours Charter and recognition program.

QUICK START ACTIONS

Good Neighbour Practices Program

- Conduct research on best practices related to Good Neighbour Practices and the types of tools used to implement them.
- Work with the BIAs, residents, and other stakeholders to integrate the lessons from the SIA into a set of Good Neighbour Practices that can be used to achieve the Social Impact Objectives.

18.3 Community and Stakeholder Partnerships

The strength of this plan lies in many hands and accordingly, an integrated approach, multi-sectoral arrangements and partnerships will be crucial (see diagram below). Implementation will require

involvement of community members, associations, organizations, various institutions including the federal government, the provincial government, the private sector, nonprofit agencies, School Board, and Park Board.

Recognizing that at the end of the plan process the LAPP committee will be dissolved. Members of the LAPP committee have indicated the desire to establish broader community partnerships or associations to assist with monitoring and implementing the Local Area Plan. The City hopes such associations, if established, could comprise representative members across the DTES (including residents, BIAs, non-profit agencies, interest

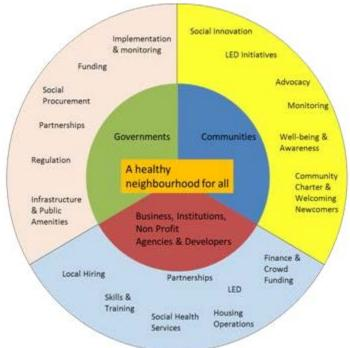


Figure 18.3 Multi-sectoral arrangements and partnerships

groups and associations) and could leverage appropriate funding from a variety of sources to sustain their activities.

Policies

- 18.3.1 Support initiatives by representative groups, organizations and agencies to form associations in the DTES to assist with monitoring implementation of the Local Area Plan and engage in additional community based initiatives to assist improving the quality of life for all residents in the area.
 - Investigate best practices in other cities to provide lessons on how to ensure sustainable community development through meaningful community engagement and partnership arrangements

18.4 Public Benefits Strategy

A Public Benefits Strategy for the DTES is provided in Chapter 17. A major component of the strategy is the identification of existing facilities and infrastructure in need of renewal, as well as the identification of existing deficiencies and/or need based on anticipated population growth. The strategy is key to the implementation of this plan.

The strategy sets out a high-level estimate of costs for the identified public benefits for the first 10 years of the plan, as well as the potential costs for the balance of the thirty year planning period. These costs will be integrated into the City's overall capital program (10-year strategic outlook, three-year plan, and one-year budget), and will act as a guide for the City (including City Council, Parks Board, and Library Board) in making future decisions on the allocation of funding to public benefits and infrastructure in the DTES over the next 30 years.

18.5 Single Room Occupancy Hotel (SRO) Strategy

Also proposed for implementation through the plan is the development of an SRO Strategy. The objective of this strategy will be to focus on improving conditions in existing SRO hotels, in advance of full one-for-one replacement which requires significant senior government funding.

The strategy will build on the work of the SRO Task Force and the SRO tenant demographic survey and will include proposed amendments to the SRA by-law and other policies to improve SRO conditions while maintaining affordability. Additional detail regarding this strategy and other aspects related to housing in the DTES can be found in Chapter 9 – Housing.

18.6 Action Plan 2013-2043

The final and most crucial element of implementation is the Action Plan. The plan has nine areas of focus for implementation (as shown on the diagram below) linked to the contents of the various chapters in this document. Within each area are the main activities that need to take place over the next thirty years in order to achieve the goals of the plan.



Figure 18.4 Downtown Eastside Local Area Plan focus areas for action

Identified actions can be implemented in the short-term (within 10 years) and in the medium-term to long-term (within 30 years). Additionally, there are actions that can take place within the next three years. These are described as "Quick Starts", and are aimed at addressing those community concerns and interests raised through the planning process where immediate action is needed and improvements could be realized right away.

TIMEFRAMES		
Quick Starts	within 3 years	(QS)
Short-Term	within 10 years (S)	
Medium/Long-term	within 30 years (M/L)	

The quick start, short-term, medium-term and long-term actions for implementation are outlined below according to the nine focus areas of the plan.

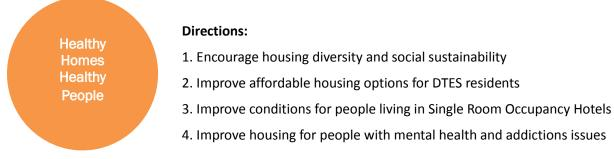


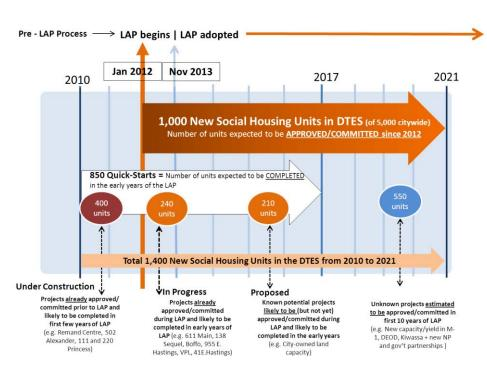
Directions:

- 1. Enhance sense of inclusion, belonging, and safety for all residents, prioritizing the health and well-being of women, children, seniors, and culturally-diverse groups
- Decrease child vulnerability from 50 percent to 15 percent
 Improve access to affordable, nutritious, and culturallyappropriate foods
- 4. Increase access for all residents to health, social, and

ACTION	TIMEFRAME	STAKEHOLDERS
 Continue to prioritize that the safety of women, children, seniors, and culturally-diverse groups through well-designed spaces and inclusive programs 	M/L	COV, Non-profits, Community Groups
Decrease child vulnerability from 50% to 15%	M/L	COV, VCH, VSB, Non- profits
• Create 292 new childcare spaces for children aged 0-12 years of age	L	COV, VCH, VSB, Non- profits
 Prepare a renewal strategy to identify and prioritize the expansion, relocation, and/or renewal of social facilities and non-profit community space 	S	COV, Park Board, Non-profits
 Continue to expand access to affordable, nutritious, and culturally-appropriate foods for residents 	S	COV
 Attract and retain food-related nonprofit organizations and small businesses to be viable within the DTES 	M/L	COV, Non-profits, Community Groups
• Enhance residents sense of safety, inclusion and belonging, including implementing actions from the City's Task Force on Sex Work and Sexual Exploitation and Missing Women's Inquiry	QS	COV, Community Groups, VPD, Senior Governments







*Refer to Chapter 9

Figure 18.5 Housing timeline

ACTION	TIMEFRAME	STAKEHOLDERS
 Address urgent social housing need. Create 850 new social housing units in first 5 years. 	QS	CoV, private developers, Streetohome, non-profits, senior governments
 Increase affordable housing options for all residents in the DTES, including social housing (1,400 in the first 10 years), income supplements (1,650 in first 10 years), secured market rental housing (1,650) and affordable homeownership options. 	S	CoV, private developers, Streetohome, non-profits, senior governments
 Increase affordable housing options in neighbourhoods outside the DTES (including social housing, supportive housing/scattered 	S	CoV, Streetohome, private developers, non-profits, senior governments

sites, income supplements and market rental and homeownership units).		
 Develop a strategy to leverage an expanded and targeted DTES rent subsidy program linked to the scattered site initiative. 	QS	CoV, Province
 Improve condition and quality of 1,900 SROs including upgrades to buildings and units. 	S	CoV, Province, VanCity public and private owners /operators
Offer grants to non-profits to upgrade SROs while maintaining affordability	QS	CoV, non-profit operators
• Continue working with the Residential Tenancy Branch to improve tenant/landlord relations.	QS	CoV, Residential Tenancy Branch, a non-profit
• Amend the SRA By-law and clarify the fee Council can attach to an SRA permit.	QS	CoV
 Improve housing and service options for people with mental health and addictions issues (1,300 scattered sites, 1,100 enhanced supports in BC Housing SROs, and 150 new residential beds in first 10 years). 	S	CoV and the Province (Ministry of Health, Vancouver Coastal Health, Provincial Health Authority and Providence)
• Explore creative financing using a 'cost-benefit' approach for scattered supportive housing sites.	QS	CoV, non-profits, senior governments Streetohome



Directions:

1. Retain local business

- 2. Attract new business
- 3. Enhance local-serving retail
- 4. Encourage inclusive local employment

ACTION	TIMEFRAME	STAKEHOLDERS
 Investigate regulatory changes and building code modifications to accelerate small conversions and renovations of business premises (especially in older buildings that are costly to maintain) to allow business owners who wish to make physical improvements. 	QS	COV
 Work with the four Business Improvement Associations to create a neighbourhood-wide business 	QS	COV, BIAs

characteristics survey.		
 Work with VEC and BIAs to attract suitable new enterprises with retail strategies 	QS	VEC, BIAs, COV
• Use City-owned properties, affordable leases, and revitalization tax supports to provide affordable goods and services to the area.	QS	COV
 Undertake a study of vending alternatives and the establishment of neighbourhood market-selling facilities. 	QS	COV, BIAs, Community Groups
 Assist BIAs to enhance the local business environment and attract new businesses at a ten-year target rate of 3 to 5% growth 	S	COV, BIAs
• Achieve a 50% reduction in vacant storefronts through the development of retail strategies	S	COV, BIAs
 Establish new neighbourhood retail centres (e.g. focus areas of Powell Street (Japantown), Hastings Crossing, Main Street and Hastings East) to serve local needs 	M/L	COV, BIA's
 Increase local employment (a target of at least 1,500 jobs over 10 years) encouraging inclusive local hiring opportunities 	S	COV, BIA's
 Facilitate social and green enterprise practices and innovative business methods to achieve Social Impact objectives and Greenest City Action Plan objectives 	S	COV, BIA's
 Innovate and support opportunities for market-selling, small business and micro-enterprise opportunities for DTES residents to build the survival economy 	M/L	COV, Community Groups, Non Profits
 Identify, secure and maximize economic/business assets that serve the low-income community (particularly in the CBDA) 	S	COV
 Promote a social procurement policy for the DTES in partnership with key stakeholders 	M/L	COV
 Work with developers to allocate affordable space for important community assets and social enterprises (especially in the CBDA) 	S	COV, Developers
 Ensure the regulatory environment and city infrastructure maximizes opportunities for industrial lands 	S	cov
• Support a permanent location for the DTES Street Market for safer survival vending, and opportunities for sale of locally-produced arts and crafts.	QS	COV, Community Groups, Non-Profits, Residents

Improved
Transportation
Infrastructure
& SafetyDirections:1. Safe & convenient walking infrastructure
2. Expanded cycling facilities & connections
3. Improved transit facilities & service
4. Efficient goods movement & loading facilities

*Refer to Chapter 11

ACTION	TIMEFRAME	STAKEHOLDERS
 Upgrade streets and sidewalks to make walking more convenient and safe, especially for seniors and residents with mobility challenges 	M/L	COV
 Add walking and cycling routes and connections with improved comfort and safety 	M/L	COV
 Prioritize transit and transit amenities for bus passengers 	M/L	Translink and COV
 Support the local economy through more efficient goods movement and loading facilities 	M/L	COV

Directions:

1. Improved arts & culture facilities

Arts & Culture

- 2. Art in public spaces
- 3. Increased opportunities for the creative economy

ACTION	TIMEFRAME	STAKEHOLDERS
 Stabilise key existing physical assets and secure ownership in public domain 	М	Government, Arts & Cultural Community, Private Sector
 Retain/create flexible multi-use neighbourhood spaces such as studios, offices, rehearsal/production and indoor/outdoor space 	М	Government, Arts & Cultural Community, Private Sector
Pursue opportunities for co-location or shared	M to L	Government, Arts &

cultural spaces, and for sharing resources and services		Cultural Community, Private Sector
 Encourage opportunities for public art to engage with and reflect the neighbourhood and wherever possible, involve neighbourhood- based artists. 	S	COV, Arts & Cultural Community
 Strengthen artists' entrepreneurial capacity and skills 	S	Government, Arts & Cultural Community, NGOs
 Explore enhanced opportunities for artists to sell their artwork on City and Park Board property 	S	COV and Park Board

Directions:

1. Better public heritage awareness

Celebration of Heritage

Support community heritage initiatives Broader heritage values

4. Enhanced tools and partnerships to conserve heritage resources

ACTION	TIMEFRAME	STAKEHOLDERS
 Support community efforts to recognize Aboriginal heritage and the Salish Sea Civilization concept 	QS	COV and Aboriginal Groups
 Support community initiatives raised and noted in the <i>Historical and Cultural Review - Powell</i> <i>Street (Japantown)</i> document, such as raising the stature of the Japanese-Canadian heritage, applying for designation of the Vancouver Japanese Language School and Hall site as a National Historic Site of Canada, Prepare a Statement of Significance for the 	QS S-M	COV and community groups
Powell Street (Japantown) area and its character buildings.		
 Initiate the work on updating the Vancouver Heritage Register. 	QS	COV
Create a framework and business plan for a Chinatown Society Building Grants Program	QS	COV
Implement the Council approved "Chinatown Neighbourhood Plan and Economic Revitalization	QS	COV, VEC and community

Strategy" in the context of heritage.		groups
 Identify, preserve and improve places with social and cultural meaning to the community, such as CRAB Park, Gastown, Pigeon Park, Oppenheimer Park, Powell Street (Japantown), Chinatown, Strathcona, historic lane ways and alleys. 	M to L	COV, Park Board and community groups
• Support community efforts to identify, conserve and celebrate tangible and intangible Aboriginal heritage	S to M	COV and Aboriginal Groups
 Support preservation and rehabilitation of the Chinatown Society heritage buildings as cultural anchors 	M to L	COV and Community groups
Update the Vancouver Heritage Register to reflect broader heritage values	S to M	COV
 Review, extend and expand the Heritage Building Rehabilitation Program (HBRP) and Heritage Façade Rehabilitation Program (HFRP) to other parts of the DTES (i.e. Powell Street (Japantown)). 	M/L	COV
• Enhance social housing proposals by applying heritage incentive programs to rehabilitate heritage buildings, in particular SROs and the Chinatown Society heritage buildings	M/L	COV

Improved Safe & Accessible Parks & Open Space

Directions:

- 1. Improved & expanded parks & green space
- 2. Improved commercial streets
- 3. New & enhanced plazas & parklets
- 4. Additional & healthier street trees

ACTION	TIMEFRAME	STAKEHOLDERS
• Convert over-paved or under-used areas into mini-parks or plazas where possible.	QS	Park Board
 Review existing street trees to fill gaps and replace ailing trees, and prioritize planting new trees in areas with few or no existing street trees. 	QS to S	Park Board

Make existing parks more useable by adding new features	QS	Park Board
• Enhance the public realm to improve walkability, and reinforce the distinct identity of historic areas	QS	COV
 Create new gathering spaces by reallocating road/laneway space and as part of new development 	M/L	COV and Park Board
 Improve existing and new opportunities for community access and programming in plazas and gathering spaces, and encourage community stewardship 	S	COV and Park Board
• Ensure gathering spaces have infrastructure, (e.g. water, power, lighting, etc.) to support programming	M/L	COV and Park Board
 Rehabilitate Blood Alley Square/Trounce Alley in conjunction with adjacent development 	S	COV
Pursue public access to the former CPR right- of-way to enhance walkability and public amenity	М	COV
Explore opportunities to improve access to CRAB Park	М	COV



Directions:

- 1. Reflect the diversity of neighbourhoods
- 2. Safe and accessible spaces and places

*Refer to Chapter 6 & 7

ACTION	TIMEFRAME	STAKEHOLDERS
 Undertake improvements to Water Street and Maple Tree Square, including the public realm, pedestrian, cyclist, and traffic safety, and introduce amenities for community programming and celebrations. 	S	COV
 Encourage the revitalization of laneways through temporary installations and development opportunities. 	QS	cov

 Support strategic public realm improvements to enhance and improve public realm safety, quality, and amenity, particularly for vulnerable populations. 	S	COV
 Work with the community to prepare a "Hastings Street Urban Design Framework", including developing Urban Design Guidelines (for Gore Avenue to Clark Drive) and a public realm plan (Richards Street to Clark Avenue). 	QS	cov
 Work with the community to prepare a "Kiwassa Urban Design Framework", including developing Urban Design Guidelines and a Public Realm Plan. 	QS	COV
 Develop a Powell Street (Japantown) Revitalization program and public realm plan. 	S	COV



Directions:

1. Management of social impacts from development

2. Monitoring of critical community assets

3. New mixed-use / mixed-income neighbourhoods

*Refer to Chapter 6, 7 & 18

ACTION	TIMEFRAME	STAKEHOLDERS
 Implement the Social Impact Management Framework to protect and enhance identified community assets, and manage neighbourhood change to provide benefits and opportunities for local residents 	QS	COV, BIAs and Community Groups
 Amend land use and development policies and by-laws to support plan implementation. 	QS	COV

18.7 Monitoring and Evaluation

Over the thirty year time frame, the implementation strategies will be monitored, evaluated and updated regularly as part of the plan implementation process. This will involve monitoring and evaluating the status of community assets, how the targets of the plan are met, the effects of change and development on low-income and vulnerable residents through Social Impact Indictors (described

later in this section) and overall achievement of the Action Plan (refer to 18.6). The review will also address new opportunities or priorities that may develop in the future and consideration will be given to making amendments to the plan to adapt to these changes.





The following asset categories could be monitored regularly to help determine the extent to which neighbourhood change and development is impacting low-income residents in the DTES. Further work will be undertaken to monitor assets that are more intangible.

Theme	Asset	Data Source
	Market Housing	City of Vancouver
Housing	Non Market Housing	City of Vancouver
nousing	Market SROs	City of Vancouver
	Non Market SROs	City of Vancouver
	Social Enterprise	Tbd, potential research project with students
Livelihoods	Street markets	Tbd
	Org's funding volunteers	Tbd
	Parks	City of Vancouver, Parks
Places	Plazas	Tpd with City of Vancouver and Parks
riaces	Toilets	City of Vancouver, Engineering, 2012
	Heritage Buildings	City of Vancouver
Well Being	Library	City of Vancouver

Learning,	Community Centre	City of Vancouver
Care	Childcare spaces	Westcoast Childcare Resources
	Childcare centres	Westcoast Childcare Resources
	Low cost, free food	VCH
Well Being	Community Kitchen	City of Vancouver
Food Access	Community Garden plot	City of Vancouver
1000 Access	Orchard	City of Vancouver
	Farm	City of Vancouver
Well Being	Physicians/clinics	City of Vancouver Business Licences
Health &	Dentists	City of Vancouver Business Licences
Social Services	Pharmacies	City of Vancouver Business Licences
	Hospice	VCH
Well Being	Community spaces, places	Tbd
Inclusion,	Spiritual spaces	Tbd
Belonging	Artists community space	Tbd with City of Vancouver Cultural Services

Table 18.1 Asset Monitoring

The following targets outlined in this plan will also be reviewed at least every three years:

Area	Target
Housing	 3,000 units of secured market rental housing 8,850 units of new affordable homeownership 4,400 new social housing units inside the DTES 3,350 social housing units outside the DTES 1,650 rent subsidies 2,200 upgrades to single-room occupancy (SRO) units 1,900 scattered supportive housing sites
Local Economy	 Retention of 2800 existing businesses 3-5% growth in business Reduction in empty storefronts 3,500 employment opportunities Two new affordable grocery stores
Well-Being	 148 age 0-4 childcare spaces 144 age 5-12 childcare spaces

Impacts identified through the SIA process will also be monitored through a set of indicators developed to track impact areas and the effect and/or benefits of development on low-income residents and the community over time. The following indicators will be monitored every three years in a parallel process with the DTES LAP implementation strategy updates, to determine the extent to which neighbourhood change and development is impacting low-income residents in the DTES.

Theme	Indicator	Frequency	Geography	Data Source
	AFFORDABILITY	Annual	DTES	
	- Homelessness			- Homeless Count
	 Income assistance cases (including Disability Benefits, 			 Ministry of Social Development and Social Innovation Low-Income Housing Survey, BC
	pensions)			Housing
	- SROs at shelter component of Income Assistance			 City of Vancouver BC Housing & Ministry of Social
Housing	- Social Housing at shelter component of Income Assistance			Development and Social Innovation
	- Rent Subsidies			
	CONDITIONS	Annual	DTES	
	- SRO Upgrades			 CoV grants, Council Reports (SRA By- law), BC Housing
	SUPPORTS - Supportive Housing - Scattered Sites	Annual	DTES	 CoV Housing Tracker/Report Card Vancouver Coastal Health, BC Housing
	Development Permits	Annual	DTES	- CoV Development Services and Planning
Development	Land and Improvement Values	Annual	DTES	- British Columbia Assessment Agency
	Standardized Mortality Ratio	Annual	DTES LHA	Vancouver Coastal Health
Wellbeing	Reported Crime	Annual	DTES	Vancouver Police Department
	Early Development Index	Every three years	Strathcona Local Area	UBC Human Early Learning Partnership (HELP)

Many indicators already exist and a baseline dataset is available for 2013 (refer to the DTES SIA Study). Other indicators which are more difficult to measure (where no data source currently exists) will be included in future updates as reliable data becomes available and tracking systems are developed. It is hoped that future updates would include indicators on affordable retail and retail mix in the DTES in order to monitor changes to the retail composition of the shopping streets – particularly in the Community Based Development Area (see Section 6.4).

Finally, the achievement of the Action Plan is an essential part of measuring this plan's success. The outcomes on specific actions and policies will be assessed regularly and reported back to the community.

19.0 Acknowledgements

Many people representing local residents, community organizations, institutions and stakeholder partners invested substantial time, energy, insight and expertise into preparing this plan. This commitment to the future wellbeing of the local area is sincerely appreciated and acknowledged with gratitude on behalf of the City and the communities involved. The following people and organizations are recognized for their exceptional dedication, without which the planning process would not have been achieved.

Downtown Eastside Local Area Planning Process Committee

At the direction of Council, the LAPP committee was co-chaired by representatives of Building Community Society and Downtown Eastside Neighbourhood Council, which enabled a very diverse group of stakeholders around the table to work with each other and City staff in a remarkable process. Members of the committee consisted of representatives from:

- Aboriginal Front Door Society
- Aboriginal Life in Vancouver Enhancement (ALIVE)
- Building Community Society (BCS)
- Carnegie Community Centre Association (CCCA)
- Chinese seniors, Downtown Eastside Neighbourhood Council (DNC)
- Downtown Eastside Power of Women (POW)
- Downtown Eastside Women's Centre
- Gallery Gachet
- Gastown Business Improvement Association
- Hastings Crossing Business Improvement Association
- Powell Street Festival Society/Japanese Language School and Hall
- Strathcona Business Improvement Association
- Strathcona Elementary Parent Advisory Committee
- Strathcona Residents Association
- Survival Sex Workers
- Vancouver Area Network of Drug Users (VANDU)
- Vancouver Chinatown Business Improvement Association
- Vancouver Chinatown Revitalization Committee (VCRC)
- Vancouver Urban Core Community Workers' Association (VUCCWA)
- Western Aboriginal Harm Reduction Society (WAHRS)
- Representatives of low-income and middle income residents at-large

Community Groups, Stakeholders, and Other Organizations

A large number of stakeholder organizations assisted with input into the planning process, including representatives from:

- Atira Women's Resource Society
- Carnegie Community Centre
- HAVE Culinary Training Society
- Inner City Neighbourhood Coalition (ICNC)

- Portland Hotel Society (PHS)
- Pidgeon Savings Bank
- Potluck Café
- Ray-Cam Co-operative Centre
- Strathcona Community Centre
- StreetoHome
- United Gospel Mission (UGM)
- Vancouver Film School (VFS)
- Vancouver Native Housing Society
- Vancouver Public Library Carnegie Branch
- ...and the innumerable Arts and Cultural, Housing, and Social and Health service providers.

City-wide Groups, Stakeholder and Other Organizations

- BC Housing
- British Columbia Institute of Technology (BCIT)
- Capilano University
- Heritage Vancouver
- Simon Fraser University (SFU)
- University of British Columbia (UBC)
- Urban Development Institute (UDI)
- VanCity Credit Union
- Vancouver Board of Trade
- Vancouver Coastal Health
- Vancouver Community College (VCC)
- Vancouver Economic Commission (VEC)
- Vancouver Foundation
- Vancouver School Board (VSB)

City Advisory Agencies, Boards and Committees

- Active Transportation Policy Council
- Chinatown Historic Area Planning Committee
- Gastown Historic Area Planning Committee
- Seniors Advisory Committee
- Urban Design Panel
- Vancouver City Planning Commission
- Vancouver Heritage Commission

City Council Liaisons

- Councillor Andrea Reimer
- Councillor Tony Tang

City Staff

General Manager of Planning and Development: Brian Jackson

Downtown Eastside Local Area Plan Project Team: Tom Wanklin (Lead Planner), Tanya Fink, Wesley Joe, Tanis Knowles-Yarnell, Kevin McNaney, Bonnie Ma [Previous team members: Eugene Boulanger, Allison Dunnet, Kira Gerwing, Camilla Lade, Jonathan Taylor]

Staff Team: Debbie Anderson Eng, Mike Anderson, Wendy Au, Elaine Ayres, Jim Bailey, Joshua Bassett, Kirsten Behler, Abigail Bond, Matthew Bourke, Fergal Broderick, Cathy Buckham, Alina Cheng, Grace Cheng, Chris Clibbon, Andy Coupland, Marco D'Agostini, Thomas Daley, Jim De Hoop, Michel Desrochers, Cory Dobson, Danica Djurkovic, Tilo Driessen, Douglas Durand, Nancy Eng, Dan Garrison, Jacqueline Gijseen, Aaron Grill, John Grottenberg, Maureen Gulyas, Hugo Haley, Marten Hansen, Mark Hartman, Scot Hein, Matt Holm, Dianna Hurford, Ingrid Hwang, Michael Irvine, Zlatan Jankovic, Liz Jones, Vanessa Kay, Catherine Kinahan, Angela Ko, Lon LaClaire, Lisa Leblanc, Wendy LeBreton, Joseph Li, Kieran McConnell, Peter Marriott, Celine Mauboules, Tamsin Mills, Vickie Morris, Neal Peacocke, Thien Phan, Hayley Rowlands, Nicola Sharp, Jennifer Sheel, Paul Storer, Holly Sovdi, Jesse Tarbotton, Tracy Vaughan, Jayson Walker, Harv Weidner, Jennifer White, Ethel Whitty, Donny Wong, Mary Clare Zak

Interns

Daniel Iwama, Edmund Ma, Carmut Me, Jeremy Stone, Sandra Vigil Fonseca, Chelsey Wesley

Consultants

Lori Brown (Mcllhargey/Brown Associates Ltd.), Blair Erb (Coriolis Consulting Corp.), Webb Yu (Oriental Type and Graphics)

Photography

Inner cover Wesley Joe

Page 4 Tanya Fink

Page 8 Top: Josh Basset Bottom: Bonnie Ma

Page 9 Top: Tanya Fink Bottom: Ernie Stelzer

Page 10 Top: Jay Black Bottom: Helen Ma

Page 15 Top: City of Vancouver Bottom: Bonnie Ma

Page 18 Eugene Boulanger Page 23 Wesley Joe

Page 26 Top: City of Vancouver Bottom: Andrew Leung

Page 28 Nancy Cheung

Page 29 Andrew Leung

Page 30 Top: Alysia Sluga Bottom: Andrew Leung

Page 32 City of Vancouver

Page 35 Top: Vancouver Archives Middle: City of Vancouver Bottom: Bonnie Ma Page 36 Andy Coupland

Page 42 Wesley Joe

Page 44 Andy Coupland

Page 48 City of Vancouver

Page 49 Josh Basset

Page 58 Middle right: Perkins+Will Bottom left: Henriquez Partners Bottom right: Josh Basset

Page 60 Josh Basset

Page 196

Page 61 Left: Josh Basset Right: Scot Hein

Page 63 Scot Hein

Page 64 Scot Hein

Page 67 Josh Basset

Page 69 Josh Basset

Page 70 Josh Basset

Page 79 City of Vancouver

Page 81 City of Vancouver

Page 84 City of Vancouver

Page 106 Strathcona BIA

Page 107 City of Vancouver

Page 108 Middle: Ernie Stelzer Bottom: Andy Coupland

Page 109 Gastown BIA

Page 110 City of Vancouver

Page 111 Ernie Stelzer Page 112 Ernie Stelzer

Page 113 Camilla Lade

Page 114 Tanya Fink

Page 116 Ernie Stelzer

Page 117 Bonnie Ma

Page 118 Ernie Stelzer

Page 120 Top: Ernie Stelzer Bottom: Bonnie Ma

Page 122 Vancouver Park Board

Page 123 City of Vancouver

Page 124 Middle left/centre/right: Vancouver Park Board Bottom right: David Lewis

Page 125 Top: Vancouver Park Board Bottom: Krisztina Kassay

Page 126 Vancouver Park Board

Page 128 City of Vancouver

Page 129 Wesley Joe Page 130 Wesley Joe

Page 131 Wesley Joe

Page 134 Maxime Cry-morton

Page 135 City of Vancouver

Page 136 City of Vancouver

Page 137 Maxime Cry-morton

Page 138 City of Vancouver

Page 139 Tamsin Mills

Page 141 Top: Tamsin Mills Middle: Josh Basset

Page 142 Allan Moors

Page 145 Augusto Yep

Page 146 Top: Allan Moors Bottom: Augusto Yep

Page 155 City of Vancouver

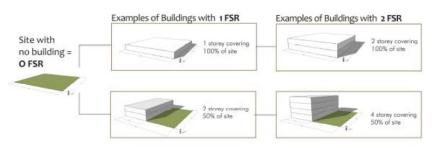
Page 156 City of Vancouver

Page 161 City of Vancouver

Glossary	
Aboriginal	People who identifying with at least one Aboriginal group, that is, North American Indian, Métis or Inuit, and/or those who reported being a Treaty Indian or a Registered Indian, as defined by the Indian Act of Canada, and/or those who reported they were members of an Indian band or First Nation.
Affordable Housing	Affordable housing refers to housing provided by the City, government, non-profit or private partners along the entire housing continuum (ownership, private rental and social housing). The degree of housing affordability results from the relationship between the cost of housing and household income.
Artist	These are people whose occupations include actors and comedians; artisans and craftspersons; authors and writers; conductors, composers and arrangers; dancers; musicians and singers; other performers; painters, sculptors and other visual artists; and producers, directors, choreographers and related occupations.
Assertive Community Treatment (ACT)	Assertive Community Treatment (ACT) provides flexible, comprehensive and customized services to individuals with mental illness and/or addiction and who have multiple complex needs. These services include but are not limited to crisis intervention, psychiatric treatment, addiction treatment, employment services, peer supports, and recreation training. The primary goal of ACT is recovery through community treatment and rehabilitation, preventing high use of emergency or crisis services.
Community Amenity Contribution (CAC)	These are voluntary in-kind or cash contributions provided by developers when additional development rights are granted through the rezoning process (see Rezoning). CACs can help address the increased demands new residents and/or employees can have on City facilities. CACs are used to fund community centres, libraries, parks, and other community spaces.
Cultural Worker	These are people in creative, production, technical and management occupations in the areas of broadcasting, film and video, sound recording, performing arts, publishing, printing, libraries, archives, heritage, architecture and design.
Density	This is how much area (square metres or feet) is in a building, relative to the size of the site on which the building is located. It is often described as a ratio (see Floor Space Ratio).
Development Cost Levy (DCL)	These are growth-related fees on all development to fund parks, childcare facilities, social housing, and engineering infrastructure.
Development Permit	The process through which a property can be approved for development under current zoning. In Vancouver, the Development Permit Board or the Director of Planning can choose to approve, refuse, or change Development Permits.

Flood ConstructionThis refers to the minimum elevation of the underside of a floorLevelsystem, or of the top of a concrete slab of a building which is used or
may be used for habitation, business or for the storage of goods which
may be damaged by flood water.

Floor Space Ratio (FSR) This is a measurement of a building's total area relative to the area of the site on which it is located. For example, a building with a density of 2 FSR has a built area equal to twice that of the land on which it is located.



Height	This is how tall a building is from the ground to its highest point. In Vancouver, one storey (or floor) in a building is usually about 3 metres (10 feet) high. A typical building on East Hastings Street is about 5 storeys or 15 metres (50 feet). The maximum building height is stated in a zoning schedule (see Zoning). It may also include a range with an outright height and an option for additional height at the discretion of the Director of Planning if certain conditions are met.
Hierarchy of Modes	The City's Transportation 2040 plan defines a clear hierarchy of travel modes, with walking being the highest priority, followed by cycling, transit, taxis and shared vehicles, and then the private car.
High-capacity Transit	Any form of transit that carries more people and typically provides faster, more frequent service with fewer stops than a local bus service
Housing First Approach	This approach involves providing homeless people who have mental health and/or addiction issues with immediate access to subsidized housing, together with supports. Key principles includes no conditions on housing readiness, housing choice, individualized support services, harm reduction, and social and community integration.
Informal Economy	Economic sectors that are not taxed or monitor and at times discouraged. It includes work such as binning and vending.
Intergenerational Housing	Intergenerational housing refers to housing projects that address the cultural, collective and individual housing and support needs of multiple generations as they move through various life cycles. Intergenerational housing may include various types of housing within one project – from independent, supported or assisted living for singles to family housing units. The focus of intergenerational housing is to promote a strong sense of cultural inclusion and belonging, safety, healthy communities and opportunities for both formal and informal support networks within a housing context.

Low Income	 There are multiple measures of low income, including: Low Income Cut Off (LICO): Relative measure of low income status. Describes a household that spends over 20 percentage points on a median goods basket. Low Income Measures (LIM) varies by family size, community size and tax. Low Income Measure (LIM): Relative measure of low income status. Describes a household that learns less than half of median income. Market Basket Measure (MBM): Absolute measure of low income status. The disposable income needed for a basket of goods.
Low Income Household	Determined by Statistics Canada as those households that qualify for Low Income Cut-off (LICO). LICO is the income level below which a family spends 20 per cent more of its income on necessities (food, shelter and clothing) than the average family does.
Mode of Transportation	This is the way a person gets around the city. Examples include walking, cycling, taking public transit, riding in a taxi, sharing a ride with someone, or driving.
Neighbourhood Energy Connectivity	Building design strategies required of developers in anticipation of future building connection to a Neighbourhood Energy System. These are described in detail in the City's Neighbourhood Energy Connectivity Standards Design Guidelines (January 2014).
Neighbourhood Energy Systems (NES)	Shared infrastructure platforms which provide heating and/or cooling infrastructure for multiple buildings, and are most suitable in dense urban areas. NES provide the utility business model and economy of scale necessary to make use of a variety of renewable energy resources that are often not available or affordable to implement in individual buildings.
Public Art	This refers to artwork in any media that is made to engage with the public realm, usually outside and accessible to all.
Public Benefit Strategy (PBS)	A PBS provides strategic direction for future investments in the community over the long term. It includes six key areas that support livable, healthy and sustainable communities: community facilities, parks and open spaces, affordable housing, public safety, transportation and utilities.
Public Hearing	This is a meeting of City Council where members of the public can express their opinion on an issue prior to Council making a decision. A Public Hearing is a legal requirement for rezonings and by-law amendments.
Rezoning	This is the process through which development can be approved at a greater density or height than allowed under current zoning. City Council can approve, refuse, or amend rezonings after a Public Hearing.

Secure Market Rental Housing	Secured market rental housing means a development, or part of a development, used only as market rental housing with an attached covenant or housing agreement registered against title restricting its use to market rental housing for the longer of 60 years or the life of the building, or for such other term as may be agreed upon by the city and the owner.
Single Room Accommodation (SRA)	The term Single Room Accommodation (SRA) is based on a City by-law. Adopted in 2003, the SRA by-law designate as SRAs, all rooms in rooming houses and residential hotels in the Downtown Core, as well as all non-market housing with rooms or studio units less than 320 feet. So the term "SRA" is more encompassing and inclusive than "SRO" because it also includes small self-contained units, whereas an "SRO" refers to a single, 10x10 foot room without kitchen or bathroom. It should be noted that the SRA By-law includes buildings and rooms that had been closed due to fire or other reasons, as these rooms could re-open.
Single Room Occupancy (SRO) Hotels	SROs were built in the early 1900s to provide transitional housing largely for men working in the resource industries. A typical SRO room consists of one room of about 10 x 10 feet with shared bathrooms and minimal or no cooking facilities. Public SROs are owned and operated by a government or non-profit agency. Private SROs are owned by a private owner and may be privately operated or operated by a non- profit.
Single Room Occupancy (SRO) Strategy	The SRO Strategy is a combination of actions to improve both the affordability and the condition of SRO buildings and rooms, while minimizing loss of the stock. Actions include a new City grant to support the upgrading of rooms to include private bathrooms and cooking facilities for SRO buildings operated by non-profit organizations, an education strategy for tenants and landlords on rights and responsibilities, a City-funded pilot project to mediate landlord/tenant conflict and provide assistance through the Residential Tenancy Act arbitration process, a request to the Province to refine the Residential Tenancy Act for SRA-designated buildings, continuing to improve by-law enforcement and amendments to the SRA By-law. These actions are the result of the work of the SRO Task Force and are supported by the research findings of the 2013 Tenant Demographic and Low-Income Housing surveys. Actions will be supported by the work of the coordinated partnership of the City of Vancouver Integrated Enforcement and the Coordinated Working Group for Troubled Buildings as well as non-profit and private partners.
Income Assistance	A government transfer managed by the Ministry of Human and Social Development. Types of Income Assistance include: child in home of relative, expected to work, expected to work (medical condition), long term care, medical services only, no employment options, old age security, persons with persistent multiple barriers and persons with disabilities. Also known as welfare.

Social Enterprise	A non-profits or business that operates with the intention of improving social, economic and/or environmental well-being.
Social Housing	Social housing is defined in Vancouver Development Cost Levy By-law 9755 and in Area Specific Development Cost Levy By-law 9418, except that the words, "for the purpose of section 523D(10)(d) of the Vancouver Charter, "shall not form part of this definition."
Supportive Housing – Congregate and Scattered Sites	Supportive housing includes added services to help people living with mental health and addictions to live independently. Two types of supportive housing include 'congregate' supportive housing and 'scattered sites'. Congregate supportive housing is a social housing building with supports tied to each unit. The scattered site model attaches supports, including income supports if needed, to a person living in either a social housing unit or private market rental unit.
Social Impact Assessment (SIA)	A study to review the impact of future development on the existing low-income residents of the Downtown Eastside. Involved community input, literature reviews and data analysis.
Tenure	Refers to whether some member of the household owns or rents the dwelling or whether the dwelling is band housing (on an Indian reserve or settlement).
Transitional Housing	Transitional housing typically includes private rooms or apartments intended to provide a supportive living environment for individuals who have experienced repeated housing crises and require support and assistance over a sustained period to address their health and social needs.
View Corridor	This is a field of space that protects a view from a specific vantage point. View corridors help to determine the design and location of a building on a site to protect views for the public.
Vulnerable	A population at great risk of poor health conditions and well-being. Risk may be due to socio-economic conditions, gender, ethnicity, and a host of other facts.
Zoning	This is the legal tool used to regulate how land can be developed. Each zone or area in the city has a zoning schedule that sets out rules for a building's use, siting, maximum density, building height, etc. (see Height).

Index

Abbott Street, 75, 119 Aboriginal Community, iv, 2, 4, 10, 12, 16, 17, 22, 23, 31, 36, 39, 47, 50, 51, 80, 82, 83, 87, 92, 95, 98, 114, 115, 128, 129, 130, 131, 134, 136, 155, 159, 160, 186, 187, 194, 197, 206, 208, 209 Aboriginal Mother Centre, 82 Action Plan, 47, 49, 50, 79, 80, 107, 108, 110, 111, 113, 124, 139, 140, 145, 162, 172, 179, 184, 189, 193 Adanac Bikeway, 117, 119 Admiral Seymour Elementary School, 82 Affordability, 21, 22, 84, 92, 95, 98, 99, 154, 197 Affordable housing, 23, 197, 201 Age Friendly Action Plan, 80 Alexander Street, 45, 120, 166 Art, 10, 135, 138, 199 Artists, iv, 21, 23, 107, 137, 160, 191, 197 At Home/Chez Soi Study, 90, 102, 154 BC Housing, 88, 91, 92, 95, 96, 97, 99, 101, 103, 153, 154, 156, 183, 192, 195 BC Small Business Accord, 110 **BC Social Innovation Council**, 110 Beatty Street, 29 Belonging, 88, 191 Blood Alley Square/Trounce Alley, 32, 188 Burrard Inlet, 32, 69, 126 Burrard Street, 162 **Buses**, 121 Business, ii, vii, 15, 17, 29, 34, 109, 110, 111, 126, 183, 191, 194 Business Improvement Associations, ii, vii, 15, 17, 19, 34, 45, 46, 88, 109, 110, 112, 113, 115, 126, 173, 177, 178, 183, 184, 189, 194 Campbell Avenue, 40, 42, 66 Canadian Pacific Railway, vii, 119, 126 Carnegie Community Centre, 36, 82, 88, 146, 156, 162, 194 Carrall Street, 31, 32, 48, 49, 54, 57, 61, 74, 75, 76, 119, 120, 126, 143, 147, 165 Carrall Street Greenway, 31, 32, 49, 126, 143 Charles Street, 120 Childcare, vi, vii, 80, 87, 158, 169, 190 Children, 23, 79, 80, 81, 83, 98, 100, 158

Chinatown, ii, vii, 2, 4, 12, 14, 15, 16, 25, 26, 33, 34, 35, 47, 48, 56, 57, 107, 108, 111, 113, 126, 129, 130, 131, 134, 141, 154, 164, 186, 187, 194, 195 Chinatown Economic Revitalization Strategy, vii, 34, 111 Chinatown HA-1 Design Guidelines, 57 Chinatown HA-1A Design Guidelines, 57 Chinatown Neighbourhood Plan, 33, 186 **Chinatown Society Heritage Building** Association, 34 Chinatown Society Heritage Buildings, 34 Chinatown Vision Directions, 33 Chinese Community, 10, 12, 14, 19, 33, 35, 48, 75, 76, 82, 130, 132, 137, 194 Chinese Cultural Centre, 19, 35, 75, 137 City-owned space, 87 Civic Youth Strategy, 79 Clark Drive, 40, 42, 49, 64, 66, 117, 189, 207 Climate change, 139 Climate Change Adaptation Strategy, 145 Coast Mountain Bus Company, 121 Coast Salish, 4, 12, 22, 26, 31, 36, 50, 130, 132, 208 Columbia Street, 118, 121, 166 Commercial, 117, 125 Community Amenity Contribution (CAC), vii, 168, 197 Community engagement, 19, 88, 174, 177 Community-based Development Area (CBDA), ii, vii, 36, 46, 47, 112, 174, 176 Community-based Development Program, 88, 112, 173, 174, 176 Condos, 22 **Cordova Street**, 32, 121 CPR right-of-way, 31, 32, 75, 76, 188 CRAB Park, 31, 32, 120, 124, 130, 163, 187, 188 **Crime**, 192 Culture, i, 10, 19, 22, 33, 35, 63, 75, 80, 131, 134, 135, 137, 138, 160, 161, 169, 185, 186, 191, 195, 197 Culture Plan, 135, 160 Cycling, 42, 117, 119 Development, vii, 3, 9, 19, 25, 33, 36, 46, 47, 82, 86, 88, 102, 110, 111, 112, 168, 171, 172,

173, 174, 175, 176, 177, 192, 193, 195, 196, 197, 200, 201 Development Cost Levy (DCL), vii, 102, 197, 201 **Downtown Eastside Oppenheimer District** (**DEOD**), ii, vii, 36, 37, 38, 40, 46, 59, 61, 63, 64, 90, 95, 96, 97, 99, 100, 110, 121, 141, 154, 172 **Downtown Eastside Oppenheimer District** Design Guidelines, 61, 63 **Downtown Eastside/Oppenheimer Official** Development Plan, 36, 172 Dr. Sun Yat-Sen Classical Chinese Garden, 33, 35, 48, 75, 76, 126 DTES Housing Plan, 2, 28, 37, 97, 103, 207, 209 DTES Neighbourhood House, 84, 87 DTES Rezoning Policy, 66, 172 Eastern Core, 35, 44, 48, 49, 50, 122 Education, 22, 80, 83, 160, 168, 174, 177 Employment, 5-6, 10-12, 16, 20-24, 49, 55, 73, 81, 84, 105-110, 112, 114-115, 151, 176-177, 183-184, 191, 197, 200 **Energy Centre Guidelines**, 140 **Environment**, i, 139, 142, 145 Evaluation, v, 173, 189, 190 Evelyne Saller Centre, 88, 156, 157 Expo/Pacific Boulevard, 121 False Creek, iv, 32, 35, 44, 48, 59, 69, 119, 126, 143, 164, 166 Firehall Arts Centre, 137 Firehalls, 137 First Nations, 12, 50, 128, 131, 136, 197 Floor Space Ratio (FSR), vii, 197, 198 FSR, vii, 39, 54, 59, 61, 63, 66, 68, 70, 72, 73, 100, 198 Gallery Gachet, 137, 194 Gastown, ii, 2, 12, 14, 15, 25, 31, 47, 50, 54, 55, 56, 107, 111, 113, 126, 129, 130, 154, 164, 166, 187, 194, 195 Gastown HA-2 Design Guidelines, 56 Georgia Street, 48, 120 Glen Street, 40, 120 Goldcorp Centre for the Arts, 137 Good Neighbour Practices, 110, 112, 113, 173, 177, 178 Gore Avenue, 42, 44, 68, 119, 120, 153, 189 Grandview-Woodland, 45, 162 Great Northern Way, 49, 119 Green Bin Program, 149 Green Building Policy for Rezonings, 142

Green House Gas, vii Green space, 124 Greenest City Action Plan, 49, 107, 110, 184 Growth, 7, 9, 13, 108, 151, 161 Hastings East, ii, 40, 42, 64, 65, 95, 100, 113, 141, 184 Hastings Street, ii, iv, 29, 30, 32, 36, 39, 40, 42, 46, 66, 95, 99, 112, 113, 118, 119, 121, 129, 154, 162, 164, 165, 172, 189, 198 Hastings Street Urban Design Framework, 30, 42, 66, 189 Hawks Avenue, iv, 146 Health, vi, viii, 5, 10, 79, 82, 86, 87, 88, 90, 91, 92, 93, 95, 99, 102, 103, 154, 183, 191, 192, 195 Healthy City Strategy, iv, 4, 5, 79, 81, 94, 108, 176, 177 Heatley Avenue, 40, 42, 61, 64, 66, 120, 166 Heritage, i, iii, vii, viii, 10, 19, 22, 33, 34, 35, 76, 128, 129, 130, 131, 132, 163, 164, 186, 187, 190, 195, 209 Heritage Conservation Program, 128, 132 Heritage Facade Rehabilitation Program, vii, 129, 132, 164 Higher Building Sites, 47, 74 Historic Area Height Review, vii, 34, 47, 48, 54, 55, 56, 57, 59, 61, 63, 141 Homeless, 92, 192 Household Income Limits (HILs), vii, 95 Housing and Homelessness Strategy, 91, 151 Housing continuum, iv Implementation, i, 8, 13, 28, 36, 38, 46, 47, 52, 86, 88, 107, 110, 112, 113, 132, 165, 171, 172, 173, 178 Inclusion, 88, 114, 161, 191 Income Assistance, 12, 13, 15, 16, 84, 92, 95, 106, 107, 192, 200, 207 Indicators, 192 Industrial, ii, 2, 10, 12, 14, 27, 40, 45, 72, 73, 109 Industrial Area, ii, 2, 27, 45, 73 Industrial Lands Policy, 109 Innovation, 3, 87, 110, 112, 192 **INSITE**, 86 Intergenerational housing, 98, 198 International Village, 75, 168 Jackson Street, 119 Japanese Community, 10, 12, 36, 39, 130, 186

Japantown/Powell Street Historic and Cultural **Review**, 63 **Jobs**, 110 Joint Council on Childcare, vii, 80 Keefer Street, 120 Kiwassa, ii, 25, 43, 44, 68, 69, 70, 72, 95, 100, 141, 172, 189 Kiwassa Urban Design Framework, 44, 70, 72, 189 LAPP Committee, 2, 3, 22, 206, 208, 209, 210 LEED Gold, 142 Library, 95, 150, 162, 170, 179, 190, 195 Local Area Profile (2013), 2, 6, 12, 15, 16, 84, 86 Lord Strathcona Elementary School, 82 Main Street, iv, 35, 36, 39, 45, 47, 48, 49, 99, 118, 119, 120, 154, 162, 165, 166, 168, 184 Malkin Avenue, 122 Maple Tree Square, 31, 32, 50, 163, 188 Market Alley, 126 Metro Vancouver, 32, 46, 108, 145, 162 Metro Vancouver Sustainable Region Initiative, 145 Ministry of Health, 102, 103, 154, 183 Ministry of Jobs, Tourism and Skills Training, 110 **Ministry of Social Development and Social** Innovation, 192 **Missing Women Commission of Inquiry** (MWCI), 80 Mixed-use, 140 Monitoring, v, vi, 8, 173, 189, 190, 191, 192 Musqueam, 12, 50 Neighbourhood Energy Strategy, 140 **Office**, 137 Oppenheimer Park, 36, 62, 95, 124, 130, 187 Pace of development change, 21 Pacific Central Station, 35 Partnerships, vii, 90, 132, 154, 169, 172, 177, 178, 192 Pender Street, 29, 33, 48, 54, 75, 99, 119, 120, 154 Pension, 207 Pigeon Park, 31, 32, 75, 126, 130, 187 Place-making, 27, 50, 53, 55, 56, 58, 60, 62, 65, 67, 69, 71, 73 Police, viii, 22, 80, 95, 103, 192 **Poor**, 13, 16, 20, 21 Port Metro Vancouver, 32, 46 Poverty, 13, 16, 20, 21

Powell, iv, 12, 15, 26, 39, 63, 113, 117, 119, 122, 129, 130, 131, 132, 134, 147, 164, 165, 166, 184, 186, 187, 189, 194 Powell Street (Japantown), 12, 15, 26, 39, 113, 119, 129, 130, 131, 132, 164, 184, 186, 187, 189 Powell Street Overpass, 166 Princess Avenue, 45, 120, 153 Prior Street, 120, 122, 166 Providence Health, 102 Provincial Health Authority, 102, 183 Public art, 42, 44 Public Art Program, 135 Public realm, 65 Quebec Street, 120 Railway Street, vii, 44, 45, 119, 126 Raymur Avenue, 44, 141, 165 Recreation, 157, 169 Regional Context Statement, 45 Rental 100 Program, 92 Rental Housing, 92, 96, 97, 99, 154, 200 Rents, 154, 192 **Retail**, 10, 113, 173 Revitalization, vii, 4, 33, 34, 39, 108, 111, 113, 186, 189, 194, 209 **Rezoning Policy for Higher Buildings in** Chinatown South, 57 Richards Street, 42, 189 Robson Street, 162 Russian Hall, 137 S.U.C.C.E.S.S, 82 Safety, 21, 80, 88, 93, 121 Security, 157 Seniors, 13, 81, 82, 195 Sewers, 147 Sex work, 23 Shanghai and Suzhou Alley, 126 **SIA**, iv, viii, 2, 3, 5, 6, 7, 8, 18, 19, 23, 25, 28, 36, 46, 79, 107, 172, 173, 174, 191, 193, 201, 209 Simon Fraser University, viii, 29, 30, 137, 195 Single Room Occupancy (SRO), viii, 21, 22, 24, 30, 32, 34, 35, 48, 84, 90, 91, 92, 93, 94, 95, 96, 97, 98, 99, 100, 101, 102, 103, 132, 152, 153, 154, 155, 172, 179, 191, 192, 200 Social enterprise, 10, 105 Social housing, 23, 201 Social Impact Assessment, iv, viii, 2, 3, 5, 6, 7, 8, 18, 19, 23, 25, 28, 36, 46, 79, 107, 172, 173, 174, 191, 193, 201, 209

Social Impact Management Framework, iv, 8, 25, 28, 46, 47, 107, 110, 112, 132, 171, 172, 173, 176, 189 Social Impact Objectives, 8, 25, 28, 47, 107, 171, 172, 173, 174, 176, 177 Spirituality, 191 Squamish, 12, 50, 208 SRO Task Force, 93, 179, 200 SROs, viii, 7, 21, 22, 24, 30, 32, 34, 35, 37, 40, 48, 84, 89, 90, 91, 92, 93, 94, 95, 96, 97, 98, 99, 100, 101, 102, 103, 132, 152, 153, 154, 155, 172, 179, 183, 187, 190, 191, 192, 200 Stanley New Fountain Hotel, 32 Stanley Park, 126 Statistics Canada, 106, 199 Strathcona, ii, 2, 4, 12, 14, 15, 40, 43, 44, 48, 50, 67, 68, 82, 84, 86, 99, 113, 127, 129, 130, 146, 147, 154, 157, 158, 159, 162, 168, 187, 192, 194, 195, 207, 208 Strathcona Community Centre, 82, 86, 157, 158, 195 Strathcona Plan, 68 Strathcona Policies, 68 Supportive housing, 201 Supportive Housing Strategy, 91 Sustainability, 94, 98 Sustainable, 79, 90, 145 Targets, 124 Task Force on Sex Work and Sexual Exploitation, 80, 88, 181 Tax, 7, 12, 23, 110, 113, 163, 164, 168, 184, 199 Thornton Park, ii, 2, 12, 14, 25, 35, 48, 58, 154 Transit, iii, 117, 121, 165, 198 Transitional housing, 201 Translink, 121, 185 Transportation 2040, 117, 164, 165, 198 Trees, 31, 32, 50, 144, 163, 188 **Tsleil-Wauthuth**, 12 University of British Columbia, viii, 159, 165, 192, 195

Utilities and services, 145 Vancouver Building By-law, 99, 142 Vancouver Charter, 102, 201 Vancouver Coastal Health, viii, 86, 181, 191 Vancouver Coastal Health (VCH), viii, 86, 181, 191 Vancouver Community College, viii, 19, 29, 195 Vancouver Economic Action Strategy, 108 Vancouver Economic Commission (VEC), viii, 34, 50, 112, 113, 183, 186, 195 Vancouver Film School, 29, 195 Vancouver Food Strategy, 79, 85 Vancouver Heritage Register, viii, 129 Vancouver Heritage Register (VHR), viii, 129 Vancouver Japanese Language School and Hall, 186 Vancouver Police Department, viii, 80, 88, 89, 95, 103, 181, 192 Vancouver School Board, viii, 82, 181, 195 Vancouver School Board (VSB), viii, 82, 181, 195 Venables Street, 49, 117, 119, 122 Vernon Drive, 66, 119 Viaducts, ii, 35, 48, 99, 154 Victory Square, ii, 2, 12, 14, 25, 29, 30, 40, 47, 52, 53, 54, 75, 100, 111, 129, 147, 164 Victory Square Design Guidelines, 54 Victory Square Park, 29, 30 Victory Square Policy Plan, 29, 54, 75 View Corridors Policy, 48 VIVA Vancouver, 126 Volunteerism, 10, 106 Walking, ii, 117, 118, 164, 165 Water Street, 31, 32, 120, 121, 166, 188 Welfare, 12, 13, 15, 16, 84, 92, 95, 106, 107, 192, 200, 207 Well-being, i, 10, 19, 20, 78, 79 Year of Reconciliation, 50, 80 Youth, 79, 80, 81, 82, 155

APPENDIX 1

LAPP Committee Terms of Reference

Principles, Processes and Relationships of

The Downtown Eastside Local Area Planning Process²

August 25, 2011 (Edited Version - January 24, 2012 – substitution of the word 'Aboriginal' for 'Indigenous')

Background

On January 20th City Council passed a motion with the following instruction for the City Manager:

- 1. Strike a committee to enhance and accelerate a DTES Local Area Planning Process (LAPP) and a strategy to implement the Council's 2005 DTES Housing Plan.³
- 2. The committee to be co-chaired by DNC and BCS with one representative from the Strathcona Residents Association and liaison from City Planning. The co-chairs will decide on the composition of the committee.
- 3. The City Manager will ensure resources to ensure timely completion of the work of the committee by December 31st, 2011.

As of June 14, 2011 the Building Community Society and the Downtown Eastside Neighbourhood Council have now held 16 meetings. BCS and DNC and the City have held 8 meetings.

These meetings have dealt with the following subjects:

- Purpose and terms of reference of the LAPP (described here as "Principles, Processes and Relationships")
- Organization and structure of the LAPP, particularly the relationship between the LAPP committee and city staff
- Committee composition and role of the co-chairs
- Principles of participation to engage the whole community
- Resources that are required to engage the whole community
- City incentivization of market development throughout the course of the LAPP
- Accountability and reporting relationships: the LAPP committee to the community and to City Council; the role of City staff.

BCS, DNC and COV have produced this document to guide their partnership and as a basis for discussion in the community as the LAPP is initiated.

² The DTES "Local Area Planning Process" will seek to describe a desired future for the DTES and create a framework of programs, policies and plans for city hall to follow to achieve that future. To do that the LAPP Committee will reach out to as much of the DTES community as possible to document what is important to everyone, to describe where things seem to be going well and not so well, what can be done about them, and develop programs, policies and plans to ensure the best future for the community.

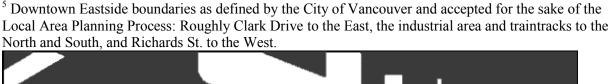
³ See the COV 2005 DTES Housing Plan here: vancouver.ca/commsvcs/housing/pdf/dteshousingplan.pdf

PRINCIPLES

1. The primary purpose of the LAP Process is to ensure that the future of the Downtown Eastside improves the lives of those who currently live in the area, particularly low-income⁴ people and those who are most vulnerable which will benefit the city as a whole.⁵

2. While recognizing that no single process can represent the rich diversity and difference in the DTES, the Local Area Planning Committee is responsible for ensuring that all sectors of the community have an opportunity to participate in the LAPP. The LAPP Committee will make special efforts to ensure low-income residents are represented on the committee proportionate to their numbers in the DTES. A priority will be given to overcoming barriers to participation generated by poverty, racialization, citizenship status, class, colonization,⁶ language, gender, age, sexual and cognitive abilities and mental and physical health concerns that could limit the inclusion of the voices these community members.

⁴ "Low-income" is broadly defined by the City of Vancouver as those who are living under the lowincome cut off line. In the Downtown Eastside, and for the purpose of the LAPP, the definition of "Low-Income" will be for residents who depend on Income Assistance, Old Age Pension, part-time minimum wage, informal and unregulated labour, and volunteer work to survive. "Low-Income" people in the DTES subsist well below the city's low-income cut-off line and the Canadian poverty-line.





⁶ If the LAP process is to engage with Aboriginal people in the neighbourhood then the committee must recognize and consider the effects of colonization on Aboriginal people who are disproportionate within DTES low-income and homeless populations, particularly as the DTES is on Unceded Coast Salish – Musqueum, Tsleil-Waututh, Squamish – territories.

3. The co-chairs will strive to ensure the work of the committee is transparent and accurately reflects the views that are presented from as many sectors of the DTES as possible.

4. As instructed by Council the LAPP Committee will include representation from the Downtown Eastside Neighbourhood Council (DNC), Building Community Society (BCS), Strathcona Residents Association and a liason from City Planning. The committee recognizes the fact that poverty and homelessness disproportionately impact Indigenous people, people of colour, women, people without citizenship status, IV drug users, sex workers, transgendered people, and people who struggle with mental and physical health and cognitive issues. The co-chairs are responsible to make the rest of the committee membership inclusive of the rich diversity of DTES residents and their perspectives. To achieve this the co-chairs will have particular regard towards the following: Out of the committee as a whole the co-chairs will strive to ensure that at least 50% of those involved are women, men and transgendered people of colour, and that Aboriginal people – prioritizing Aboriginal womens' voices – have strong representation on the committee. At the same time the LAPP committee will work to ensure the involvement of other interests that are important to the area's future, always making special efforts to ensure low-income residents form the majority.

5. The City will encourage people and organizations who approach the City directly with input regarding the DTES LAPP to work with the LAPP Committee and the City will share with the Committee any information it receives from these sources. This does not affect every body's right to directly access city council.

6. There will be different opinions and interests that may sometimes not be resolved. In such instances, when consensus is not possible, separate opinions will be recorded, reflected in the final Local Area Plan report, and provided for public and Council's information.

7. While the City's DTES Housing Plan will inform the work of the LAPP Committee, the LAPP will need to consider the social, economic and environmental impact of current and future policies on the tenure and assets of the low-income community. Social mix, rate of change, housing and income mix, affordability and gentrification and health and social services will be among the points of discussion through the planning process.

8. The development of the Council-directed Social Impact Assessment will be pursued as a priority of the LAPP work program.

9. The LAPP Committee wishes to provide input to the Planning and Housing Staff as early as feasible in the enquiry and application process for development permits, rezoning proposals, Heritage Revitalization Agreements (HRAs) and new incentive programs for market development in the DTES with a particular focus on the net impact of any such proposal on social housing and the relationship of market development units to existing and proposed housing units.

With this in mind the City will refer all zoning and development proposals which have reached the formal application stage and new incentive programs for DTES market developments to the LAPP committee for timely comment prior to them proceeding to Council or the Director of Planning for discussion/decision.

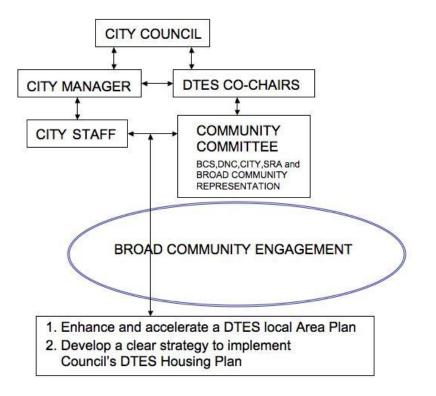
Furthermore the city staff will bring forward to the committee any information (anonymized) in regard to proposals at the informal inquiry stage for discussion and input.

PROCESSES AND RELATIONSHIPS

The diagram below illustrates the processes, roles and relationships between the primary participants in the processes of producing a DTES Local Area Plan and a strategy to implement the City's DTES Housing Plan. The goal is to seek consensus through a partnership among all participants using transparent and cooperative working procedures.

1. City staff, in partnership with the LAPP Committee, will undertake the development of the local area planning program and the resulting Local Area Plan. The LAP will reflect community consultations, including actions that may be recommended during the planning process.

2.City staff, under the direction of the City Manager, will provide professional and technical advice to the Committee and will be responsible for organizing the community consultation process as developed with the committee. Staff will prepare progress reports and the final Local Area Plan report and recommendations in partnership with the LAPP Committee and the Committee will speak to the report at City Council.



<u>Note</u>: As an aid to the planning process BCS has produced a report that summarizes the various government and community planning documents regarding the DTES: "Downtown Eastside Plans, Policies, Programs, Projects and Proposals at a Glance."

Signatures:

I understand and hereby agree to these Terms of Reference (edited to substitute the word 'Aboriginal' for 'Indigenous').

Dr. Penny Ballem City Manager City of Vancouver

alle

Downtown Eastside Neighbourhood Council

m. Harrows

Building Community Society

September 19, 2011 And January 24, 2012 September 19, 2011 And January 24, 2012 September 19, 2011 And January 24, 2012

Appendix B

Quick Start Actions and Projects

Wa	II-Being
	ll-Being
	Enhance residents sense of safety, inclusion and belonging, including implementing actions from the City's Task Force on Sex Work and Sexual Exploitation and Missing Women's Inquiry
Но	using
• /	Address urgent social housing need. Create 850 new social housing units in first 5 years.
	Develop a strategy to leverage an expanded and targeted DTES rent subsidy program linked to the scattered site initiative
• (Offer grants to non-profits to upgrade SROs while maintaining affordability
• (Continue working with the Residential Tenancy Branch to improve tenant/landlord relations
• /	Amend the SRA Bylaw and clarify the fee Council can attach to an SRA permit
•	Explore creative financing using a 'cost-benefit' approach for scattered supportive housing sites
Eco	onomy
1	nvestigate regulatory changes and building code modifications to accelerate small conversions and renovations of business premises (especially in older buildings that are costly to maintain) to allow business owners who wish to make physical improvements
	Work with the four Business Improvement Associations to create a neighbourhood-wide business characteristics survey
• \	Work with VEC and BIAs to attract suitable new enterprises with retail strategies
	Use City-owned properties, affordable leases, and revitalization tax supports to provide affordable goods and services to the area
	Undertake a study of vending alternatives and the establishment of neighbourhood market-selling facilities
	Explore changes to the industrial zoning classification for Railtown, to support additional office use which aligns with the evolving cluster of high-tech and digital small businesses located in the area.
	Support a permanent location for the DTES Street Market for safer survival vending, and opportunities for sale of locally-produced arts and crafts.
Hei	ritage
	Support community efforts to recognize Aboriginal First Nations heritage and the Salish Sea Civilization concept
(Support community initiatives raised and noted in the Historical and Cultural Review - Powell Street (Japantown) document, such as raising the stature of the Japanese Canadian heritage, applying for designation of the Vancouver Japanese Language School and Hall site as a National Historic Site of Canada

- Initiate the work on updating the Vancouver Heritage Register
- Create a framework and business plan for a Chinatown Society Building Grants Program
- Implement the Council approved "Chinatown Neighbourhood Plan and Economic Revitalization Strategy" in the context of heritage

Parks & Open Space

- Convert over-paved or under-used areas into mini-parks or plazas where possible
- Review existing street trees to fill gaps and replace ailing trees, and prioritize planting new trees in areas with few or no existing street trees
- Make existing parks more useable by adding new features
- Enhance the public realm to improve walkability, and reinforce the distinct identity of historic areas

Community Place-Making

- Encourage the revitalization of laneways through temporary installations and development opportunities
- Work with the community to prepare a "Hastings Street Urban Design Framework", including developing Urban Design Guidelines (for Gore Avenue to Clark Avenue) and a public realm plan (Richards Street to Clark Avenue)
- Work with the community to prepare a "Kiwassa Urban Design Framework", including developing Urban Design Guidelines and a Public Realm Plan

Well-Managed Growth & Development

- Adopt a Social Impact Management Framework to protect and enhance identified community assets, and manage neighbourhood change to provide benefits and opportunities for local residents
- Amend land use and development policies and bylaws to support plan implementation, including the adoption of a new DTES Rezoning Policy and Social Impact Objectives

Appendix C

Rezoning Policy for the Downtown Eastside

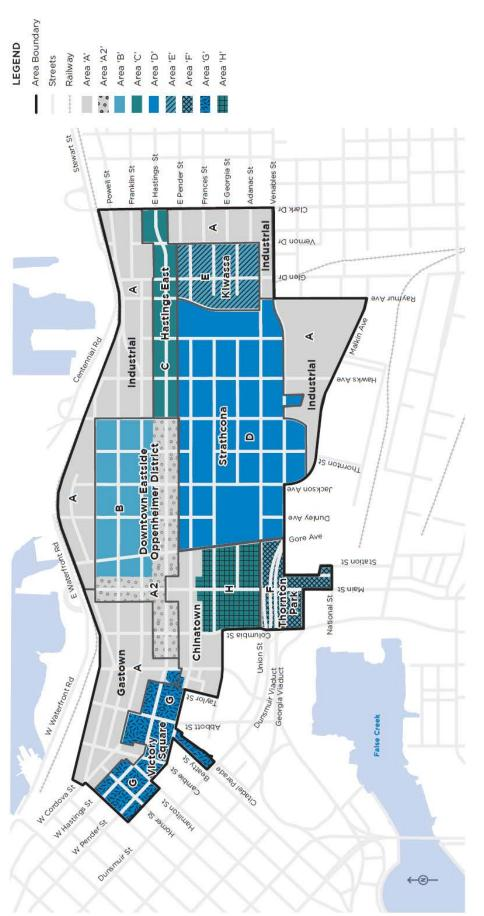
1. Application and Intent

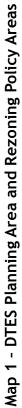
The intent of this policy is to provide guidance on rezonings in the Downtown Eastside planning area (DTES) related to implementation of development directions and policies contained in the Downtown Eastside Local Area Plan (the DTES Plan - available online at the following location: <u>http://vancouver.ca/dtesplan</u>).

Specific policies on heights, densities, urban design, and housing requirements for potential developments that may result from this policy are described in Chapter 7 - Built Form and Chapter 9 - Housing of the DTES Plan.

In addition to the provisions that follow, development proposals under this policy shall adhere to the existing, applicable Council-approved plans, policies and guidelines for each site. Further, the provisions in this rezoning policy do not preclude additional requirements that will be determined during the enquiry or rezoning process.

This rezoning policy applies to the DTES Planning Area, as outlined in Map 1 on the following page.





2. Definitions

For the purpose of this document:

"DTES" refers to the Downtown Eastside Local Area as shown in Map 1.

"Market Residential" means residential housing that is in strata-titled ownership.

"Non-residential" means any land use permitted in Official Development Plans, District Schedules, and policy documents, except residential and parking.

"Public Benefits Strategy" refers to Chapter 17, Public Benefits Strategy, of the Downtown Eastside Local Area Plan, which includes Social Housing and identifies other public benefits.

"Secured Market Rental Housing" means a development or part of a development, used only as market rental housing, which has a covenant or housing agreement registered against title restricting its use to market rental housing, for the longer of sixty years or the life of the building, or for such other term as agreed on by the City and the owner.

"Site" means a contiguous, developable piece of land.

"Social Housing" means social housing as defined in Vancouver Development Cost Levy Bylaw 9755 and in Area Specific Development Cost Levy Bylaw 9418, except that the words ", for the purpose of section 523D(10)(d) of the Vancouver Charter," shall not form part of this definition.

3. Early Review Process and Social Impact Management

Prior to submitting a written rezoning enquiry for any site in the DTES, applicants shall meet with City staff early in their concept development process. The purpose of this meeting is to review the development concept, ensure proper contextual influences are considered, identify potential community impacts and benefits that might arise from the proposal, and clarify the strategies needed to meet housing, social, economic and urban design objectives, including massing, character and impact on public and private views.

The processing of rezoning applications that may result from this policy will include the typical review by City advisory bodies, including but not limited to the Urban Design Panel, Vancouver Heritage Commission, and other relevant committees. Depending on the nature of the proposal, additional special review may be required, and could include: presentation of proposals at the enquiry stage to the public and advisory bodies, joint committee workshops, inclusion of guest panel members on committees, etc.

As the Downtown Eastside is home to many vulnerable and low-income people, the DTES Local Area Plan aims to manage change in the neighbourhood, minimize potential negative impacts of new development, and maximize benefits for all people. To inform the City's review of all major developments in the DTES, including rezonings, a set of Social Impact Objectives and a Social Impact Management Framework have been established for the neighbourhood (see Chapter 1 - Introduction and Chapter 18- Implementation of the DTES Local Area Plan for more information).

4. Rezoning Policies

- **4.1** In **Area 'A'**, of Map 1, rezoning applications will not be considered for market residential development or for increasing the heights and densities from what current zoning permits.
- **4.2** In the portion of **Area 'A2'** zoned Downtown Eastside Oppenheimer District Sub Area 1, rezoning applications will not be considered for market residential development or for increasing the height from what current zoning permits. Rezoning applications for increasing the density from what current zoning permits may be considered on a case-by-case basis where:
 - All of the residential use is for social housing; or,
 - the zoning requirements for social and secured market rental housing for additional density above 1 FSR are met; and,
 - the site is deemed appropriate for the proposed additional density from what current zoning permits based on site context and urban design performance including review of the height, bulk and location of the building and its effect on the site, surrounding buildings and streets, existing views and general amenity of the area, as well as the livability of the proposed residential units.
- **4.3** In **Area 'B'**, of Map 1, rezoning applications will be considered for increasing the height and density from what current zoning permits in cases where all of the residential use is for social housing.
- **4.4** In **Areas 'C'**, of Map 1, rezoning applications will be considered for mixed-use development where between 20-30% of residential units are secured as on-site social housing. At the discretion of the Chief Housing Officer, alternative approaches to delivering the required social housing units may be considered.
- **4.5** In **Area 'D'**, of Map 1, rezoning applications for residential development will be considered for increasing the heights and densities from what current zoning permits subject to one of the following conditions being met:
 - where the site is an existing social housing site and the amount of social housing is being increased;
 - where the site is fronting on Gore Avenue and all of the residential use is for social housing or secured market rental housing.
- **4.6** In **Area 'E'**, of Map 1, only on existing industrial zoned sites, rezoning applications will be considered for mixed-use development where 20% of residential units are secured as on-site social housing. At the discretion of the Chief Housing Officer, alternative approaches to delivering the required social housing units may be considered.
- **4.7** In **Area 'F'**, of Map 1, rezoning applications will be considered for increasing the density from what current zoning permits where applications expand existing and create new social housing.
- **4.8** In **Area** 'G', of Map 1, rezoning applications will be considered in accordance with the *Victory Square Policy Plan* (<u>http://vancouver.ca/files/cov/Victory-Square-Policy-Plan-2005.pdf</u>). Two higher building sites are located within this area and can considered in accordance with the provisions set out in Chapter 7 of the DTES Plan.

4.9 In Area 'H', of Map 1, rezoning applications will be considered in accordance with the Rezoning Policy for Chinatown South (HA-1A) (http://former.vancouver.ca/commsvcs/guidelines/G017.pdf)

5. Minor Amendments to Allowable Uses

Rezoning applications may be considered in all areas for minor amendments to the uses permitted in existing zoning bylaws, provided that the amendments do not relate to height or density increases beyond what is outlined in the DTES Plan and do not contravene relevant Council-approved policies and guidelines.

6. Livability Impacts

Some areas in the DTES are close to areas with active industrial use, rail corridors and yards, or areas with a high concentration of late-night businesses such as bars and restaurants with or without patios. As a result, rezoning applications for residential use adjacent to these areas should include measures to mitigate anticipated noise and other related impacts on the new residents from the existing uses. Technical analyses, such as acoustic, thermal comfort, and rail proximity studies, will be required for sites adjacent to these existing uses. These studies shall be used to inform impact mitigation strategies (i.e. informing new residents of potential noise impacts through disclosure statements) for the proposed development.

7. Connectivity to a District Energy System

New developments in the DTES shall be designed to include a hydronic heating system in order to easily connect to a district energy system when one becomes available. These developments will also require agreements to ensure that they connect to such a system when it is in place. Building design for connectivity and the connection agreement must be to the satisfaction of the City Engineer. For further information, please refer to the "District Energy Connectivity Standards - Information for Developers" available online at: http://former.vancouver.ca/commsvcs/BYLAWS/bulletin/D006.pdf

Other Council-approved policies relating to the City's sustainability goals shall also apply, including but not limited to, the "Green Buildings Policy for Rezonings" available online at: http://former.vancouver.ca/commsvcs/guidelines/G015.pdf

8. Public Benefits through Rezoning

Appropriate public benefits shall be provided by developments rezoned through this policy, typically in the form of Community Amenity Contributions (CACs), on-site social housing, or transferable heritage density. Public benefits will be negotiated on a case-by-case basis as part of a rezoning application, according to the Council-adopted policy "Community Amenity Contributions - Through Rezonings", available online at: http://former.vancouver.ca/commsvcs/guidelines/C025.pdf

See Chapter 17 - Public Benefits Strategy in the DTES Plan for details on the identified public benefits for the area.

Appendix D

Downtown Official Development Plan Text Amendments (for Victory Square)

Notes:

- Deleted provisions have text struck out and newly inserted provisions are in **bold** text
- An amending bylaw will be prepared generally in accordance with the provisions listed below, subject to change and refinement prior to posting
- Consequential amendments will be required to the Victory Square Policy Plan and Victory Square Design Guidelines following Council enactment of the following text amendments

Strike out "low cost housing" wherever it appears and substitute with "social housing" where it does not result in duplication of "social housing"

Definitions

Strike, add and replace the following definitions:

"Low cost housing" shall mean sleeping, housekeeping or dwelling units designed for persons receiving War Veterans Allowance, Canadian Pension Commission Disability Pension, Guaranteed Income Supplement, Spouses Allowance or income from Guaranteed Annual Income for Need.

"Secured market rental housing, means a development or part of a development, used only as market rental housing, which has a covenant or housing agreement registered against title restricting its use to market rental housing, for the longer of 60 years or the life of the building, or for such other term as may be agreed upon by the city and the owner;"

"Social housing" shall mean residential units, purchased by a government or nonprofit housing group using available government funding, for housing senior citizens, handicapped persons or individuals or families of low income.

"Social housing" means social housing as defined in Vancouver Development Cost Levy Bylaw 9755 and in Area Specific Development Cost Levy Bylaw 9418, except that the words", for the purpose of section 523D(10)(d) of the Vancouver Charter, "shall not form part of this definition."

Section 1 - Land Use

Renumber paragraphs 2A, 2B and 3 as paragraphs 3,4, and 6. After new paragraph 4 add:

"5. In the area denoted by the letter 'C2' on Map 1, the following uses may be permitted:

(a) Micro dwelling, subject to section 11.26 of the Zoning and Development By-law."

Renumber each subsequent paragraph in numerical order.

Section 3 - Density

4. Despite subsections 1 and 3, the density of residential use must not exceed a floor space ratio of 3.00, except:

(a) in the areas denoted by the letters 'G', 'K1', 'K2', 'K3', 'L1', 'L2', 'M', 'N', and 'O' on Map 1; and

(b) in the area denoted by the letter 'C2' on Map 1, if social housing or low cost housing comprises more than two-thirds of the floor space ratio on a site, and development of the site meets retail use continuity requirements, the density of all uses must not exceed a floor space ratio of 5.00.

- (b) in the area denoted by the letter 'C2' on Map 1, if social housing comprises more than two-thirds of the floor space ratio or if secured market housing comprises all of the residential units, on a site with a maximum frontage of 23m, the Director of Planning or the Development Permit Board may permit an increase in density to a maximum floor space ratio of 6.00 if the Director of Planning or the Development Permit Board first considers:
 - (i) the intent of this official development plan,
 - (ii) the height, bulk and location of the building and its effect on the site, surrounding buildings and streets, existing views and general amenity of the area,
 - (iii) the liveability of the proposed residential units,
 - (iv) the retail continuity requirements in Section 2, and
 - (v) all applicable Council policies and guidelines."

Section 4 - Height of Buildings

Table 1

Area	Basic maximum height	Increased maximum height
	21.3 - 22.9 m	If at least 2/3 of the floor space ratio on the site is for low cost or social housing, and after considering the criteria, the Development Permit Board may
1		increase the basic maximum height to no more than 30.5 m.
		If social housing comprises more than two-thirds of the floor space ratio on a site, or if secured market housing

	comprises all of the residential units, the Development Permit Board or Director of Planning, after considering all applicable Council policies and guidelines, may increase the basic maximum height to a maximum of 32 m.
--	---

Appendix E

Downtown Eastside Oppenheimer Official Development Plan -Proposed Text Amendments

Notes:

- Deleted provisions have text struck out and newly inserted provisions are in **bold** text
- An amending bylaw will be prepared generally in accordance with the provisions listed below, subject to change and refinement prior to posting
- Consequential amendments will be required to the *Downtown Eastside/Oppenheimer Design Guidelines* following Council enactment of the following text amendments

Preamble

On February 3, 1981, Vancouver City Council adopted the Downtown-Eastside/Oppenheimer Policy Plan, which describes the area and contains goals and policies addressing its social, physical, historical and economic issues.

On (date of adoption), 2014, Vancouver City Council adopted the Downtown-Eastside Local Area Plan, which contains additional goals and policies addressing the social, physical, historical and economic issues pertaining to this area and neighbouring areas.

Section 1.1 Goals

The following goals, established to form the basis for the planning and development of the Downtown-Eastside/Oppenheimer District, have been adopted by City Council as part of the Downtown-Eastside/Oppenheimer Policy Plan (1982) and as part of the Downtown Eastside Local Area Plan (*insert year of adoption*)

Commercial Uses

4) Improve the viability of commercial activity by encouraging the upgrading of existing commercial uses and the development of new commercial uses which serve both local residents and the large and growing working population in the area.
4) Improve the viability of commercial activity by encouraging the upgrading of existing commercial uses and the development of new local commercial uses which provide a wide range of goods and services to serve the diverse residents and workers in the Downtown Eastside Oppenheimer District.

At the end of 1.1 Goals, add:

Aboriginal Community

21) Recognize the historical, cultural and contemporary connection of the Aboriginal people to the Downtown Eastside area and reinforce this through placemaking opportunities and other initiatives.

Section 2 - Definitions

Strike, add and replace the following definitions:

Social Housing means residential units, purchased by a government or non-profit housing group using available government funding, for housing senior citizens, handicapped persons or individuals or families of low income.

"Social housing" means social housing as defined in Vancouver Development Cost Levy Bylaw 9755 and in Area Specific Development Cost Levy Bylaw 9418, except that the words ", for the purpose of section 523D(10)(d) of the Vancouver Charter, "shall not form part of this definition."

Renumber and add in the appropriate alphabetical and numerical order:

"Secured market rental housing, means a development or part of a development, used only as market rental housing, which has a covenant or housing agreement registered against title restricting its use to market rental housing, for the longer of 60 years or the life of the building, or for such other term as may be agreed upon by the city and the owner;"

"Micro dwelling", means a self contained residential unit which is no less than 23.2 m^2 and no more than 29.7 m^2

Section 4 Sub-area 1 Main/Hastings

4.2 Uses

Add in appropriate alphabetical order and rename paragraphs:

Micro dwelling, subject to section 11.26 of the Zoning and Development By-law.

4.5 Density

4.5.1 The maximum density for any development shall be a floor space ratio of 1.0, except that the Development Permit Board may permit an increase in the maximum density provided that:

(a) any floor area, above a floor space ratio of 1.0, created after April 20, 1982: (i) for non-residential use;

(ii) for residential floor area and resulting in more than 4 additional units; (iii) from the conversion of sleeping, housekeeping or hotel units to dwelling units; or

(iv) for live-work use;

shall only be permitted if at least 20 percent of the floor area permitted above a floor space ratio of 1.0, or at least 20 percent of the additional residential units, is developed for social housing;

(b) the residential and live-work floor area combined shall not, in any case, exceed a floor space ratio of 3.0;

(c) the non-residential floor area may be permitted to exceed a floor space ratio of 3.0 only if any increase above 3.0 is matched by at least an equal amount of

residential or live-work floor area, but the total floor space ratio permitted under this clause shall not, in any case, exceed 5.0.

- 4.5.1 Subject to the provisions of subsection 4.5.2, the maximum density for any development shall be a floor space ratio of 1.0, except that the Director of Planning or the Development Permit Board may permit an increase in the maximum density:
 - (a) to a maximum of 5.0 floor space ratio, if at least 60% of the residential units comprising not less than 40% of the gross floor area above 1.0 floor space ratio are developed as social housing and the remaining 40% of the residential units comprising not more than 60% of the gross floor area above 1.0 floor space ratio are developed as secured market rental housing; or
 - (b) to a maximum of 7.0 floor space ratio on corner sites if:
 - (i) at least 60% of the residential units comprising not less than 40% of the gross floor area above 1.0 floor space ratio are developed as social housing and the remaining 40% of the residential units comprising not more than 60% of the gross floor area above 1.0 floor space ratio are developed as secured market rental,
 - (ii) the corner site has a frontage no greater than 30.5m, and
 - (iii)the Director of Planning or the Development Permit Board first considers:
 - (a) the intent of this Official Development By-law and all applicable Council policies and guidelines; and
 - (b) height, bulk, location and overall design of the building and its effect on the site and on surrounding buildings and streets and existing views, with an emphasis on preserving and strengthening prevailing context and mitigating the impact on the liveability of adjacent residential areas and the impact on public areas such as parks and plazas;
- 4.5.2 Despite the provisions of subsection 4.5.1, the Director of Planning or the Development Permit Board may permit an increase in the maximum density to 1.5 floor space ratio for retail, service, manufacturing, or wholesale uses and accessory uses, as defined in the Zoning & Development Bylaw, if:
 - (a) the uses are existing as of [date of enactment];
 - (b) the uses are located on a site existing as of [date of enactment];
 - (c) and there is no conversion of existing residential floor area.
- **4.5.2 4.5.3** The following shall be excluded in the computation of floor space ratio floor area:
- 4.5.3 4.5.4 The following may be excluded in the computation of floor space ratio floor area:
- 4.5.4 4.5.5 Floor space pursuant to section 2.1 Floor area excluded pursuant to sections 4.5.3 and 4.5.4 shall not be put to any use other than that which justified the exclusion.

4.5.5 Live-work floor space is eligible for floor space exclusions pursuant to sections 4.5.2, 4.5.3, and 4.5.4.

4.6 Physical Form

4.6.1 Height

The minimum height of a building within the area denoted by the letter "A" on Map 3 shall be 11 meters (approximately 36 feet; approximately 3 storeys). The maximum height of a building within the total Main/Hastings sub-area shall be 30 meters (approximately 98 feet; approximately eight storeys).

The Development Permit Board may permit an increase or decrease in the maximum or minimum height of a building with respect to any development provided it first considers:

(a) the height, bulk and location of the building and its effect on the site, surrounding buildings and streets, and existing views;

(b) the effects of overall design on the general amenity of the area; and

(c) the intent of this Plan, all applicable policies and guidelines adopted by Council, and the submission of any advisory group.

The Director of Planning or the Development Permit Board may permit an increase in the maximum height of a building to a maximum of 36.6 m for a development on a corner site in Sub-area 1 Main/Hastings, if:

- (a) the corner site has a frontage no greater than 30.5m; and
- (b) the Director of Planning or the Development Permit Board first considers:
 - (i) the intent of this Official Development By-law and all applicable Council policies and guidelines, and
 - (ii) height, bulk, location and overall design of the building and its effect on the site and on surrounding buildings and streets and existing views, with an emphasis on preserving and strengthening prevailing context and mitigating the impact on the liveability of adjacent residential areas and the impact on public areas such as parks and plazas.

Section 5 Sub-area 2 Cordova Street

5.2 Uses

Add in appropriate alphabetical order and rename paragraphs:

Micro dwelling, subject to section 11.26 of the Zoning and Development By-law.

- 5.5 Density
- 5.5.1 The maximum density for any development shall be a floor space ratio of 1.0, except that the Development Permit Board may permit an increase in the maximum density provided that:

(a) any floor area, above a floor space ratio of 1.0, created after April 20, 1982:

(i) for non-residential use;

(ii) for residential floor area and resulting in more than 4 additional units; (iii) from the conversion of sleeping, housekeeping or hotel units to dwelling units; or

(iv) for live-work use;

shall only be permitted if at least 20 percent of the floor area permitted above a floor space ratio of 1.0, or at least 20 percent of the additional residential units, is developed for social housing;

- (c) the floor area shall not, in any case, exceed a floor space ratio of 2.5.
- 5.5.1 Subject to the provisions of subsection 5.5.2, the maximum density for any development shall be a floor space ratio of 1.0, except that the Director of Planning or the Development Permit Board may permit an increase in the maximum density:
 - (a) to a maximum floor space ratio of 2.5, if at least 60% of the residential units comprising not less than 40% of the gross floor area above a floor space ratio of 1.0 are developed as social housing and the remaining 40% of the residential units comprising not more than 60% of the gross floor area above a floor space ratio of 1.0 are developed as secured market rental housing; or
 - (b) to a maximum floor space ratio of 4.5 if:
 - (i) the site has a frontage no greater than 45.7m,
 - (ii) all of the residential units are social housing, and
 - (iii) the Director of Planning or the Development Permit Board first considers:
 - (a) the intent of this Official Development By-law and all applicable Council policies and guidelines; and
 - (b) height, bulk, location and overall design of the building and its effect on the site and on surrounding buildings and streets and existing views, with an emphasis on preserving and strengthening prevailing context and mitigating the impact on the liveability of adjacent residential areas and the impact on public areas such as parks and plazas;
 - 5.5.2 Despite the provisions of subsection 5.5.1, the Director of Planning or the Development Permit Board may permit an increase in the maximum floor space ratio to 1.5 for retail, service, manufacturing, or wholesale uses and accessory uses, if:
 - (a) the uses are existing as of [date of enactment];
 - (b) the uses are located on a site existing as of [date of enactment]; and
 - (c) there is no conversion of existing residential floor area.
- 5.5.2 5.5.3 The following shall be excluded in the computation of floor space ratio floor area:

(e) where exterior walls greater than 152 mm in thickness have been recommended by a Building Envelope Professional as defined in the Building By-law, the area of the walls exceeding 152 mm, but to a maximum exclusion of 152 mm thickness, except that this clause shall not apply to walls in existence prior to March 14, 2000.

(e) the area of exterior walls that exceeds 152 mm to a maximum exclusion of 152 mm, as recommended by a Building Envelope Professional to control building envelope leaks, and:

- (i) up to 51 mm in exterior walls that fall under Part 9 of the Building By-law, which provide RSI 2.88 (R-16) thermal insulation,
- (ii) up to 333 mm in exterior walls that fall under Part 9 of the Building By-law, which provide greater than effective RSI 3.85 (R-22) thermal insulation,
- (iii) up to 533 mm in exterior walls that fall under Part 9 of the Building By-law, which provide greater than effective RSI 3.85 (R-22) of thermal insulation as verified by a Registered Professional, and
- (iv) up to 127 mm in exterior walls that fall under Part 3 of the Building By-law, which provide RSI 2.65 (R-15) thermal insulation in the overall wall surface as verified by a Registered Professional,

except that this section is not to apply to exterior walls in existence before May 31, 2011.

- **5.5.3 5.5.4** The following may be excluded in the computation of floor space ratio floor area:
- 5.5.5 Floor area excluded pursuant to sections 5.5.3 and 5.5.4 shall not be put to any use other than that which justified the exclusion.
- 5.6 Physical Form
- 5.6.1 Height

The maximum height shall be 15 meters (approximately 49 feet; approximately four storeys).

The Development Permit Board may permit an increase in the maximum height of a building with respect to any development provided it first considers:

(a) the height, bulk and location of the building and its effect on the site, surrounding buildings and street, and existing views;

(b) the effects of overall design on the general amenity of the area; and

(c) the intent of this Plan, all applicable policies and guidelines adopted by Council, and the submission of any advisory group.

The Director of Planning or the Development Permit Board may permit an increase in the maximum height of a building to a maximum of 22.8 m if

- (a) site has a frontage no greater than 45.7 m;
- (b) all residential units are social housing; and
- (c) the Director of Planning or the Development Permit Board first considers:
 - (ii) the intent of this Official Development By-law and all applicable Council policies and guidelines, and

(iii)height, bulk, location and overall design of the building and its effect on the site and on surrounding buildings and streets and existing views, with an emphasis on preserving and strengthening prevailing context and mitigating the impact on the liveability of adjacent residential areas and the impact on public areas such as parks and plazas.

Section 6 Sub-area 3 Powell Street/Japanese Village Japantown

6.1 Intent

The Powell Street/Japanese Village Japantown sub-area, outlined on Map 5, is intended to be a medium density mixed commercial-residential area, appropriate for retail, restaurant and other similar pedestrian-oriented uses at street level, and residential, commercial and office uses on upper floors. This sub-area should continue to provide shopping facilities which serve the day-to-day needs of local residents and workers of the Downtown Eastside Oppenheimer area.

The 300 and 400 blocks of Powell are also intended to be the core of the Japanese Village character area the heart of historic Japantown. Developments which recognize the area's unique ethnic history and which enhance its historical, architectural and cultural character are encouraged.

6.2 Uses

Add in appropriate alphabetical order and rename paragraphs:

Micro dwelling, subject to section 11.26 of the Zoning and Development By-law.

6.5 Density

6.5.1 The maximum density for any development shall be a floor space ratio of 1.0, except that the Development Permit Board may permit an increase in the maximum density provided that:

(a) any floor area, above a floor space ratio of 1.0, created after April 20, 1982: (i) for non-residential use;

(ii) for residential floor area and resulting in more than 4 additional units; (iii) from the conversion of sleeping, housekeeping or hotel units to dwelling units; or

(iv) for live-work use;

shall only be permitted if at least 20 percent of the floor area permitted above a floor space ratio of 1.0, or at least 20 percent of the additional residential units, is developed for social housing;

(d) the floor area shall not, in any case, exceed a floor space ratio of 2.5.

6.5.1 Subject to the provisions of subsection 6.5.2, the maximum floor space ratio for any development shall be 1.0, except that the Director of Planning or the Development Permit Board may permit an increase in the maximum density:

- (a) to a maximum floor space ratio of 2.5, if at least 60% of the residential units comprising not less than 40% of the gross floor area above a floor space ratio of 1.0 are developed as social housing and the remaining 40% of the residential units comprising not more than 60% of the gross floor area above a floor space ratio of 1.0 are developed as secured market rental housing; or
- (b) to a maximum floor space ratio of 4.5 if:
 - (i) the site has a frontage no greater than 45.7m;
 - (ii) all residential units are social housing, and
 - (iii) the Director of Planning or the Development Permit Board first considers:
 - (a) the intent of this Official Development By-law and all applicable Council policies and guidelines; and
 - (b) height, bulk, location and overall design of the building and its effect on the site and on surrounding buildings and streets and existing views, with an emphasis on preserving and strengthening prevailing context and mitigating the impact on the liveability of adjacent residential areas and the impact on public areas such as parks and plazas;
- 6.5.2. Despite the provisions of subsection 6.5.1, the Director of Planning or the Development Permit Board may permit an increase in the maximum floor space ratio to 1.5 for retail, service, manufacturing, or wholesale uses and accessory uses, if:
 - (d) the uses are existing as of [date of enactment];
 - (e) the uses are located on a site existing as of [date of enactment]; and
 - (f) there is no conversion of existing residential floor area.
- 6.5.2 6.5.3 The following shall be excluded in the computation of floor space ratio floor area:

(e) where exterior walls greater than 152 mm in thickness have been recommended by a Building Envelope Professional as defined in the Building By-law, the area of the walls exceeding 152 mm, but to a maximum exclusion of 152 mm thickness, except that this clause shall not apply to walls in existence prior to March 14, 2000.

(e) the area of exterior walls that exceeds 152 mm to a maximum exclusion of 152 mm, as recommended by a Building Envelope Professional to control building envelope leaks, and:

- (i) up to 51 mm in exterior walls that fall under Part 9 of the Building By-law, which provide RSI 2.88 (R-16) thermal insulation,
- (iv) up to 333 mm in exterior walls that fall under Part 9 of the Building By-law, which provide greater than effective RSI 3.85 (R-22) thermal insulation,

- (v) up to 533 mm in exterior walls that fall under Part 9 of the Building By-law, which provide greater than effective RSI 3.85 (R-22) of thermal insulation as verified by a Registered Professional, and
- (iv) up to 127 mm in exterior walls that fall under Part 3 of the Building By-law, which provide RSI 2.65 (R-15) thermal insulation in the overall wall surface as verified by a Registered Professional,

except that this section is not to apply to exterior walls in existence before May 31, 2011.

- 6.5.3 6.5.4 The following may be excluded in the computation of floor space ratio floor area:
- 6.5.5 Floor area excluded pursuant to sections 6.5.3 and 6.5.4 shall not be put to any use other than that which justified the exclusion.

6.6 Physical Form

6.6.1 Height

The minimum height of a building within this sub-area shall be 7 meters (approximately 23 feet; approximately two storeys). The maximum height shall be 15 meters (approximately 49 feet; approximately four storeys).

The Development Permit Board may permit an increase in the maximum height of a building with respect to any development provided it first considers:

(a) the height, bulk and location of the building and its effect on the site, surrounding buildings and street, and existing views;

(b) the effects of overall design on the general amenity of the area; and

(c) the intent of this Plan, all applicable policies and guidelines adopted by Council, and the submission of any advisory group.

The Director of Planning or the Development Permit Board may permit an increase in the maximum height of a building to a maximum of 22.8 m if

- (a) the site has a frontage no greater than 45.7 m,
- (b) all residential units are social housing, and
- (c) the Director of Planning or the Development Permit Board first considers:
 - (i) the intent of this Official Development By-law and all applicable Council policies and guidelines; and
 - (ii) height, bulk, location and overall design of the building and its effect on the site and on surrounding buildings and streets and existing views, with an emphasis on preserving and strengthening prevailing context and mitigating the impact on the liveability of adjacent residential areas and the impact on public areas such as parks and plazas;

Section 7 Sub-area 4 Alexander/Powell

7.2 Uses

Add in appropriate alphabetical order and rename paragraphs:

Micro dwelling, subject to section 11.26 of the Zoning and Development By-law.

7.5 Density

- 7.5.1 The maximum density for any development shall be a floor space ratio of 1.0, except that the Development Permit Board may permit an increase in the maximum density provided that:
 - (a) any floor area, above a floor space ratio of 1.0, created after April 20, 1982: (i) for non-residential use;

(ii) for residential floor area and resulting in more than 4 additional units; (iii) from the conversion of sleeping, housekeeping or hotel units to dwelling units; or

(iv) for live-work use;

shall only be permitted if at least 20 percent of the floor area permitted above a floor space ratio of 1.0, or at least 20 percent of the additional residential units, is developed for social housing;

(e) the floor area shall not, in any case, exceed a floor space ratio of 2.5.

7.5.1 Subject to the provisions of subsection 7.5.2, the maximum floor space ratio for any development shall be 1.0, except that the Director of Planning or the Development Permit Board may permit an increase in the maximum density:

(a) to a maximum floor space ratio of 2.5, if at least 60% of the residential units comprising not less than 40% of the gross floor area above a floor space ratio of 1.0 are developed as social housing and the remaining 40% of the residential units comprising not more than 60% of the gross floor area above a floor space ratio of 1.0 are developed as secured market rental housing; or

(b) to a maximum floor space ratio of 4.5 if:

- (i) the site has a frontage no greater than 45.7m;
- (ii) all residential units are social housing; and
- (iii)the Director of Planning or the Development Permit Board first considers:
 - (a) the intent of this Official Development By-law and all applicable Council policies and guidelines; and
 - (b) height, bulk, location and overall design of the building and its effect on the site and on surrounding buildings and streets and existing views, with an emphasis on preserving and strengthening prevailing context and mitigating the impact on the liveability of adjacent residential areas and the impact on public areas such as parks and plazas;

- 7.5.2. Despite the provisions of subsection 7.5.1, the Director of Planning or the Development Permit Board may permit an increase in the maximum floor space ratio to 1.5 for retail, service, manufacturing, or wholesale uses and accessory uses, if:
 - (g) the uses are existing as of [date of enactment];
 - (h) the uses are located on a site existing as of [date of enactment]; and
 - (i) there is no conversion of existing residential floor area."
- **7.5.2 7.5.3** The following shall be excluded in the computation of floor space ratio floor area:

(e) the area of exterior walls that exceeds 152 mm to a maximum exclusion of 152 mm, as recommended by a Building Envelope Professional to control building envelope leaks, and:

- (i) up to 51 mm in exterior walls that fall under Part 9 of the Building By-law, which provide RSI 2.88 (R-16) thermal insulation,
- (vi) up to 333 mm in exterior walls that fall under Part 9 of the Building By-law, which provide greater than effective RSI 3.85 (R-22) thermal insulation,
- (vii) up to 533 mm in exterior walls that fall under Part 9 of the Building By-law, which provide greater than effective RSI 3.85 (R-22) of thermal insulation as verified by a Registered Professional, and
- (iv) up to 127 mm in exterior walls that fall under Part 3 of the Building By-law, which provide RSI 2.65 (R-15) thermal insulation in the overall wall surface as verified by a Registered Professional,

except that this section is not to apply to exterior walls in existence before May 31, 2011.

- **7.5.3 7.5.4** The following may be excluded in the computation of floor space ratio floor area:
- 7.5.5 Floor area excluded pursuant to sections 7.5.3 and 7.5.4 shall not be put to any use other than that which justified the exclusion.

7.6 Physical Form

7.6.1 Height

The minimum height shall be 15 meters (approximately 49 feet; approximately four storeys).

The Development Permit Board may permit an increase in the maximum height of a building with respect to any development provided it first considers:

(a) the height, bulk and location of the building and its effect on the site, surrounding buildings and street, and existing views;

(b) the effects of overall design on the general amenity of the area; and

(c) the intent of this Plan, all applicable policies and guidelines adopted by Council, and the submission of any advisory group.

The Director of Planning or the Development Permit Board may permit an increase in the maximum height of a building to a maximum of 22.8 m if

- (a) the site has a frontage no greater than 45.7 m,
- (b) all residential units are social housing, and
- (c) the Director of Planning or the Development Permit Board first considers:
 - (i) the intent of this Official Development By-law and all applicable Council policies and guidelines; and
 - (ii) height, bulk, location and overall design of the building and its effect on the site and on surrounding buildings and streets and existing views, with an emphasis on preserving and strengthening prevailing context and mitigating the impact on the liveability of adjacent residential areas and the impact on public areas such as parks and plazas;

Appendix F

Single Room Accommodation By-law - Proposed Text Amendments

Notes:

- Deleted provisions have text struck out and newly inserted provisions are in **bold** text
- An amending bylaw will be prepared generally in accordance with the provisions listed below, subject to change and refinement prior to posting

Schedules - 1.4 Schedules A, and, B and C attached to this By-law form part of this By-law

Section 3 - Exemptions

3.1 Application for Exemption

3.1 (c) an owner, manager, or operator of a designated room that, from and after the enactment date to the date of application for the exemption, consists of more than 320 square feet. ; or

3.2 Exemption Application Requirements

An owner who wishes to claim an exemption under section 3.1 must give the Managing Director of Social Development Chief Housing Officer:

(a) an application for the exemption in the form prescribed by the Managing Director of Social Development Chief Housing Officer;

(d) such other information as the Managing Director of Social Development Chief Housing Officer or Council may require or as the applicant may wish to submit.

Section 4 - Conversion or Demolition

4.2 Application for conversion or demolition Application to Council for conversion or demolition permit

4.2. An Subject to the provisions of Section 4.3, an owner may apply to council for a permit approving the conversion or demolition of a designated room.

4.3 Application to Chief Housing Officer for conversion or demolition permit

4.3 Despite the provisions of section 4.2, an owner may apply to the Chief Housing Officer for a permit approving the conversion or demolition of a designated room if:

(a) the applicant is a provider of social housing;

(b) the conversion or demolition consists of upgrading a designated room to add bathroom or cooking facilities;

(c) the designated room will be used for social housing after the conversion or demolition; and,

(d) the upgraded designated room is secured as social housing through a housing agreement.

4.3 4.4 An applicant for a conversion or demolition permit An applicant for a conversion or demolition permit, pursuant to sections 4.2 or 4.3 must give the Managing Director of Social Development Chief Housing Officer:

(a) an application for the conversion or demolition permit in the form prescribed by the Managing Director of Social Development Chief Housing Officer;

(c) records **including** required under the Hotel Guest Registration Act or Hotel Room Tax Act, tax assessment records, guest ledgers, rent rolls and daily rent receipts, for the then current calendar year and for the three immediately preceding calendar years, in respect of the designated room, as the Managing Director of Social Development Chief Housing Officer or Council may require;

(d) such other information as the Managing Director of Social Development Chief Housing Officer or Council may require; and

(e) for an application pursuant to section 4.2, in addition to any application or other fee levied under any other city by-law, a non-refundable application fee of:

(i) \$1,000.00 in respect of the first 10 designated rooms, and

(ii) \$100.00 in respect of each additional designated room to a maximum of \$6,000.00-; and

(f) for an application pursuant to section 4.3, in addition to any application or other fee levied under any other city by-law, a non-refundable application fee of:

(i)\$100.00 in respect of the first 10 designated rooms; and

(ii)\$10.00 in respect of each additional designated room to a maximum of \$600.00.

4.4 4.5 An applicant for a conversion or demolition permit An applicant for a conversion or demolition permit for a designated room, pursuant to sections 4.2 and 4.3 must allow a city inspector to:

4.4A 4.6. When deciding on an application for a conversion or demolition permit, Council **or the Chief Housing Officer** must consider the recent history of the land and building, and the use and occupancy of the building, that is the subject of the application.

4.5 4.7 Council or the Chief Housing Officer may:

(a) require the owner to fulfil certain conditions before Council **or the Chief Housing Officer** approves the conversion or demolition permit, and issue the conversion or demolition permit only if the owner fulfills those conditions within 12 months after receiving notice of them;

(c) issue the conversion permit for a limited time;

(d) (c) issue the conversion or demolition permit; or

(e) (d) refuse to issue the conversion or demolition permit.

4.6 4.8 In addition to the conditions set out in section 193D(5) of the Vancouver Charter, Council **or the Chief Housing Officer** may:

(c) as a condition of approving a conversion or demolition permit for a designated room, require the owner to grant the city a section 219 covenant securing, to the

extent Council **or the Chief Housing Officer** considers necessary, the conditions attached to the conversion or demolition permit and the owner's obligations to comply with such conditions;

(d) as a condition of approving a conversion or demolition permit for a designated room, require the owner to execute and deliver to the city any instrument required by Council **or the Chief Housing Officer** as a condition of approving a conversion or demolition permit in form and substance satisfactory to the city's Director of Legal Services, and register such instrument in the Vancouver/New Westminster Land Title Office against title to the parcel of land on which the designated room is situate with priority of registration satisfactory to the city=s Director of Legal Services; (e) as a condition attached to a conversion or demolition permit for a designated room, allow the owner to rent the designated room to transient guests between June 1 and September 30 during one or more calendar years if the owner, to the satisfaction of and as required by Council:

(i) locates comparable or better accommodation at a comparable or lesser rent for the permanent resident of the designated room between June 1 and September 30,

(ii) arranges for the re-location of the permanent resident to such comparable accommodation, and pays actual moving expenses,

(iii) gives assurances that, during the balance of each year, the owner will rent the designated room to a permanent resident, and

(iv) gives the permanent resident re-located under section 4.6(e)(ii) the first right of refusal to re-let his or her designated room from and after October 1 at the rent the permanent resident paid immediately before June 1, arranges for the return of the permanent resident to his or her designated room, and pays actual moving expenses; (f e) as a condition attached to a conversion or demolition permit for a designated room, allow the owner to repair or alter the designated room or the improvements or fixtures in it if the owner, to the satisfaction of and as required by Council or the Chief Housing Officer provide:

(g f) as a condition attached to a conversion or demolition permit for a designated room, require the owner to agree with the city, on terms and conditions satisfactory to the city's Director of Legal Services, to allow city employees, from time to time and at any reasonable time, to enter the building containing the designated room to inspect the building and its rooms for compliance with this By-law:

(h) as a condition attached to a conversion *or demolition* permit for a limited time, require the owner to agree with the city, on terms and conditions satisfactory to the city's Director of Legal Services, on how and when the owner is to restore the applicable designated rooms to their status prior to issuance of the time-limited conversion permit.

4.7 4.9 An owner who obtains a conversion or demolition permit for a designated room may convert or demolish the designated room only in accordance with:
(b) the requirements set out in any instrument or heritage alteration permit required under section 4.6 4.8 or other instrument required as a condition of issuance of, or condition attached, to the conversion or demolition permit; and unless Council or the Chief Housing Officer, under section 4.9 4.11, revokes the conversion or demolition permit.

4.8 4.10 A conversion or demolition permit is valid for 12 months from the date of its issuance unless:

(c) Council or the Chief Housing Officer renews the conversion or demolition permit for 12 months or less as Council considers reasonable in the circumstances; or (d) Council, or the Chief Housing Officer, as a condition of issuing the conversion or demolition permit, establishes another period of time during which the conversion or demolition permit is to be valid.

4.9 4.11 Revocation of conversion or demolition permit

4.9 If a person breaches a condition attached to a conversion or demolition permit for a designated room or if Council or the Chief Housing Officer, issued the conversion or demolition permit on the basis of false, incorrect or misleading information, Council or the Chief Housing Officer, may revoke the permit.

4.10 4.12 If a conversion or demolition permit expires under section **4.8 4.10** or if Council or the Chief Housing Officer, revokes a conversion or demolition permit, the permit is to have no further force or effect, and the permit holder must not do anything further under the authority of the permit. **4.11 4.13**

4.12 Despite anything to the contrary in this By-law, an owner, manager, or operator may rent not more than 10%, at any one time, of all designated rooms in a building to transient guests but only if the Chief License Inspector permits such rental in case of an emergency, and the Chief License Inspector may also request an owner, manager,

or operator who has vacant rooms to provide accommodation to transient guests in case of emergency

4.13 4.14 The definition of "conversion" or "convert" in section 1.2 does not include the provision of accessory or amenity space in the following circumstances and subject to the following conditions:

(a) the Managing Director of Social Development Chief Housing Officer is satisfied that the accessory or amenity space is solely for the use or benefit of the permanent residents of the designated building, and consists of a use such as a kitchen, television room, medical room, or counselling office;

(b) if required by the Managing Director of Social Development Chief Housing Officer, the owner executes and delivers to the city a section 219 covenant, securing the accessory or amenity space solely for the use or benefit of such permanent residents, in form and substance satisfactory to the city's Director of Legal Services, and registers such covenant in the Vancouver/New Westminster Land Title Office against title to the parcel of land on which the designated building is situate with priority of registration satisfactory to the city's Director of Legal Services; and

4.14 4.15 If the owner does not fulfil the conditions referred to in section 4.5(a)**4.7(a)** within the later of 12 months after receiving notice of them and the date the development permit lapses or if Council or the **Chief Housing Officer** refuses to issue the conversion of demolition permit under section 4.5(e) **4.7(d)**, the application for the permit is to have no further force or effect.

SCHEDULE A

	COLUMN 1: MAIN CIVIC ADDRESS(ES)	COLUMN 2: LEGAL DESCRIPTION	COLUMN 3: SECONDARY CIVIC ADDRESS(ES)	COLUMN 4: CURRENT NAME OF BUILDING
1	210 ABBOTT ST.	PARCEL IDENTIFIER: 015-713- 237 LOT 7 BLOCK 2 OLD GRANVILLE TOWNSITE PLAN 168	214 & 216 ABBOTT ST.	DOMINION HOTEL
2	320 ABBOTT ST.	PARCEL IDENTIFIER: 006-306- 993 THE SOUTH 1/2 OF LOT 8 BLOCK 3 OLD GRANVILLE TOWNSITE PLAN 168		METROPOLE HOTEL
3	404 ABBOTT ST.	PARCEL IDENTIFIER: 006-854- 796 LOT 1 BLOCK 29 DISTRICT LOT 541 PLAN 210; PARCEL IDENTIFIER: 006-854- 826 LOT 2 BLOCK 29 DISTRICT LOT 541 PLAN 210; PARCEL IDENTIFIER: 006-854-842 THE WEST 10 FEET OF LOT 3 BLOCK 29 DISTRICT LOT 541 PLAN 210	418, 402 & 420 ABBOTT ST.; 84 W HASTINGS ST.	ABBOTT MANSIONS
4	455 ABBOTT ST.	PARCEL IDENTIFIER: 007-826- 991 LOT 22 BLOCK 28 DISTRICT LOT 541 PLAN 210; PARCEL IDENTIFIER:007-827- 032 LOT 23 BLOCK 28 DISTRICT LOT 541 PLAN 210		LOTUS HOTEL
5	90 ALEXANDER ST.	PARCEL IDENTIFIER: 015-705- 455 LOT 9 BLOCK 2 DISTRICT LOT 196 PLAN 184; PARCEL IDENTIFIER: 015-705-471 LOT 10 BLOCK 2 DISTRICT LOT 196 PLAN 184; PARCEL IDENTIFIER: 015-705-544 LOT 11, EXCEPT PART IN REFERENCE PLAN 1441, BLOCK 2 DISTRICT LOT 196 PLAN 184.	103 COLUMBIA ST.; 91 & 99 POWELL ST.	ALEXANDER RESIDENCE
6	313 ALEXANDER ST.	PARCEL IDENTIFIER: 015-818- 551 LOT 3 BLOCK 39 DISTRICT LOT 196 PLAN 196		KENWORTH ROOMS

	COLUMN 1: MAIN CIVIC ADDRESS(ES)	COLUMN 2: LEGAL DESCRIPTION	COLUMN 3: SECONDARY CIVIC ADDRESS(ES)	COLUMN 4: CURRENT NAME OF BUILDING
7	362 ALEXANDER ST.	PARCEL IDENTIFIER: 015-605- 540 LOT 19 BLOCK 40 DISTRICT LOT 196 PLAN 196		SEAVIEW APARTMENTS
8	500 & 502 ALEXANDER ST.	PARCEL IDENTIFIER: 015-602- 923 LOT 1 BLOCK 42 DISTRICT LOT 196 PLAN 196; PARCEL IDENTIFIER: 015-602- 931 LOT 2 BLOCK 42 DISTRICT LOT 196 PLAN 196	120 JACKSON AVE.	INTERNATIONAL INN
9	504 ALEXANDER ST.	PARCEL IDENTIFIER: 015-602- 966 LOT 3 BLOCK 42 DISTRICT LOT 196 PLAN 196; PARCEL IDENTIFIER: 015-602- 991 THE WEST 15 FEET OF LOT 4 BLOCK 42 DISTRICT LOT 196 PLAN 196		DECKER RESIDENCE
10	514 ALEXANDER ST.	PARCEL IDENTIFIER: 015-603- 130 LOT 8 BLOCK 42 DISTRICT LOT 196 PLAN 196		PHOENIX APARTMENTS
11	610 ALEXANDER ST.	PARCEL IDENTIFIER: 015-598- 136 LOT 2 BLOCK 43 DISTRICT LOT 196 PLAN 196; PARCEL IDENTIFIER: 015-598-144 LOT 3 BLOCK 43 DISTRICT LOT 196 PLAN 196	612 ALEXANDER ST.	LAUREL APARTMENTS
12	658 ALEXANDER ST.	PARCEL IDENTIFIER: 015-598- 501 LOT 12 BLOCK 43 DISTRICT LOT 196 PLAN 196		STAR BEACH HAVEN
13	666 ALEXANDER ST.	PARCEL IDENTIFIER: 015-598- 560 LOT 14 BLOCK 43 DISTRICT LOT 196 PLAN 196		OCEAN ROOMS
14	58 ALEXANDER ST.	PARCEL IDENTIFIER: 015-705- 439 LOT 8 BLOCK 2 DISTRICT LOT 196 PLAN 184	59 POWELL ST.	ALEXANDER RESIDENCE

	COLUMN 1: MAIN CIVIC ADDRESS(ES)	COLUMN 2: LEGAL DESCRIPTION	COLUMN 3: SECONDARY CIVIC ADDRESS(ES)	COLUMN 4: CURRENT NAME OF BUILDING
15	310 ALEXANDER ST.	PARCEL IDENTIFIER: 015-605- 396 LOT 3 BLOCK 40 DISTRICT LOT 196 PLAN 196; PARCEL IDENTIFIER:015-605- 400 LOT 4 BLOCK 40 DISTRICT LOT 196 PLAN 196; PARCEL IDENTIFIER:015-605-418 AMENDED LOT 5 (EXPLANATORY PLAN 3239) BLOCK 40 DISTRICT LOT 196 PLAN 196; PARCEL IDENTIFIER: 015-605-426 AMENDED LOT 6 (EXPLANATORY PLAN 3239) BLOCK 40 DISTRICT LOT 196 PLAN 196; PARCEL IDENTIFIER: 015-605-434 AMENDED LOT 7 (EXPLANATORY PLAN 3239) BLOCK 40 DISTRICT LOT 196 PLAN 196; PARCEL IDENTIFIER: 015-605-434 AMENDED LOT 7 (EXPLANATORY PLAN 3239) BLOCK 40 DISTRICT LOT 196 PLAN 196; PARCEL IDENTIFIER: 015-605-451 LOT 8 BLOCK 40 DISTRICT LOT 196 PLAN 196	320 ALEXANDER ST.	VETERANS MEMORIAL MANOR
16	36 BLOOD ALLEY SQUARE	PARCEL IDENTIFIER: 015-713- 318 LOT 11, EXCEPT PORTIONS IN REFERENCE PLAN 1457 AND 11078 BLOCK 2 OLD GRANVILLE TOWNSITE PLAN 168; PARCEL IDENTIFIER: 015-713-326 LOT 12, EXCEPT PART IN REFERENCE PLAN 11078, BLOCK 2 OLD GRANVILLE TOWNSITE PLAN 168 PARCEL IDENTIFIER: 015-713-334 LOT 13, EXCEPT PART IN REFERENCE PLAN 11078, BLOCK 2 OLD GRANVILLE TOWNSITE PLAN 168 ; PARCEL IDENTIFIER: 015-713- 342 LOT 14, EXCEPT (A) THE EAST 26 FEET AND (B) PART IN REFERENCE PLAN 11078, BLOCK 2 OLD GRANVILLE	30, 40, 44, 52 & 60 BLOOD ALLEY SQUARE; 23, 25, 33, 41, 45, 47, 49 & 51 W CORDOVA ST.	STANLEY/NEW FOUNTAIN

	COLUMN 1: MAIN CIVIC ADDRESS(ES)	COLUMN 2: LEGAL DESCRIPTION	COLUMN 3: SECONDARY CIVIC ADDRESS(ES)	COLUMN 4: CURRENT NAME OF BUILDING
		TOWNSITE PLAN 168		
17	313 CAMBIE ST.	PARCEL IDENTIFIER: 004-253- 183 LOT A OF LOTS 10 AND 11 BLOCK 11 DISTRICT LOT 541 PLAN 218; PARCEL IDENTIFIER: 004-253-248 AMENDED LOT B (SEE175514L) OF LOTS 10 AND 11 BLOCK 11 DISTRICT LOT 541 PLAN 218	315, 317,319, 321, 323 & 325 CAMBIE ST.	DANNY'S INN/ROOMS
18	322 CAMBIE ST.	PARCEL IDENTIFIER: 011-747- 684 THE SOUTH 25 FEET OF THE WEST 55 FEET OF LOT 8 BLOCK 4 OLD GRANVILLE TOWNSITE PLAN 168	324 CAMBIE ST.	MEVILLE ROOMS
19	340 CAMBIE ST.	PARCEL IDENTIFIER: 015-712- 931 LOT D (REFERENCE PLAN 1645) OF LOTS 9 AND 10 BLOCK 4 OLD GRANVILLE TOWNSITE PLAN 168		GASTOWN HOSTEL

	COLUMN 1: MAIN CIVIC ADDRESS(ES)	COLUMN 2: LEGAL DESCRIPTION	COLUMN 3: SECONDARY CIVIC ADDRESS(ES)	COLUMN 4: CURRENT NAME OF BUILDING
20	425 CAMPBELL AVE.	PARCEL IDENTIFIER: 004-766- 105 LOT C (REFERENCE PLAN 342) OF LOTS 21 AND 22 BLOCK 66 DISTRICT LOT 181 PLAN 196	427 & 429 CAMPBELL AVE.	ST. ELMO HOTEL/ROOMS
21	204 CARRALL ST.	PARCEL IDENTIFIER: 014-292- 491 THE SOUTH 42 FEET OF LOT 27 BLOCK 7 DISTRICT LOT 196 PLAN 184	202 & 206 CARRALL ST.	GLORY HOTEL
24 22	309 CARRALL ST.	PARCEL IDENTIFIER: 007-665- 610 THE EAST PART OF LOT 1 (REFERENCE PLAN 132) BLOCK 3 OLD GRANVILLE TOWNSITE PLAN 168	307, 313 & 315 CARRALL ST.; 2 & 6 W CORDOVA ST.	RAINIER HOTEL
25 23	412 CARRALL ST.	PARCEL IDENTIFIER: 003-545- 725 LOT 1 BLOCK 13 DISTRICT LOT 196 PLAN 184		PENNSYLVANIA HOTEL
26 24	488 CARRALL ST.	PARCEL IDENTIFIER: 010-870- 679 LOT A BLOCK 13 DISTRICT LOT 196 PLAN 6567		WEST HOTEL
27 25	303 COLUMBIA ST.	PARCEL IDENTIFIER: 015-691- 241 LOT 16 BLOCK 8 DISTRICT LOT 196 PLAN 184; PARCEL IDENTIFIER: 015-691- 276 LOT 17 BLOCK 8 DISTRICT LOT 196 PLAN 184	321 COLUMBIA ST.	NEW COLUMBIA HOTEL
28 26	351 COLUMBIA ST.	PARCEL IDENTIFIER: 005-320- 861, Lot 18 and Parcel Identifier: 014-950-219, Lot 19 and Parcel Identifier: 014-950-481, Lot 20, all of Block 8 District Lot 196 Plan 184	369 & 375 COLUMBIA ST.	EVERGREEN ROOMS
29 27	412 COLUMBIA ST.	PARCEL IDENTIFIER: 015-670- 775 LOT A (REFERENCE PLAN 213) OF 27 BLOCK 12 DISTRICT LOT 196 PLAN 184.	100 E HASTINGS ST.; 410 COLUMBIA ST.	COSY CORNER INN

	COLUMN 1: MAIN CIVIC ADDRESS(ES)	COLUMN 2: LEGAL DESCRIPTION	COLUMN 3: SECONDARY CIVIC ADDRESS(ES)	COLUMN 4: CURRENT NAME OF BUILDING
30 28	414 COLUMBIA ST.	PARCEL IDENTIFIER: 005-242- 991 THE SOUTH 50 FEET OF LOT 27 BLOCK 12 DISTRICT LOT 196 PLAN 184; PARCEL IDENTIFIER:005-242-983 LOT 28 BLOCK 12 DISTRICT LOT 196 PLAN 184	416 & 420 COLUMBIA ST.; 106 E HASTINGS ST.	YIN PING BENEVOLENT SOC.
31 29	42 E CORDOVA ST.	PARCEL IDENTIFIER: 015-691- 144 LOT 9 BLOCK 8 DISTRICT LOT 196 PLAN 184		CENTRAL RESIDENCE
32 30	50 E CORDOVA ST.	PARCEL IDENTIFIER: 012-633- 861 LOT 11 BLOCK 8 DISTRICT LOT 196 PLAN 184	52 E CORDOVA ST.	WONDER ROOMS
33 31	54 E CORDOVA ST.	PARCEL IDENTIFIER: 015-691- 217 LOT 12 BLOCK 8 DISTRICT LOT 196 PLAN 184	56 E CORDOVA ST.	CORDOVA'S RESIDENCE
34 32	100 E CORDOVA ST.	PARCEL IDENTIFIER: 024-756- 989 PARCEL B BLOCK 9 DISTRICT LOT 196 GROUP 1 NEW WESTMINSTER DISTRICT PLAN LMP45079	302 COLUMBIA ST.	BRIDGE HOUSING
35 33	139 E CORDOVA ST.	PARCEL IDENTIFIER: 004-410- 785 LOT 15 BLOCK 6 DISTRICT LOT 196 PLAN 184		UNITED ROOMS
36 34	512 E CORDOVA ST.	PARCEL IDENTIFIER: 015-584- 216 LOT 3 BLOCK 58 DISTRICT LOT 196 PLAN 196		SMILEY'S ROOMS
37 35	9 W CORDOVA ST.	PARCEL IDENTIFIER: 009-354- 492 LOT B BLOCK 2 OLD GRANVILLE TOWNSITE PLAN 10753	1 W CORDOVA ST.	BOULDER ROOMS
38 36	50 W CORDOVA ST.	PARCEL IDENTIFIER: 015-713- 067 LOT 5 BLOCK 3 OLD GRANVILLE TOWNSITE PLAN 168		HILDON HOTEL
39 37	57 W CORDOVA ST.	PARCEL IDENTIFIER: 004-776- 151 PARCEL A (REFERENCE PLAN 1457) OF LOT 11 BLOCK 2 OLD GRANVILLE TOWNSITE PLAN 168		TRAVELLER'S HOTEL

	COLUMN 1: MAIN CIVIC ADDRESS(ES)	COLUMN 2: LEGAL DESCRIPTION	COLUMN 3: SECONDARY CIVIC ADDRESS(ES)	COLUMN 4: CURRENT NAME OF BUILDING
40 38	368 E CORDOVA ST.	PARCEL IDENTIFIER: 007-630- 671 LOT A BLOCK 56 DISTRICT LOT 196 PLAN 15730		CORDOVA HOUSE
41 39	420 E CORDOVA ST.	PARCEL IDENTIFIER: 007-209- 223 LOT B BLOCK 57 DISTRICT LOT 196 PLAN 18161	412 E CORDOVA ST.	HUGH BIRD RESIDENCE
4 <u>2</u> 40	450 E CORDOVA ST.	PARCEL IDENTIFIER: 007-756- 836 LOT A BLOCK 57 DISTRICT LOT 196 PLAN 14669		OPPENHEIMER LODGE
43 41	535 E CORDOVA ST.	PARCEL IDENTIFIER: 007-584- 466 LOT A BLOCK 53 DISTRICT LOT 196 PLAN 16055		ANTOINETTE LODGE
44 42	604 E CORDOVA ST.	PARCEL IDENTIFIER: 023-179- 732 PARCEL A DISTRICT LOT 196 GROUP 1 NEW WESTMINSTER DISTRICT PLAN LMP24681	616 E CORDOVA ST.	UNION GOSPEL MISSION
4 5	803 DRAKE ST.	PARCEL IDENTIFIER: 014- 911-230 LOT D BLOCK 101 DISTRICT LOT 541 PLAN 1244		
46 43	124 DUNLEVY AVE.	PARCEL IDENTIFIER: 015-589- 277 LOT 1 BLOCK 41 DISTRICT LOT 196 PLAN 196; PARCEL IDENTIFIER: 015-589- 285 LOT 2 BLOCK 41 DISTRICT LOT 196 PLAN 196; PARCEL IDENTIFIER: 015-589- 293 LOT 3 BLOCK 41 DISTRICT LOT 196 PLAN 196; PARCEL IDENTIFIER: 015-589-307 LOT 4 BLOCK 41 DISTRICT LOT 196 PLAN 196; PARCEL IDENTIFIER: 015-589-315 LOT 5 BLOCK 41 DISTRICT LOT 196 PLAN 196; PARCEL IDENTIFIER: 015-589-331 LOT 6 BLOCK 41 DISTRICT LOT 196 PLAN 196		RODDAN LODGE

	COLUMN 1: MAIN CIVIC ADDRESS(ES)	COLUMN 2: LEGAL DESCRIPTION	COLUMN 3: SECONDARY CIVIC ADDRESS(ES)	COLUMN 4: CURRENT NAME OF BUILDING
47 44	143 DUNLEVY AVE.	PARCEL IDENTIFIER: 011-948- 302 LOT 22 BLOCK 40 DISTRICT LOT 196 PLAN 196; PARCEL IDENTIFIER: 011-948- 311 LOT 23 BLOCK 40 DISTRICT LOT 196 PLAN 196	131,135 & 139 DUNLEVY AVE.; 395, 397 & 399 POWELL ST.	NEW WINGS HOTEL
4 8 45	500 DUNSMUIR ST.	PARCEL IDENTIFIER: 015-471- 594 LOT 37 BLOCK 44 DISTRICT LOT 541 PLAN 210; PARCEL IDENTIFIER: 015-471- 608 LOT 38 BLOCK 44 DISTRICT LOT 541 PLAN 210 ; PARCEL IDENTIFIER: 015-471- 616 LOT 39 BLOCK 44 DISTRICT LOT 541 PLAN 210; PARCEL IDENTIFIER: 015-471- 624 LOT 40 BLOCK 44 DISTRICT LOT 541 PLAN 210		DUNSMUIR HOUSE
49 46	208 E GEORGIA ST.	PARCEL IDENTIFIER: 015-644- 278 LOT 1 BLOCK 20 DISTRICT LOT 196 PLAN 184; PARCEL IDENTIFIER: 015-644- 286 LOT 2 BLOCK 20 DISTRICT LOT 196 PLAN 184	212 E GEORGIA ST; 700 MAIN ST.	PACIFIC HOTEL
50 47	221 E GEORGIA ST.	PARCEL IDENTIFIER: 015-662- 128 LOT 12 BLOCK 17 DISTRICT LOT 196 PLAN 184		
	291 E GEORGIA ST.	PARCEL IDENTIFIER: 015-258- 904 LOT D OF LOTS 25 AND 26 BLOCK 17 DISTRICT LOT 196 PLAN 500	293 E GEORGIA ST.	ARNO ROOMS
52 49	527 E GEORGIA ST.	PARCEL IDENTIFIER: 015-145- 638 LOT 26 BLOCK 85 DISTRICT LOT 196 PLAN 196; PARCEL IDENTIFIER: 015-145- 654 LOT 27 BLOCK 85 DISTRICT LOT 196 PLAN 196	531 & 533 E GEORGIA ST.	CATHAY LODGE
53 50	628 E GEORGIA ST.	PARCEL IDENTIFIER: 003-492- 745 LOT 6 BLOCK 91 DISTRICT LOT 196 PLAN 196	630 E GEORGIA ST.	

	COLUMN 1: MAIN CIVIC ADDRESS(ES)	COLUMN 2: LEGAL DESCRIPTION	COLUMN 3: SECONDARY CIVIC ADDRESS(ES)	COLUMN 4: CURRENT NAME OF BUILDING
5 4 51	634 E GEORGIA ST.	PARCEL IDENTIFIER: 011-697- 482 LOT 7 BLOCK 91 DISTRICT LOT 196 PLAN 196		GEORGIA ROOMS
55 52	1218 E GEORGIA ST.	PARCEL IDENTIFIER: 014-596- 601 THE EAST 1/2 OF LOT 2, EXCEPT THE SOUTH 10 FEET NOW LANE, OF LOT 19 BLOCK A DISTRICT LOT 182 PLAN 176		
56 53	876 GRANVILLE ST.	PARCEL IDENTIFIER: 025-444- 638 LOT B BLOCK 63 DISTRICT LOT 541 GROUP 1 NEW WESTMINSTER DISTRICT PLAN BCP277	872 & 874 GRANVILLE ST.	STATE HOTEL
57 54	936 GRANVILLE ST.	PARCEL IDENTIFIER: 013-152- 637 LOT 8 BLOCK 73 DISTRICT LOT 541 PLAN 210; PARCEL IDENTIFIER:013-152-645 LOT 9 BLOCK 73 DISTRICT LOT 541 PLAN 210	932 GRANVILLE ST.	SIESTA ROOMS
58 55	1044 GRANVILLE ST.	PARCEL IDENTIFIER: 015-486- 559 LOT 8 BLOCK 83 DISTRICT LOT 541 PLAN 210; PARCEL IDENTIFIER: 015-486- 567 LOT 9 BLOCK 83 DISTRICT LOT 541 PLAN 210	1046 & 1048 GRANVILLE ST.	REGAL HOTEL
59 56	1060 GRANVILLE ST.	PARCEL IDENTIFIER: 015-486- 656 LOT 12 BLOCK 83 DISTRICT LOT 541 PLAN 210; PARCEL IDENTIFIER:015-486- 672 LOT 13 BLOCK 83 DISTRICT LOT 541 PLAN 210	1062 GRANVILLE ST.	VOGUE HOTEL
60 57	1125 GRANVILLE ST.	PARCEL IDENTIFIER: 003-533- 476 LOT 33 BLOCK 92 DISTRICT LOT 541 PLAN 210; PARCEL IDENTIFIER:003-533- 484 LOT 34 BLOCK 92 DISTRICT LOT 541 PLAN 210	1127 GRANVILLE ST.	HOTEL CLIFTON

	COLUMN 1: MAIN CIVIC ADDRESS(ES)	COLUMN 2: LEGAL DESCRIPTION	COLUMN 3: SECONDARY CIVIC ADDRESS(ES)	COLUMN 4: CURRENT NAME OF BUILDING
61 58	1161 GRANVILLE ST.	PARCEL IDENTIFIER: 012-594- 229 LOT 26 BLOCK 92 DISTRICT LOT 541 PLAN 210; PARCEL IDENTIFIER: 012-594- 237 LOT 27 BLOCK 92 DISTRICT LOT 541 PLAN 210	1163 GRANVILLE ST.	ST. HELEN'S HOTEL
62 59	1261 GRANVILLE ST.	PARCEL IDENTIFIER: 015-476- 120 LOT 26 BLOCK 102 DISTRICT LOT 541 PLAN 210; PARCEL IDENTIFIER: 015-476- 197 LOT 27 BLOCK 102 DISTRICT LOT 541 PLAN 210	1259 & 1263 GRANVILLE ST.	GRANVILLE HOTEL
63 60	1300 GRANVILLE ST.	PARCEL IDENTIFIER: 009-533- 419 LOT 1 BLOCK 113 DISTRICT LOT 541 PLAN 210; PARCEL IDENTIFIER: 009-533- 427 LOT 2 BLOCK 113 DISTRICT LOT 541 PLAN 210		YALE HOTEL
64	1336 GRANVILLE ST.	PARCEL IDENTIFIER: 009-533- 354 LOT A BLOCK 113 DISTRICT LOT 541 PLAN 9441		CECIL HOTEL
65	1390 GRANVILLE ST.	PARCEL IDENTIFIER: 015-497- 437 LOT 16 BLOCK 113 DISTRICT LOT 541 PLAN 210; PARCEL IDENTIFIER: 015-497- 461 LOT 17 BLOCK 113 DISTRICT LOT 541 PLAN 210		OLD CONTINENTAL
66 61	553 HAMILTON ST.	PARCEL IDENTIFIER: 015-488- 098 LOT 18 BLOCK 36 DISTRICT LOT 541 PLAN 210	555 HAMILTON ST.	DEL MAR HOTEL
67 62	25 E HASTINGS ST.	PARCEL IDENTIFIER: 015-691- 331 LOT 29 BLOCK 8 DISTRICT LOT 196 PLAN 184; PARCEL IDENTIFIER:015-691- 357 LOT 30 BLOCK 8 DISTRICT LOT 196 PLAN 184		NEW DODSON HOTEL

	COLUMN 1:	COLUMN 2: LEGAL	COLUMN 3:	COLUMN 4:
	MAIN CIVIC	DESCRIPTION	SECONDARY CIVIC	CURRENT NAME
	ADDRESS(ES)		ADDRESS(ES)	OF BUILDING
68	41 E HASTINGS	PARCEL IDENTIFIER: 015-691-	39 & 49 E HASTINGS ST.	UNIVERSAL
63	ST.	284 LOT 25 BLOCK 8	<i>57</i> G 4 <i>7</i> E 11/(511)(65 51)	ROOMS
05	51.	DISTRICT LOT 196 PLAN 184;		ROOMS
		PARCEL IDENTIFIER: 015-691-		
		292 LOT 26 BLOCK 8		
		DISTRICT LOT 196 PLAN 184;		
		PARCEL IDENTIFIER: 015-691-		
		314 LOT 27 BLOCK 8		
		DISTRICT LOT 196 PLAN 184		
69	52 E HASTINGS	PARCEL IDENTIFIER: 023-332-	56, 58 & 60 E HASTINGS	SHALDON HOTEL
64	SZ E HASTINGS ST.	891 LOT F DISTRICT LOT 196	ST.	SHALDON HOTEL
04	51.	GROUP 1 NEW WESTMINSTER	51.	
		DISTRICT PLAN LMP27049;		
		PARCEL IDENTIFIER: 015-669-		
		467 LOT 12 BLOCK 13		
		DISTRICT LOT 196 PL 184		
		DISTRICT LOT 190 PL 184		
70	101 E HASTINGS	PARCEL IDENTIFIER: 007-252-	360 COLUMBIA ST.	SUNRISE HOTEL
65	ST.	897 LOT 25 BLOCK 9	JOU COLONIDIA ST.	SUNKISE HUTEL
03	51.	DISTRICT LOT 196 PLAN 184;		
		PARCEL IDENTIFIER: 007-252-		
		927 LOT 26 BLOCK 9		
		DISTRICT LOT 196 PLAN 184		
		DISTRICT LOT 1901 LAN 184		
71	103 E HASTINGS	PARCEL IDENTIFIER: 010-184-	105 E HASTINGS ST.	HASTINGS ROOMS
66	ST.	414 AMENDED LOT 24 (SEE		
		67956K) BLOCK 9 DISTRICT		
		LOT 196 PLAN 184		
70		DADGEL IDENTIFIED 004 440		
72	122 E HASTINGS	PARCEL IDENTIFIER: 004-440-		BRANDIZ HOTEL
67	ST.	765 LOT 31 BLOCK 12		
		DISTRICT LOT 196 PLAN 184;		
1		PARCEL IDENTIFIER: 004-440-		
1		773 LOT 32 BLOCK 12		
		DISTRICT LOT 196 PLAN 184		
73	137 E HASTINGS	PARCEL IDENTIFIER: 015-686-	139 E HASTINGS ST.	WEST INN
68	ST.	647 LOT 18 BLOCK 9	$157 \pm 1135 \pm 1100 \pm 1$.	WEDT HAIN
00	51.	DISTRICT LOT 196 PLAN 184;		
1		PARCEL IDENTIFIER: 015-686-		
		078 LOT 19 BLOCK 9		
		DISTRICT LOT 196 PLAN 184		
		DISTRICT LOT 190 FLAIN 184		
L			1	1

	COLUMN 1: MAIN CIVIC ADDRESS(ES)	COLUMN 2: LEGAL DESCRIPTION	COLUMN 3: SECONDARY CIVIC ADDRESS(ES)	COLUMN 4: CURRENT NAME OF BUILDING
74 69	159 E HASTINGS ST.	PARCEL IDENTIFIER: 015-686- 531 THE WEST 0.5 FEET OF LOT 13 BLOCK 9 DISTRICT LOT 196 PLAN 184; PARCEL IDENTIFIER: 015-685-926 LOT 14 BLOCK 9 DISTRICT LOT 196 PLAN 184; PARCEL IDENTIFIER: 015-685-951 LOT 15 BLOCK 9 DISTRICT LOT 196 PLAN 184		BALMORAL HOTEL
75 70	160 E HASTINGS ST.	PARCEL IDENTIFIER: 013-263- 072 LOT 39 BLOCK 12 DISTRICT LOT 196 PLAN 184; PARCEL IDENTIFIER: 013-263- 111 LOT 40 BLOCK 12 DISTRICT LOT 196 PLAN 184		REGENT HOTEL
76 71	166 E HASTINGS ST.	PARCEL IDENTIFIER: 004-568- 273 LOT 42 BLOCK 12 DISTRICT LOT 196 PLAN 184		ROOSEVELT HOTEL
77 72	177 E HASTINGS ST.	PARCEL IDENTIFIER: 015-685- 730 LOT 11 BLOCK 9 DISTRICT LOT 196 PLAN 184	179 E HASTINGS ST.	WASHINGTON HOTEL
78 73	235 E HASTINGS ST.	PARCEL IDENTIFIER: 015-684- 091 LOT 11 BLOCK 10 DISTRICT LOT 196 PLAN 184		EMPRESS HOTEL
79 74	237 E HASTINGS ST.	PARCEL IDENTIFIER: 014-892- 553 LOT 12 BLOCK 10 DISTRICT LOT 196 PLAN 184		PHOENIX HOTEL
80 75	239 E HASTINGS ST.	PARCEL IDENTIFIER: 015-684- 105 LOT 13 BLOCK 10 DISTRICT LOT 196 PLAN 184	241 E HASTINGS ST.	BELMONT HOTEL/ROOMS
81 76	242 E HASTINGS ST.	PARCEL IDENTIFIER: 011-692- 103 LOT 32 BLOCK 11 DISTRICT LOT 196 PLAN 184	244 E HASTINGS ST.	MT EVEREST ROOMS
82 77	249 E HASTINGS ST.	PARCEL IDENTIFIER: 015-684- 121 LOT 15 BLOCK 10 DISTRICT LOT 196 PLAN 184	251 E HASTINGS ST.	AFTON HOTEL ROOMS
83 78	258 E HASTINGS ST.	PARCEL IDENTIFIER: 015-679- 926 LOT 29 BLOCK 11 DISTRICT LOT 196 PLAN 184	260 E HASTINGS ST.	SAVOY HOTEL

	COLUMN 1: MAIN CIVIC ADDRESS(ES)	COLUMN 2: LEGAL DESCRIPTION	COLUMN 3: SECONDARY CIVIC ADDRESS(ES)	COLUMN 4: CURRENT NAME OF BUILDING
84 79	261 E HASTINGS ST.	PARCEL IDENTIFIER: 002-860- 210 LOT 18 BLOCK 10 DISTRICT LOT 196 PLAN 184; PARCEL IDENTIFIER: 002-860- 368 LOT 19 BLOCK 10 DISTRICT LOT 196 PLAN 184	263 & 265 E HASTINGS ST.	WALTON HOTEL
85 80	341 E HASTINGS ST.	PARCEL IDENTIFIER: 015-584- 771 LOT 28 BLOCK 56 DISTRICT LOT 196 PLAN 196	343 E HASTINGS ST.	SUNWEST HOTEL
86 81	344 E HASTINGS ST.	PARCEL IDENTIFIER: 015-577- 015 LOT 9 BLOCK 71 DISTRICT LOT 196 PLAN 196; PARCEL IDENTIFIER: 015-577- 023 LOT 10 BLOCK 71 DISTRICT LOT 196 PLAN 196	342 & 346 E HASTINGS ST.	HAZELWOOD HOTEL
87 82	367 E HASTINGS ST.	PARCEL IDENTIFIER: 011-177- 225 LOT 23 BLOCK 56 DISTRICT LOT 196 PLAN 196	369 E HASTINGS ST.	HOLBORN HOTEL
88 83	389 E HASTINGS ST.	PARCEL IDENTIFIER: 015-584- 721 LOT 19 BLOCK 56 DISTRICT LOT 196 PLAN 196		
89 84	403 E HASTINGS ST.	PARCEL IDENTIFIER: 012-175- 030 LOT 30 BLOCK 57 DISTRICT LOT 196 PLAN 196; PARCEL IDENTIFIER: 012-175- 048 LOT 31 BLOCK 57 DISTRICT LOT 196 PLAN 196; PARCEL IDENTIFIER: 012-175- 056 LOT 32 BLOCK 57 DISTRICT LOT 196 PLAN 196		PATRICIA HOTEL
90 85	456 E HASTINGS ST.	PARCEL IDENTIFIER: 015-578- 054 LOT 11 BLOCK 70 DISTRICT LOT 196 PLAN 196		ORWELL HOTEL
91 86	561 E HASTINGS ST.	PARCEL IDENTIFIER: 015-584- 267 LOT 20 BLOCK 58 DISTRICT LOT 196 PLAN 196	563 E HASTINGS ST.	PATRICK ANTHONY RESIDENCE

	COLUMN 1: MAIN CIVIC ADDRESS(ES)	COLUMN 2: LEGAL DESCRIPTION	COLUMN 3: SECONDARY CIVIC ADDRESS(ES)	COLUMN 4: CURRENT NAME OF BUILDING
92 87	375 PRINCESS AVE.	PARCEL IDENTIFIER: 015-584- 232 LOT 17 BLOCK 58 DISTRICT LOT 196 PLAN 196; PARCEL IDENTIFIER: 015-584- 241 LOT 18 BLOCK 58 DISTRICT LOT 196 PLAN 196	573 & 577 E HASTINGS ST.; 335 PRINCESS AVE.	CARL ROOMS
93 88	635 E HASTINGS ST.	PARCEL IDENTIFIER: 007-955- 014 LOT 26 BLOCK 59 DISTRICT LOT 196 PLAN 196	637 E HASTINGS ST.	SHAMROCK HOTEL
94 89	769 E HASTINGS ST.	PARCEL IDENTIFIER: 012-331- 791 LOT 26 BLOCK 60 DISTRICT LOT 181 PLAN 196; PARCEL IDENTIFIER: 012-331- 813 LOT 27 BLOCK 60 DISTRICT LOT 181 PLAN 196		ASTORIA HOTEL
95 90	786 E HASTINGS ST.	PARCEL IDENTIFIER: 014-230- 810 LOT 17 BLOCK 67 DISTRICT LOT 181 PLAN 196; PARCEL IDENTIFIER: 014-230- 844 LOT 18 BLOCK 67 DISTRICT LOT 181 PLAN 196	782 & 784 E HASTINGS ST.	WOODBINE HOTEL
96 91	872 E HASTINGS ST.	PARCEL IDENTIFIER: 015-577- 937 LOT 15 BLOCK 66 DISTRICT LOT 181 PLAN 196		
97 92	1168 E HASTINGS ST.	PARCEL IDENTIFIER: 007-763- 301 LOT 14 BLOCK 14 OF BLOCK A DISTRICT LOT 182 PLAN 355		VERNON APARTMENTS
98 93	1190 E HASTINGS ST.	PARCEL IDENTIFIER: 009-103- 732 LOT 17 BLOCK 14 OF BLOCK A DISTRICT LOT 182 PLAN 355	1192 E HASTINGS ST.; 403, 405 & 407 VERNON DR.	ST. CLAIR NO. 2
99 94	5 W HASTINGS ST.	PARCEL IDENTIFIER: 014-235- 234 THE EAST 26 FEET OF LOT 16 BLOCK 3 OLD GRANVILLE TOWNSITE PLAN 168		CANADIAN NORTH STAR
100 95	7 W HASTINGS ST.	PARCEL IDENTIFIER: 015-713- 164 LOT 16, EXCEPT THE EAST 26 FEET, BLOCK 3 OLD GRANVILLE TOWNSITE PLAN	9 & 11 W HASTINGS ST.	BEACON HOTEL

	COLUMN 1: MAIN CIVIC ADDRESS(ES)	COLUMN 2: LEGAL DESCRIPTION	COLUMN 3: SECONDARY CIVIC ADDRESS(ES)	COLUMN 4: CURRENT NAME OF BUILDING
	ADDRESS(ES)	168		
101 96	18 W HASTINGS ST.	PARCEL IDENTIFIER: 015-650- 944 LOT 15, EXCEPT PART IN REFERENCE PLAN 895A, BLOCK 29 DISTRICT LOT 541 PLAN 210	16 W HASTINGS ST.	BURNS BLOCK
102 97	20 W HASTINGS ST.	PARCEL IDENTIFIER: 023-051- 442 LOT K BLOCK 29 DISTRICT LOT 541 GROUP 1 NEW WESTMINSTER DISTRICT PLAN LMP22692	30 W HASTINGS ST.	NEW PORTLAND HOTEL
103 98	29 W HASTINGS ST.	PARCEL IDENTIFIER: 011-882- 093 LOT C OF LOTS 13, 14 AND 15 BLOCK 3 OLD GRANVILLE TOWNSITE PLAN 1193	31 W HASTINGS ST.	COSMOPOLITAN HOTEL
104 99	33 W HASTINGS ST.	PARCEL IDENTIFIER: 011-698- 641 LOT B OF LOTS 13 TO 15 BLOCK 3 OLD GRANVILLE TOWNSITE PLAN 1193		CHELSEA INN
105 100	35 W HASTINGS ST.	PARCEL IDENTIFIER: 014-879- 697 LOT A OF LOTS 13 TO 15 BLOCK 3 OLD GRANVILLE TOWNSITE PLAN 1193	37 W HASTINGS ST.	PALACE HOTEL
106 101	74 W HASTINGS ST.	PARCEL IDENTIFIER: 015-499- 871 LOT 3, EXCEPT THE WEST 10 FEET, BLOCK 29 DISTRICT LOT 541 PLAN 210; PARCEL IDENTIFIER: 015-499-855 LOT 4 BLOCK 29 DISTRICT LOT 541 PLAN 210	78 W HASTINGS ST.	GRAND UNION HOTEL
107 102	106 W HASTINGS ST.	PARCEL IDENTIFIER: 003-414- 825 THE EAST 24.5 FEET OF LOT 20 BLOCK 28 DISTRICT LOT 541 PLAN 210; PARCEL IDENTIFIER: 003-413-209 LOT 21 BLOCK 28 DISTRICT LOT 541 PLAN 210	100, 102 & 104 W HASTINGS ST.; 415, 419, 421, 423 & 435 ABBOTT ST.	ARGYLE HOTEL/ARGYLE HOUSE

	COLUMN 1: MAIN CIVIC ADDRESS(ES)	COLUMN 2: LEGAL DESCRIPTION	COLUMN 3: SECONDARY CIVIC ADDRESS(ES)	COLUMN 4: CURRENT NAME OF BUILDING
108 103	116 W HASTINGS ST.	PARCEL IDENTIFIER: 009-180- 061 LOT 16 BLOCK 28 DISTRICT LOT 541 PLAN 210; PARCEL IDENTIFICATION: 009-180-079 LOT 17 BLOCK 28 DISTRICT LOT 541 PLAN 210	118 & 120 W HASTINGS ST.	GOLDEN CROWN HOTEL
109 104	404 HAWKS ST.	PARCEL IDENTIFIER: 015- 577-686 THE NORTH 1/2 OF LOT 1 BLOCK 66 DISTRICT LOT 181 PLAN 196; PARCEL IDENTIFIER: 015-577-783 THE NORTH 1/2 OF LOT 2 BLOCK 66 DISTRICT LOT 181 PLAN 196	800 & 802 E HASTINGS ST.	RICE BLOCK
110 105	420 HAWKS ST.	PARCEL IDENTIFIER: 015-577- 791 THE SOUTH 1/2 OF LOT 1 BLOCK 66 DISTRICT LOT 181 PLAN 196; PARCEL IDENTIFIER: 015-577-813 THE SOUTH 1/2 OF LOT 2 BLOCK 66 DISTRICT LOT 181 PLAN 196		
111 106	209 HEATLEY ST.	PARCEL IDENTIFIER:015-587- 142 LOT 15 BLOCK 52 DISTRICT LOT 196 PLAN 196; PARCEL IDENTIFIER:015-587- 169 LOT 16 BLOCK 52 DISTRICT LOT 196 PLAN 196	686 POWELL ST.	HARBOURFRONT HOSTEL
112 107	407 & 417 HEATLEY AVE. ; 684 E HASTINGS ST.	PARCEL IDENTIFIER: 015-576- 493 LOT 14 BLOCK 68 DISTRICT LOT 196 PLAN 196; PARCEL IDENTIFIER:015-576- 507 LOT 15 BLOCK 68 DISTRICT LOT 196 PLAN 196; PARCEL IDENTIFIER: 015-576- 515 LOT 16 BLOCK 68 DISTRICT LOT 196 PLAN 196	688, 692, 694 & 696 E HASTINGS ST.; 409 & 419 HEATLEY AVE.	HEATLEY APARTMENTS

	COLUMN 1: MAIN CIVIC ADDRESS(ES)	COLUMN 2: LEGAL DESCRIPTION	COLUMN 3: SECONDARY CIVIC ADDRESS(ES)	COLUMN 4: CURRENT NAME OF BUILDING
113 108	1119 HORNBY ST.	PARCEL IDENTIFIER: 008-192- 235 LOT 34 BLOCK 90 DISTRICT LOT 541 PLAN 210; PARCEL IDENTIFIER: 008-192- 243 LOT 35 BLOCK 90 DISTRICT LOT 541 PLAN 210	1117 HORNBY ST.	MURRAY HOTEL
114 109	306 JACKSON AVE.	PARCEL IDENTIFIER: 006-584- 969 LOT C BLOCK 58 DISTRICT LOT 196 PLAN 20525	322 JACKSON AVE.; 500 & 508 E CORDOVA ST.	B.C. ROOMS/JACKSON ROOMS
115 110	218 KEEFER ST.	PARCEL IDENTIFIER: 006-034- 195 LOT 41 BLOCK 17 DISTRICT LOT 196 PLAN 184	222 KEEFER ST.	KEEFER ROOMS
116 111	240 KEEFER ST.	PARCEL IDENTIFIER: 006-915- 566 LOT 38 BLOCK 17 DISTRICT LOT 196 PLAN 184		LUNG JEN BENEVOLENT
117 112	542 KEEFER ST.	PARCEL IDENTIFIER: 015-565- 360 LOT 9 BLOCK 85 DISTRICT LOT 196 PLAN 196		
118 113	558 KEEFER ST.	PARCEL IDENTIFIER: 015-565- 459 LOT 12 BLOCK 85 DISTRICT LOT 196 PLAN 196	560 KEEFER ST.	KEEFER LODGE
119 114	727 KEEFER ST.	PARCEL IDENTIFIER: 015-576- 337 LOT 35 BLOCK 76 DISTRICT LOT 181 PLAN 196		
120 115	812 KEEFER ST.	PARCEL IDENTIFIER: 004-262- 794 LOT 3 BLOCK 82 DISTRICT LOT 181 PLAN 196		
121 116	117 MAIN ST.	PARCEL IDENTIFIER: 004-207- 882 LOT 4 BLOCK 3 DISTRICT LOT 196 PLAN 184	119 MAIN ST.	MAIN HOTEL/ROOMS
122 117	205 MAIN ST.	PARCEL IDENTIFIER: 008-547- 009 LOT 1 BLOCK 6 DISTRICT LOT 196 PLAN 184; PARCEL IDENTIFIER: 008-547-017 LOT 2 BLOCK 6 DISTRICT LOT 196 PLAN 184	203 MAIN ST.	NO. 5 ORANGE

	COLUMN 1: MAIN CIVIC ADDRESS(ES)	COLUMN 2: LEGAL DESCRIPTION	COLUMN 3: SECONDARY CIVIC ADDRESS(ES)	COLUMN 4: CURRENT NAME OF BUILDING
123 118	235 MAIN ST.	PARCEL IDENTIFIER: 015-697- 266 LOT 7 BLOCK 6 DISTRICT LOT 196 PLAN 184; PARCEL IDENTIFIER: 006-934-161 LOT 8 BLOCK 6 DISTRICT LOT 196 PLAN 184	233, 237 & 239 MAIN ST.	JUBILEE ROOMS
124 119	172 E. CORDOVA ST.	PARCEL IDENTIFIER: 002-442- 442 LOT 1 BLOCK 9 DISTRICT LOT 196 PLAN 184	305 MAIN ST.; E CORDOVA ST.	JAY ROOMS
125 120	307 MAIN ST.	PARCEL IDENTIFIER: 015-685- 390 LOT 2 BLOCK 9 DISTRICT LOT 196 PLAN 184	309 & 311 MAIN ST.	VET'S ROOMS
126 121	507 MAIN ST.	PARCEL IDENTIFIER: 015-666- 425 LOT 3 BLOCK 15 DISTRICT LOT 196 PLAN 184; PARCEL IDENTIFIER: 015-666- 778 THE SOUTH 1 FOOT OF LOT 2 (REFERENCE PLAN 761) BLOCK 15 DISTRICT LOT 196 PLAN 184	509 MAIN ST.	PACIFIC ROOMS
127 122	796 MAIN ST.	PARCEL IDENTIFIER: 015-644- 316 LOT 10 BLOCK 20 DISTRICT LOT 196 PLAN 184		CREEKSIDE STUDENTS RESIDENCES
128 123	917 MAIN ST.	PARCEL IDENTIFIER: 015-642- 623 LOT 2 BLOCK 23 DISTRICT LOT 196 PLAN 184; PARCEL IDENTIFIER: 015-642- 631 LOT 3 BLOCK 23 DISTRICT LOT 196 PLAN 184; PARCEL IDENTIFIER: 015-642- 640 LOT 4 BLOCK 23 DISTRICT LOT 196 PLAN 184	915 MAIN ST.	COBALT HOTEL
129 124	928 MAIN ST.	PARCEL IDENTIFIER: 014-568- 845 LOT 6 BLOCK 24 DISTRICT LOT 196 PLAN 184; PARCEL IDENTIFIER: 014-568- 853 LOT 7 BLOCK 24 DISTRICT LOT 196 PLAN 184; PARCEL IDENTIFIER: 014-568- 888 THE NORTH 1.5 FEET OF THE EAST 49.42 FEET OF LOT 8 (REFERENCE PLAN 516A) BLOCK 24 DISTRICT LOT 196	930 MAIN ST.	OLD AMERICAN HOTEL

	COLUMN 1: MAIN CIVIC ADDRESS(ES)	COLUMN 2: LEGAL DESCRIPTION	COLUMN 3: SECONDARY CIVIC ADDRESS(ES)	COLUMN 4: CURRENT NAME OF BUILDING
		PLAN 184		
130 125	956 MAIN ST.	PARCEL IDENTIFIER: 004-284- 968 LOT 12 BLOCK 24 DISTRICT LOT 196 PLAN 184	958 MAIN ST.	THORTON PARK HOTEL
131 126	1012 MAIN ST.	PARCEL IDENTIFIER: 015-642- 488 LOT 18 BLOCK 24 DISTRICT LOT 196 PLAN 184	1014 MAIN ST.	STATION HOTEL
132 127	1038 MAIN ST.	PARCEL IDENTIFIER: 007-603- 916 LOT 22 BLOCK 24 DISTRICT LOT 196 PLAN 184; PARCEL IDENTIFIER: 007-603- 932 LOT 23 BLOCK 24 DISTRICT LOT 196 PLAN 184; PARCEL IDENTIFIER: 007-603- 967 LOT 24 BLOCK 24 DISTRICT LOT 196 PLAN 184		IVANHOE HOTEL
133 128	100 E PENDER ST.	PARCEL IDENTIFIER: 015-666- 603 LOT 24 BLOCK 15 DISTRICT LOT 196 PLAN 184	102 E PENDER ST.	NEW SUN AH HOTEL
134 129	110 E PENDER ST.	PARCEL IDENTIFIER: 015-666- 611 LOT 26 BLOCK 15 DISTRICT LOT 196 PLAN 184; PARCEL IDENTIFIER: 015-666- 808 LOT 27 EXCEPT PART IN REFERENCE PLAN 450, BLOCK 15 DISTRICT LOT 196 PLAN 184	112 & 116 E PENDER ST.	Chinese Freemasons
135 130	137 E PENDER ST.	PARCEL IDENTIFIER: 015-670- 554 LOT 15 BLOCK 12 DISTRICT LOT 196 PLAN 184	139 E PENDER ST.	ASIA HOTEL

	COLUMN 1: MAIN CIVIC ADDRESS(ES)	COLUMN 2: LEGAL DESCRIPTION	COLUMN 3: SECONDARY CIVIC ADDRESS(ES)	COLUMN 4: CURRENT NAME OF BUILDING
136 131	228 E PENDER ST.	PARCEL IDENTIFIER: 015-664- 171 LOT 37 BLOCK 16 DISTRICT LOT 196 PLAN 184	230 E PENDER ST.	
137 132	258 E PENDER ST.	PARCEL IDENTIFIER: 015-664- 023 LOT 30 BLOCK 16 DISTRICT LOT 196 PLAN 184; PARCEL IDENTIFIER: 015-664- 040 LOT 31 BLOCK 16 DISTRICT LOT 196 PLAN 184 ; PARCEL IDENTIFIER: 015-664- 066 LOT 32 BLOCK 16 DISTRICT LOT 196 PLAN 184	254, 256, 260,& 262 E PENDER ST.	MAY WAH HOTEL
138 133	300 E PENDER ST.	PARCEL IDENTIFIER: 008-706- 212 LOT A BLOCK 122 DISTRICT LOT 196 PLAN 13208		CHINA VILLA
139 134	349 E PENDER ST.	PARCEL IDENTIFIER: 006-688- 381 LOT 21 BLOCK 71 DISTRICT LOT 196 PLAN 196; PARCEL IDENTIFIER: 006-688- 462 THE EAST 1/2 OF LOT 22 BLOCK 71 DISTRICT LOT 196 PLAN 196; PARCEL IDENTIFIER: 014-685-396 THE WEST 1/2 OF LOT 22 BLOCK 71 DISTRICT LOT 196 PLAN 196	359 E PENDER ST.	
140 135	431 E PENDER ST.	PARCEL IDENTIFIER: 015-578- 771 LOT 26 BLOCK 70 DISTRICT LOT 196 PLAN 196		PINE CRANE VILLA
141 136	575 E PENDER ST.	PARCEL IDENTIFIER: 015-677- 311 LOT 19 BLOCK 69 DISTRICT LOT 196 PLAN 196	577 E PENDER ST.	ARLINGTON ROOMS
142 137	832 E PENDER ST.	PARCEL IDENTIFIER: 015-574- 091 LOT 7 BLOCK 77 DISTRICT LOT 181 PLAN 196	836 E PENDER ST.	HAM APARTMENTS

	COLUMN 1		COLUMN 2	
	COLUMN 1:	COLUMN 2: LEGAL	COLUMN 3:	COLUMN 4:
	MAIN CIVIC	DESCRIPTION	SECONDARY CIVIC	CURRENT NAME
	ADDRESS(ES)		ADDRESS(ES)	OF BUILDING
143	853 E PENDER ST.	PARCEL IDENTIFIER: 015-578-		ROSE GARDEN
138		402 LOT 29 BLOCK 66		CO-OP
		DISTRICT LOT 181 PLAN 196;		
		PARCEL IDENTIFIER: 015-578-		
		411 LOT 30 BLOCK 66		
		DISTRICT LOT 181 PLAN 196;		
		PARCEL IDENTIFIER: 015-578-		
		429 LOT 31 BLOCK 66		
		DISTRICT LOT 181 PLAN 196;		
		PARCEL IDENTIFIER:015-578-		
		437 LOT 32 BLOCK 66		
		DISTRICT LOT 181 PLAN 196;		
		PARCEL IDENTIFIER: 015-578-		
		453 LOT 33 BLOCK 66		
		DISTRICT LOT 181 PLAN 196;		
		PARCEL IDENTIFIER: 015-578-		
		461 LOT 34 BLOCK 66		
		DISTRICT LOT 181 PLAN 196		
144	31 W PENDER ST.	PARCEL IDENTIFIER: 009-432-		PENDER HOTEL
139		736 LOT B (SEE 363856L) OF		
107		LOT 31 BLOCK 29 DISTRICT		
		LOT 541 PLAN 210		
145	81 W PENDER ST.	PARCEL IDENTIFIER: 006-116-	83 W PENDER ST.	ARCO HOTEL
140		540 LOT 39 BLOCK 29		
		DISTRICT LOT 541 PLAN 210		
146	165 W PENDER	PARCEL IDENTIFIER: 010-401-	163 & 167 W PENDER	AVALON HOTEL /
141	ST.	113 LOT 34 BLOCK 28	ST., 175 W. PENDER ST.	ROOMS
	51.	DISTRICT LOT 541 PLAN 210;		Rooms
		PARCEL IDENTIFIER: 010-401-		
		130 LOT 35 BLOCK 28		
		DISTRICT LOT 541 PLAN 210;		
		PARCEL IDENTIFIER: 015-501-		
		922, LOT 36 BLOCK 28		
		DISTRICT LOT 541 PLAN 210		
147	429 W PENDER	PARCEL IDENTIFIER: 003-122-	433 W PENDER ST.	PARK HOTEL
142	ST.	620 LOT 16 BLOCK 25	+55 WILNDER SI.	APARTMENTS
144	51.	DISTRICT LOT 541 PLAN 210		
148	620 W PENDER	PARCEL IDENTIFIER: 009-123-	622 W PENDER ST.	PENDER PLACE
143	ST.	636 LOT 7 BLOCK 33		HOTEL
		DISTRICT LOT 541 PLAN 210		
		1		

	COLUMN 1: MAIN CIVIC ADDRESS(ES)	COLUMN 2: LEGAL DESCRIPTION	COLUMN 3: SECONDARY CIVIC ADDRESS(ES)	COLUMN 4: CURRENT NAME OF BUILDING
149 144	43 POWELL ST.	PARCEL IDENTIFIER: 006-926- 908 LOT B BLOCK 2 DISTRICT LOT 196 PLAN 19896	41,45 & 49 POWELL ST.	EUROPE HOTEL
150 145	55 POWELL ST.	PARCEL IDENTIFIER: 015-705- 404 LOT 7 BLOCK 2 DISTRICT LOT 196 PLAN 184		GRAND TRUNK ROOMS
151 146	124 POWELL ST.	PARCEL IDENTIFIER: 015-697- 452 LOT 33 BLOCK 6 DISTRICT LOT 196 PLAN 184; PARCEL IDENTIFIER: 015-697- 461 LOT 34 BLOCK 6 DISTRICT LOT 196 PLAN 184	122 POWELL ST.	HAMPTON HOTEL
152 147	134 POWELL ST.	PARCEL IDENTIFIER: 004-340- 353 LOT 36 BLOCK 6 DISTRICT LOT 196 PLAN 184; PARCEL IDENTIFIER: 004-340-370 LOT 37 BLOCK 6 DISTRICT LOT 196 PLAN 184	132 & 136 POWELL ST.	LUCKY LODGE
153 148	259 POWELL ST.	PARCEL IDENTIFIER: 015-701- 476 LOT 17 BLOCK 4 DISTRICT LOT 196 PLAN 184	261 POWELL ST.	YORK ROOMS
154 149	316 POWELL ST.	PARCEL IDENTIFIER: 015-601- 064 LOT 4 BLOCK 55 DISTRICT LOT 196 PLAN 196; PARCEL IDENTIFIER: 015-601- 242 LOT 5 BLOCK 55 DISTRICT LOT 196 PLAN 196	318 & 324 POWELL ST.	LION HOTEL
155 150	326 POWELL ST.	PARCEL IDENTIFIER: 015-601- 919 LOT 6 BLOCK 55 DISTRICT LOT 196 PLAN 196	328 POWELL ST.	KING ROOMS
156 151	346 POWELL ST.	PARCEL IDENTIFIER: 015-601- 935 LOT 9 BLOCK 55 DISTRICT LOT 196 PLAN 196; PARCEL IDENTIFIER: 015-601- 943 LOT 10 BLOCK 55 DISTRICT LOT 196 PLAN 196; PARCEL IDENTIFIER: 015-601- 951 LOT 11 BLOCK 55 DISTRICT LOT 196 PLAN 196	342,344,348 & 350 POWELL ST.	CENTENNIAL ROOMS

	COLUMN 1: MAIN CIVIC ADDRESS(ES)	COLUMN 2: LEGAL DESCRIPTION	COLUMN 3: SECONDARY CIVIC ADDRESS(ES)	COLUMN 4: CURRENT NAME OF BUILDING
157 152	376 POWELL ST.	PARCEL IDENTIFIER: 015-602- 001 LOT 15 BLOCK 55 DISTRICT LOT 196 PLAN 196; PARCEL IDENTIFIER: 015-602- 176 LOT 16 BLOCK 55 DISTRICT LOT 196 PLAN 196	374 POWELL ST.	SAKURA-SO
158 153	390 POWELL ST.	PARCEL IDENTIFIER: 011-924- 764 LOT 18 BLOCK 55 DISTRICT LOT 196 PLAN 196; PARCEL IDENTIFIER: 011-924- 772 LOT 19 BLOCK 55 DISTRICT LOT 196 PLAN 196; PARCEL IDENTIFIER: 011-924- 781 LOT 20 BLOCK 55 DISTRICT LOT 196 PLAN 196	394,396 & 398 POWELL ST.; 211 & 215 DUNLEVY AVE.	NEW WORLD HOTEL
159 154	401 POWELL ST.	PARCEL IDENTIFIER: 003-430- 707 LOT 31 BLOCK 41 DISTRICT LOT 196 PLAN 196; PARCEL IDENTIFIER:003-430- 693 LOT 32 BLOCK 41 DISTRICT LOT 196 PLAN 196	403 POWELL ST.	MARR HOTEL
160 155	437 POWELL ST.	PARCEL IDENTIFIER: 015-589- 412 LOT 24 BLOCK 41 DISTRICT LOT 196 PLAN 196; PARCEL IDENTIFIER: 015-589- 421 LOT 25 BLOCK 41 DISTRICT LOT 196 PLAN 196	439 & 441 POWELL ST.	MING SUNG READING ROOMS
161 156	556 POWELL ST.	PARCEL IDENTIFIER: 015-586- 057 LOT 12 BLOCK 53 DISTRICT LOT 196 PLAN 196	558 POWELL ST.	POWELL ROOMS
162 157	566 POWELL ST.	PARCEL IDENTIFIER: 008-373- 558 LOT 13 BLOCK 53 DISTRICT LOT 196 PLAN 196		PHOENIX APTS
163 158	568 POWELL ST.	PARCEL IDENTIFIER: 010-344- 063 LOT 14 BLOCK 53 DISTRICT LOT 196 PLAN 196		HAMPTON ROOMS

	COLUMN 1:	COLUMN 2: LEGAL	COLUMN 3:	COLUMN 4:
	MAIN CIVIC	DESCRIPTION	SECONDARY CIVIC	CULUMIN 4: CURRENT NAME
	ADDRESS(ES)		ADDRESS(ES)	OF BUILDING
164	606 POWELL ST.	PARCEL IDENTIFIER: 015-370-		DRAKE HOTEL
159	00010WEEE 51.	089 LOT 1 BLOCK 52		DIGINE HOTEL
107		DISTRICT LOT 196 PLAN 196;		
		PARCEL IDENTIFIER: 015-370-		
		101 LOT 2 BLOCK 52		
		DISTRICT LOT 196 PLAN 196;		
		PARCEL IDENTIFIER: 015-370-		
		135 LOT 3 BLOCK 52		
		DISTRICT LOT 196 PLAN 196;		
		PARCEL IDENTIFIER: 015-370-		
		160 LOT 4 BLOCK 52		
		DISTRICT LOT 196 PLAN 196		
165	215 PRINCESS	PARCEL IDENTIFIER: 015-586-	578, 580 & 582 POWELL	PRINCESS LODGE
160	AVE.	073 LOT 15 BLOCK 53	ST.	
		DISTRICT LOT 196 PLAN 196;		
		PARCEL IDENTIFIER: 015-586-		
		090 LOT 16 BLOCK 53		
		DISTRICT LOT 196 PLAN 196		
166	230 PRINCESS	PARCEL IDENTIFIER: 015-047-		HARBOUR ROOMS
161	AVE.	105 LOT D OF LOTS 31 AND 32		
		BLOCK 52 DISTRICT LOT 196		
		PLAN 971		
167	236 PRINCESS	PARCEL IDENTIFIER: 010-156-		
162	AVE.	518 LOT C OF LOTS 31 AND		
		32 BLOCK 52 DISTRICT LOT		
160	553 PRIOR ST.	196 PLAN 971 PARCEL IDENTIFIER: 015-562-		HING MEE
168 163	555 PRIOR ST.	174 LOT 22, EXCEPT THE		SOCIETY
105		NORTH 6 FEET NOW LANE,		SOCIETI
		BLOCK 102 DISTRICT LOT 196		
		PLAN 196		
169	518 RICHARDS	PARCEL IDENTIFIER: 012-520-		MARBLE ARCH
164	ST.	896 LOT 34, EXCEPT THE		HOTEL
		SOUTH 0.083 FEET, BLOCK 35		
		DISTRICT LOT 541 PLAN 210;		
		PARCEL IDENTIFIER: 012-520-		
		918 LOT 35 BLOCK 35		
		DISTRICT LOT 541 PLAN 210;		
		PARCEL IDENTIFIER: 012-520-		
		942 LOT 36 BLOCK 35		
		DISTRICT LOT 541 PLAN 210		

	COLUMN 1: MAIN CIVIC ADDRESS(ES)	COLUMN 2: LEGAL DESCRIPTION	COLUMN 3: SECONDARY CIVIC ADDRESS(ES)	COLUMN 4: CURRENT NAME OF BUILDING
170	577 RICHARDS ST.	PARCEL IDENTIFIER: 015-488- 811 LOT 20 BLOCK 34 DISTRICT LOT 541 PLAN 210	579 RICHARDS ST.	HOTEL ST CLAIR
171 165	1203 SEYMOUR ST.	PARCEL IDENTIFIER: 015-344- 835 LOT C (SEE 579565L) OF LOTS 37 AND 38 BLOCK 103 DISTRICT LOT 541 PLAN 210	612 DAVIE ST.	CANADIAN HOTEL
172 166	716 SMITHE ST.	PARCEL IDENTIFIER: 012-849- 235 LOT 37 BLOCK 72 DISTRICT LOT 541 PLAN 210; PARCEL IDENTIFIER: 012-849- 243 LOT 38 BLOCK 72 DISTRICT LOT 541 PLAN 210	901 GRANVILLE ST.; 722 SMITHE ST.	GRESHAM
173 167	320 UNION ST.	PARCEL IDENTIFIER: 015-555- 216 LOT 4 BLOCK 104 DISTRICT LOT 196 PLAN 196; PARCEL IDENTIFIER: 015-555- 232 THE WEST 1/2 OF LOT 5 BLOCK 104 DISTRICT LOT 196 PLAN 196		
174 168	406 UNION ST.	PARCEL IDENTIFIER: 011-151- 811 LOT A OF LOTS 1 AND 2 BLOCK 103 DISTRICT LOT 196 PLAN 775	408 & 410 UNION ST.	LOW YOUNG COURT
175 169	468 UNION ST.	PARCEL IDENTIFIER: 013-487- 957 LOT 14, EXCEPT THE SOUTH 6 FEET NOW LANE, BLOCK 103 DISTRICT LOT 196 PLAN 196		LUCKY ROOMS
176 170	102 WATER ST.	PARCEL IDENTIFIER: 015-712- 826 LOT 1 BLOCK 5 OLD GRANVILLE TOWNSITE PLAN 168	104 & 108 WATER ST.; 203, 205, 207, 209, 219 & 221 ABBOTT ST.	WINTER'S RESIDENCE
177 171	110 WATER ST.	PARCEL IDENTIFIER: 015-712- 834 THE EAST 1/2 OF LOT 2 BLOCK 5 OLD GRANVILLE TOWNSITE PLAN 168		GASTOWN HOTEL
178 172	122 WATER ST.	PARCEL IDENTIFIER: 014-190- 656 THE WEST 1/2 OF LOT 2 BLOCK 5 OLD GRANVILLE TOWNSITE PLAN 168	114 WATER ST.	COLONIAL RESIDENCE

SCHEDULE B

NOTICE OF SINGLE ROOM ACCOMMODATION DESIGNATION



CITY OF VANCOUVER

Housing Centre

ALL ROOMS OR ROOM NUMBERS:

OF THE

(Name of the SRA Designated Building)

AT

(Civic Address of the SRA Designated Building)

MUST PROVIDE SINGLE ROOM ACCOMMODATION TO PERMANENT RESIDENTS AS DESIGNATED BY THE SINGLE ROOM ACCOMMODATION BY-LAW NO.8733 ENACTED BY THE CITY OF VANCOUVER ON OCTOBER 21, 2003.

In Accordance with Section 2.2 of the Single Room Accommodation By-law, this Notice must be permanently posted in a conspicuous location at the front desk or in the lobby or public entrance of the above building.

NO PERSON SHALL REVERSE, ALTER, DEFACE, COVER, REMOVE OR IN ANY WAY TAMPER WITH THIS NOTICE UNLESS AUTHORIZED BY THE MANAGING DIRECTOR OF SOCIAL DEVELOPMENT Chief Housing Officer

For more information on City By-laws contact 311: City of Vancouver Housing Centre 604.871.6046

SCHEDULE C (LETTERHEAD: NAME AND ADDRESS OF SRA) <u>ROOM REGISTRATION FORM</u>

	Room	No	
Occupant's			
Name: Mr./Mrs./Ms (Last name)			
(Last name)	(FIrst Name)	(Middle Initial)	
Date of Birth:// /	/		
Identification (ontional)	ř		
Identification (optional)(e.g.,E	CID, Birth Certificate, Drive	_ r's license, etc)	
Occupancy Type: DAILY/WEEł			
Date of Arrival or: /	/ / Date of Depa	arture or: / /	
Date of Arrival or:/ Start of Tenancy M D	Y End of Tenar	ncy M D Y	
This section must be filled out if a t	ourist or daily or weekly t	enant occupies this room	
Permanent			
Home Address:			
	-Number/Street Name	2)	
(City)	(Cou	ntry)	
Identification			
(Driver's License No	. or Passport include City	or Country of origin of ID)	
Emergency Contact Informatio			
In case of emergency, contact	·		
	(Name)		
Relationship:		Tel #:	
Doctor's Name			
Doctor's Address		_ Tel #	
Signature of Occupant In accordance with Section 5.2 of the Single	Dat	e:	
In accordance with Section 5.2 of the Single then current calendar year and the three im			

In accordance with Section 5.2 of the Single Room Accommodation By-law, an owner must maintain within the building, for the then current calendar year and the three immediately preceding calendar years, records pertaining to each of the designated rooms including: (a) a room registration form completed for each occupant of each designated room; and (b) property tax assessment records; and (c) guest ledgers; and (d) rent receipts showing the room number, name of each permanent resident or transient guest, amount of rent, and period of time to which the rent payment applies. For more information contact the City of Vancouver **311** Housing Centre at 604.871.6434

Appendix G

Zoning and Development Bylaw Text Amendments

Notes:

- Deleted provisions have text struck out and newly inserted provisions are in **bold** text
- An amending bylaw will be prepared generally in accordance with the provisions listed below, subject to change and refinement prior to posting

Section 2 - Definitions

Add in alphabetical order:

"Micro dwelling", which means a self contained residential unit which is no less than 23.2 m^2 and no more than 29.7 m^2

Section 10.21 - 10.21 Dwelling Units

10.21.2 The Subject to the provisions of section 10.21.7, the floor area of each:

At the end of Section 10.21 add:

10.21.7 The minimum requirements regarding floor area in section 10.21.2 do not apply to the conversion or demolition of a room designated under the Single Room Accommodation By-law to add bathroom and cooking facilities."

Section 11 - Additional Regulations:

At the end of Section 11, add:

- 11.26 Micro dwelling
- 11.26.1 A micro dwelling must be at least 29.7 m2, except that the Director of Planning or the Development Permit Board may relax the permitted floor area of a micro dwelling unit to a minimum of 23.2 m2 if:

(a) the Director of Planning or the Development Permit Board first considers all applicable Council policies and guidelines, and
(b) the micro dwelling is part of a development which has a covenant or housing agreement registered against title restricting its use to secured market rental housing or social housing, for the longer of 60 years or the life of the building.

11.26.2 A micro dwelling shall only be permitted in:

(a) HA-1 and HA-1A districts;

(b) HA-2 district;

(c) that area of the FC-1 District north of National Avenue;

(d) Downtown-Eastside Oppenheimer District;

(f) that area of the Downtown District that is denoted as C2 on Map 1 of the Downtown Official Development Plan.

11.26.3 No more than one person shall occupy a micro dwelling."

HA-1 and HA-1A Districts Schedule, in Section 3.2.DW, add in the appropriate alphabetical order:

• Micro dwelling, subject to the provisions of section 11.26 of this By-law

HA-2 District Schedule, in Section 3.2.DW, add in the appropriate alphabetical order:

• Micro dwelling, subject to the provisions of section 11.26 of this By-law

FC-1 District Schedule, in Section 3.2.DW add, in the appropriate alphabetical order:

• Micro dwelling, subject to the provisions of section 11.26 of this By-law

Appendix H

MICRO DWELLING POLICIES AND GUIDELINES

Intent

The intent of these guidelines is to encourage the creation of new livable, affordable micro dwelling rental units in the Downtown Eastside. Micro dwellings will preferably be located in buildings with a variety of unit sizes and located in close proximity to open green space, commercial, and community and recreational facilities. The aim of these policies and guidelines are to provide flexibility to achieve the City's affordable housing objectives for replacement housing for low-income singles and affordable housing for moderate income renters in the Downtown Eastside.

Application

These policies and guidelines are to be used in conjunction with the Zoning and Development Bylaw, the Downtown Official Development Plan (Victory Square or C2) or a CD-1 Bylaw, the Downtown Eastside Oppenheimer District Official Development Plan (Victory Square), the HA-1 and HA-1A (Chinatown), HA-2 (Gastown), and FC-1 (the area North of National Avenue) and the Rezoning Policy for the Downtown Eastside which permit a Micro Dwelling Unit as illustrated in the map below. These policies and guidelines should be consulted in seeking approval for this conditional use.



The Micro Dwelling Unit policies and guidelines are only applicable for development permit applications and applicants should also refer to the Vancouver Building By-law and depending on type of rental, applicants should also refer to the Social Housing Design Guidelines and the Rental 100 program. Micro dwelling unit will be secured through a Housing Agreement which must be registered against the title of the property prior to issuance of the Development Permit. The covenant is to ensure that the units are secured as either non-market or market rental units for 60 years or the life of the building (or whichever is greater).

Micro Dwelling Units are new self-contained units (with private bathrooms and kitchens) which are smaller than 320 square feet and may be relaxed down to 250 square feet and are intended for single occupancy.

General Design Considerations

An application for a Micro Dwelling Unit is a conditional use and requires approval by the Director of Planning or Development Permit Board. In the consideration to allow this use, livability and affordability will be primary goals. These policies and guidelines delineate a set of principles for livability, which include light and ventilation, privacy, and amenity and outdoor space, as well as affordability.

Light and Ventilation

Natural day light and well ventilated spaces are essential to occupant comfort and wellbeing. The provision of good day lighting and proper ventilation is an especially important design consideration for Micro Dwelling Units, due to their small size and limited window area. Maximum exposure to daylight and ventilation and fresh air for all small units is encouraged. The Horizontal Angle of Daylight provisions should be considered.

- (a) A minimum of two operable vents should be placed as far apart as possible, to facilitate good air flow.
- (b) Opportunities for higher ceilings (minimum of 9'6") and reflective light shelves that allow light further into the unit should be considered. When the principal living area, including the kitchen space, is more than 7.6m deep, a strategy to provide natural light to the rear portion of the area must be demonstrated.
- (c) The provision for open residential balconies or sundecks should be considered.

Noise

Good sound separation between units is a key aspect of livability.

- (a) The placement of balconies, windows and their operable vents and their adjacencies must be considered to minimize noise.
- (b) Where casement windows are used, the windows should must in opposite direction to lessen sound transfer between units.

Guidelines Pertaining to Regulations

Internal Design and Facilities

Living/Sleeping Space

Due to small unit size, the principal living area of a Micro Dwelling Unit, may also serve as the main sleeping area. As a result, consideration should be given to ensure the thoughtful design of this area so that it may accommodate a multitude of different functions.

- (a) The minimum dimension of the main living/sleeping space should be 3 metres; enough to accommodate a fold down bed and circulation space and day lighted by a large window.
- (b) The sleeping area may be located in a wall recess away from the main living area, but the space must remain contiguous with the main living area and not be enclosed.
- (c) A sleeping area located in the main living area must include built-in hide-a-beds and fold-down kitchen tables that consider day and night uses of the space.

Bathroom

Consideration should be given to the overall design of the unit with regard to privacy, unit identity, sight lines and the direction of the door swing.

- (a) A complete bathroom must be provided which is equipped with a wash-basin, toilet, and a shower and/or bath.
- (b) Bathrooms must be physically separated from the remainder of the unit by partitions and a door to ensure privacy and to isolate noise and odours.

Kitchen

The ability to cook is an essential component of livability. Each Micro Dwelling must include kitchen that is properly ventilated and includes a sink, ample counter space for food preparation, a stove/oven and a modestly-sized refrigerator with freezer.

- (a) Kitchens must include a fridge and freezer combination with a minimum 12 cubic foot unit with a footprint of 24" x 24" and bulk food storage options.
- (b) The kitchen and dining area should include room for two people to stand or sit side-byside.

Flexibility for Future Unit Reconfiguration

Considerations should be given to the consolidation of building services (i.e., electrical, plumbing, etc.) in order to allow the potential combining of units (conversion to one or two bedrooms) to address future housing need in the area.

Storage, Outdoor and Amenity Space

In Suite Storage Space

Considerations should be given to storage space for micro dwelling units, with preference for in-suite open and closed shelving units and loft areas in addition to the consideration of accessible and secure storage lockers located outside of the unit. Bulk storage is still required (see Administrative Bulletin Bulk Storage - Residential Developments 1997).

Outdoor Space

Access to outdoor space and fresh air are important to health and well-being and will improve the livability of smaller units. The provision of outdoor space, either in the form of private or shared space, based on an aggregate of $4.52m^2$ per unit is required for all Micro Dwelling Units. If physical limitations impact the quality of the outdoor space, less may be required.

Privacy for residents should be considered.

- (a) Usable private outdoor space should be provided for each micro dwelling unit in the form of balconies, decks or patios.
- (b) Usable shared open space should include be provided in the form of shared courtyards, and common roof decks.
- (c) The private open space should have a minimum single horizontal dimension of 1.8 m and a minimum area of 4.5 m2 and should be designed to capture sun and views where possible, as well as to avoid noise and to take account of visual privacy and security.
- (d) Alternatively, a micro dwelling unit that is designed to provide a strong open relationship with the exterior in the form of large operable windows and/or "Juliet" balconies may also be considered. Such operable doors and windows should allow a large amount of area to be open to the exterior, such as casements, sliders, double or single hung types. The amount of openness to the exterior should be large enough to accommodate two adults side-by- side.

Amenity Space

Micro Dwelling Units should include amenity space throughout the building that is accessible to all tenants and includes things such as lounge space, common meeting rooms, etc.

Unit Type and Distribution

A mix of Micro Dwelling Units and larger studio, 1-bedroom and 2-3 bedroom units in a building is encouraged. Flexibility may be given to achieve determined housing objectives for the neighbourhood, such as the need for low-income single housing to replace Single Room Occupancy hotels or flexibility to support project design and viability to allow more 3-bedroom family units within a development.

Affordability

Rents must be below average market rents for studio apartments in the local area, in accordance with the annual Canadian Mortgage and Housing Corporation Rental Housing Market Survey. It should be noted that other targets for affordability may be applied. Rental amounts are to be secured in the Housing Agreement.

Appendix I

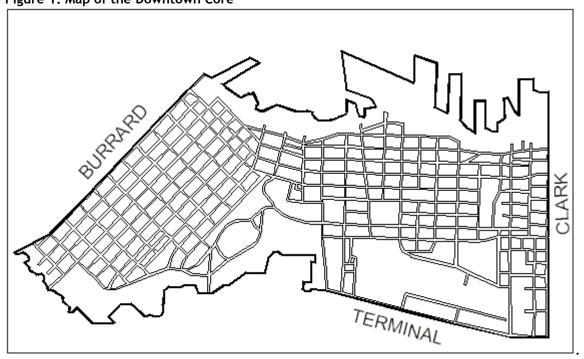
Policies and Guidelines for the Upgrade of Rooms Designated under the Single Room Accommodation (SRA) Bylaw (No. 8733)

Intent

The intent of these guidelines is to provide flexibility to improve livability in rooms designated under the SRA Bylaw, while minimizing unit loss and maintaining affordability. This helps achieve the City's housing objectives of ending homelessness and improving the existing stock for low-income singles.

Application and Intent

These policies and guidelines are to be used in conjunction with the SRA Bylaw (No. 8733) that applies to Vancouver's downtown core - the area bounded on the north by Burrard Inlet, on the west by Burrard Street, on the south by False Creek and on the east by Clark Drive as shown in Figure 1 below. That the By-law applies to the downtown core is recommended for two reasons: first, the City maintains an inventory of the SRA stock in this area (the biannual *Survey of Low-Income Housing in the Downtown Core* done by the Housing Centre); and secondly, the area contains the majority of the city's SRA stock. Figure 1: Map of the Downtown Core



The policies and guidelines for the upgrade of rooms designated under the SRA bylaw are applicable to SRA Permit and development permit applications. Applicants should also refer to the Vancouver Building Bylaw should. An SRA Permit is must be approved prior to the issuance of a development permit.

SRA permits can either be approved by Council or for the following applications, Council delegates approving authority to the Chief Housing Officer:

- the applicant is a provider of social housing;
- the conversion or demolition consists of upgrading a designated room to add bathroom and cooking facilities;
- the designated room will be used as social housing after the conversion or demolition; and
- the upgraded designated room is secured as social housing through a Housing Agreement

As a condition of Development Permit for an upgraded SRA room, the registered owner shall execute a Housing Agreement which must be registered against the title of the property prior to issuance of the Development Permit to secure rents.

An upgraded SRA room includes the addition of a private bathroom and cooking facilities to an existing room intended for single occupancy. Upgraded SRA rooms should not be larger than 250 square feet and will continue to be designated under the SRA bylaw.

In considering applications, Council or the Chief Housing Officer will consider the existing SRO rents, as well as the number of new social housing units that have been built in the area.

General Design Considerations

An application for an upgraded SRA room is a conditional use and requires approval by the Director of Planning or Development Permit Board. In the consideration to allow this use, livability and affordability will be primary goals. These policies and guidelines delineate a set of principles for livability, which include light and ventilation, privacy, amenity space, as well as affordability.

Light and Ventilation

Natural day light and well ventilated spaces are essential to occupant comfort and well-being. The provision of good day lighting and proper ventilation is an especially important design consideration due to the small size of designated SRA rooms. Maximum exposure to daylight and ventilation and fresh air for upgraded SRA rooms is encouraged.

Noise

Improved sound separation between existing rooms to improve livability is encouraged.

Guidelines Pertaining to Regulations

Internal Design and Facilities

Living/Sleeping Space

Due to small room size, the principal living area will likely also serve as the main sleeping area. As a result, consideration should be given to ensure the thoughtful design of this area so that it may accommodate a multitude of different functions.

- 1 The sleeping area may be located in a wall recess away from the main living area, but the space must remain contiguous with the main living area and not be enclosed.
- 2 A sleeping area located in the main living area must include built-in hide-a-beds and folddown kitchen tables that consider day and night uses of the space.

Bathroom

Consideration should be given to the overall design of the unit with regard to privacy, sight lines and the direction of the door swing.

- a) A complete bathroom must be provided which is equipped with a wash-basin, toilet, and a shower and/or bath.
- b) Bathrooms must be physically separated from the remainder of the room by partitions and a door to ensure privacy and to isolate noise and odours.

Cooking Facilities

The ability to cook is an essential component of livability. Each upgraded SRA room must include cooking facilities such as a sink, ample counter space for food preparation, a cook top and a modestly-sized refrigerator with freezer.

(a) The fridge and freezer combination must be a minimum 12 cubic foot unit with a footprint of 24" x 24" and bulk food storage options.

Flexibility for Future Unit Reconfiguration

Considerations should be given to the consolidation of building services (i.e., electrical, plumbing, etc.) in order to allow the potential combining of upgraded rooms (conversion to one or two bedrooms) to address future housing need in the area.

Storage, Outdoor and Amenity Space

In Suite Storage Space

Considerations should be given to storage space for upgraded SRA rooms, with preference for in-suite open and closed shelving units in addition to the consideration of accessible and secure storage lockers located outside of the unit.

Amenity Space

Upgraded SRA rooms should include amenity space throughout the building includes things such as lounge space, common meeting rooms, etc.

Affordability

Targets for affordability will be considered for permit approval. Targets for affordability are as follows:

- (a) 1/3 at the shelter component of income assistance (currently \$375)
- (b) 1/3 at no more than the average SRO rent (as defined by the biennial Survey of Low-Income Housing - currently \$450)
- (c) 1/3 above average SRO rents

As a condition of the SRA permit, Council or the Chief Housing Officer may require a housing agreement to secure rents.

Appendix J

Parking Bylaw (NO. 6059) Text Amendments

Notes:

- Deleted provisions have text struck out and newly inserted provisions are in **bold** text
- An amending bylaw will be prepared generally in accordance with the provisions listed below, subject to change and refinement prior to posting

Section 4 – Off-Street Parking Space Regulations

Amend section 4.12.1(b) as follows:

4.12.1 (b) residential purposes not designated under a heritage designation bylaw or placed on a heritage register and located within the HA-1 (Chinatown), HA-1A (Chinatown South), HA-2 (Gastown), HA-3 (Yaletown) zones or within the Downtown Official Development Plan Sub-Area C2 (Victory Square) zone.

Appendix K

Interim Liquor Policy for the DTES

In 1990 Council approved a moratorium on liquor primary licenses in the DTES, and this policy affirms the moratorium until a comprehensive review is completed. Prior to the completion of the DTES Liquor Policy Review (to be conducted as part of the Citywide Liquor Policy Review), the City does not support the addition of any new liquor licenses, additional seats for existing licenses, or movement of existing seats.

In order to support existing businesses and gain community benefits, the City will consider, on a case by case basis, applications for the licensing of hotel lounges and additions of patios. To support the creation and operation of live performance venues, the City will consider, on a case by case basis, applications for event-based liquor licenses that feature live performance.

Appendix L

Complete List of Engagement Events and Participant Numbers

Event	Date	Attendance
DTES LAPP Committee Meetings (37 meetings)	2012-2014	665
DTES LAPP Sub-Committee Meetings (90 meetings)	2012-2014	890
DTES LAPP Co-Chair Meetings (30 meetings)	2012-2014	185
Raycam CC Outreach	6-Dec-11	10
Strathcona Residents Association/Raycam	17-Jan-12	5
Inner City Neighbourhood Coalition	31-Jan-12	10
Inner City Neighbourhood Coalition	17-Feb-12	1
DTES LAPP Interim Rezoning Policy Workshop	22-Feb-12	23
DTES LAPP Interim Rezoning Policy Workshop	27-Feb-12	31
Inner City Neighbourhood Coalition	28-Feb-12	7
Heritage Vancouver Workshop	26-Apr-12	7
Inner City Neighbourhood Coalition	7-May-12	1
Inner City Neighbourhood Coalition	10-May-12	1
LAPP BBQ Workshop	15-May-12	32
DTES LAPP 'Our Homes' Workshop	12-Jun-12	36
DTES LAPP Cultural Stakeholder Engagement Session 1	28-Jun-12	42
DTES LAPP Business Stakeholder Workshop	5-Jul-12	36
DTES LAPP Our Livelihoods Workshop	10-Jul-12	37
Social & Housing Services Engagement	11-Jul-12	40
RayCam Open House	28-Jul-12	60
Inner City Neighbourhood Coalition	31-Jul-12	1
Powell Street Festival Aug 4+5 2012	5-Aug-12	130
Inner City Neighbourhood Coalition/Raycam	9-Aug-12	8
Inner City Neighbourhood Coalition	28-Aug-12	7
Inner City Neighbourhood Coalition	30-Aug-12	12
Heritage Vancouver Workshop	3-Sept-12	9
DTES LAPP Our Wellbeing Workshop	4-Sep-12	36
DTES Community Survey 2012	6-Sep-12	107
Urban Development Institute and Developer Outreach	13-Sept-12	32
Strathcona Harvest Festival	16-Sep-12	45
LAPP "What We Are Hearing" Outreach	27-Sep-12	140
DTES LAPP "What Are We Hearing" Integration Event	28-Sep-12	150

Inner City Neighbourhood Coalition	4-0ct-12	1
Inner City Neighbourhood Coalition	18-Oct-12	10
Meeting with Educational Institutions	1-Nov-12	22
Ray Cam Community Public Outreach	17-Nov-2012	18
Round Table Prep Workshop	4-Dec-2012	30
Strathcona Residents Association	5-Dec-12	35
Social Impact Assessment Roundtable Session	6-Dec-12	14
Strathcona Residents Association	4-Jan-13	6
LAPP "Our Well-Being" Prep	9-Jan-2013	30
Gastown Residents Association Outreach	9-Jan-2013	23
Cultural Stakeholder Outreach	9-Jan-13	22
Our Livelihoods Roundtable #1	17-Jan-2013	38
Inner City Neighbourhood Coalition	23-Jan-13	11
Our Places Roundtable	29-Jan-13	28
Strathcona Residents Association Workshop	9-Feb-13	33
Our Livelihoods Roundtable #2	13-Feb-13	19
Our Places/Our Homes Roundtable #1	18-Feb-13	34
Our Places/Our Homes Roundtable #2	19-Feb-13	39
LAPP Safety Workshop	5-Mar-13	30
Arts and Culture Outreach	13-Mar-13	49
Gastown BIA	19-Mar-13	6
Food and Beverage Sector Outreach	22-Mar-13	10
Meeting with Educational Institutions	26-Mar-13	24
Follow up with Educational Institutions	10-Apr-13	16
Crosstown Residents Association Outreach	13-Apr-13	18
Joint Roundtable	19-Apr-13	40
Pigeon Park Event Outreach	3-May-13	80
Board of Trade	13-May-13	45
Gastown Historic Area Planning Committee	15-May-13	15
Summer Connect at Union Gospel Mission	21-May-13	25
Vancouver Chinatown Revitalization Committee	17-July-13	15
DTES LAP "What We Are Planning" Event - Japanese Centre	18-July-13	232
DTES LAP "What We Are Planning" Event - Strathcona CC	20-July-13	268
Inner City Neighbourhood Coalition	25-July-13	12
DTES LAP Raycam Outreach Event	30-July-13	3

DTES LAP Woodwards Event	31-July-13	28
DTES LAP Chinatown Event	3-Aug-13	31
Ray Cam Chinese Senior's Outreach Event	7-Aug-13	56
Carnegie Community Centre	8-Aug-2013	52
Strathcona Chinese Senior's Outreach Event	14-Aug-2013	62
Strathcona Built Form Session	7-Sept-2013	13
DEOD Built Form Session	9-Sept-2013	30
Strathcona BIA Board Workshop	10-Sept-2013	12
ICNC Judy McGuire	24-Sept-2013	5
Heritage Vancouver Workshop	30-Oct-2013	14
DNC, BCS	8-Nov-2013	16
Vancouver Heritage Commission	18-Nov-2013	7
Gastown Historic Area Planning Committee	20-Nov-2013	7
Strathcona BIA	17-Dec-2013	10
Chinatown BIA	19-Dec-2013	8
Active Transportation Policy Council	8-Jan-2014	6
Strathcona Residents Association	11-Jan-2014	11
Urban Core Community Workers Association	21-Jan-2014	22
Gastown BIA	21-Jan-2014	14
Vancouver Chinatown Revitalization Committee	21-Jan-2014	15
Inner City Neighbourhood Coalition	22-Jan-2014	15
Powell Street Festival Society & Japanese Language School and Hall	22-Jan-2014	5
Vancouver Chinatown Revitalization Committee	23-Jan-2014	5
Chinese seniors	23-Jan-2014	68
Urban Development Institute	24-Jan-2014	17
UBC Economics Students Association/UBC Learning Exchange	25-Jan-2014	30
Vancouver Economic Commission	29-Jan-2014	7
Learning Session #1 Vancouver Japanese Language Hall and School	30-Jan-2014	18
Learning Session #2 Strathcona Community Centre	1-Feb-2014	23 adults 17 youth
Learning Session #3 Chinese Cultural Centre	4-Feb-2014	24
Learning Session #4 Woodward's	5-Feb-2014	48
Learning Session #5 Carnegie Community Centre	6-Feb-2014	25
Learning Session #6 Ray-Cam Co-operative Centre	8-Feb-2014	30
Chinatown Historic Area Planning Committee	11-Feb-2014	10
Vancouver City Planning Commission	12-Feb-2014	15

APPENDIX L PAGE 4 OF 4

Gastown Residents Group	12-Feb-2014	18
Ray-Cam Family Group	12-Feb-2014	15
Gastown Historic Area Planning Committee	13-Feb-2014	7
Strathcona BIA	20-Feb-2014	50

Appendix M Views of the LAPP Committee and Staff Response

VIEWS OF THE LAPP MEMBERS	RESPONSE BY CITY
1. No mention of Aboriginal Healing and	1. Included in the text
Wellness centre	
2. Intergenerational housing not mentioned	2. Mentioned in Housing chapter and inserted into Place making chapter
3. Lack of treatment on demand, mental	3. Included in the Mental Health and Addictions
health crisis centre	Task Force discussions - actions forthcoming
4. No diagrams of street fronts and neighbourhoods	4. Artist illustrations of built form modeling displayed at public outreach sessions
5. Language of Built Form chapter too	5. Information sessions and 'walkshops' held in
complex and difficult to understand	Strathcona and DEOD to explain built form proposals
6. More space needed for social services	6. Access to space included as a policy
7.60/40 policy on social housing in DEOD generally supported but details and data	7. Housing working group meetings and individual stakeholder meetings to share available details;
needed to establish viability	additional targets and definitions inserted into text
8. 5,000 new social housing units demanded within 10 years to replace SRO stock	8. 4,400 social housing in the DTES targeted over 30 years; senior government partnerships required SRO strategy and Single Room Accommodation By-law amendments proposed to improve conditions and livability, maintain affordability and minimize room loss.
9. Post LAPP Community structure, council or committee requested as a post LAPP arrangement	9. Text amended to recognize many diverse groups and associations; city to work with these to implement the LAP
10. Protection of views of north shore mountains and moderate heights; transition zone to be removed; local serving retail 'high streets' to be included	10. Built form proposals amended to respect views and moderate heights and densities inserted and transition zone removed; local high streets included
11. Concern over housing in Kiwassa next to rail corridor	11. Text amended to ensure future design be in accordance with Urban design guidelines for Kiwassa Post LAPP
12. High tech hub in DEOD is a concern because it could support gentrification	12. High Tech hub changed to include social enterprises, youth and community based components
13. Japantown to be reflected as Powell Street (Japantown) and honouring of Japanese Canadians to be included	13. Text amended to several sections accordingly
14. Control gentrification and displacement	14. Creation of Social Impact management policies for Community based development area, pilot programs and guidelines to be prepared post LAPP
15. Implementation chapter lacks detail and needs to be more specific on several proposals including Good Neighbour Practices, how assets will be maintained and the post LAPP role of the community	15. Additional detail on monitoring and measuring of the implementation process according to SIA indicators and targets included in the text

Appendix N

Social Housing Definition in the Vancouver Development Cost Levy Bylaw (By-law 9755)

"social housing", for the purpose of section 523D(10)(d) of the Vancouver Charter, means:

- (a) housing in which households with incomes below core-need income thresholds occupy at least 30% of the dwelling units,
- (b) rental housing owned by or on behalf of the city, Province of British Columbia, or Canada,
- (c) rental housing owned by a non-profit corporation, or
- (d) housing owned by a non-profit co-operative association,

and where, in respect of subsections (b), (c), and (d), the registered owner or ground lessee of the freehold or leasehold title to the land upon which the housing is situate has granted to the city a section 219 covenant, housing agreement, or other security securing the housing commitments required by the city, on terms and conditions satisfactory to the city, and registered against the freehold or leasehold title with such priority of registration over other liens, charges, and encumbrances as the city may require