


IMPROVING PEDESTRIAN SAFETY AND ACCESSIBILITY



Purpose



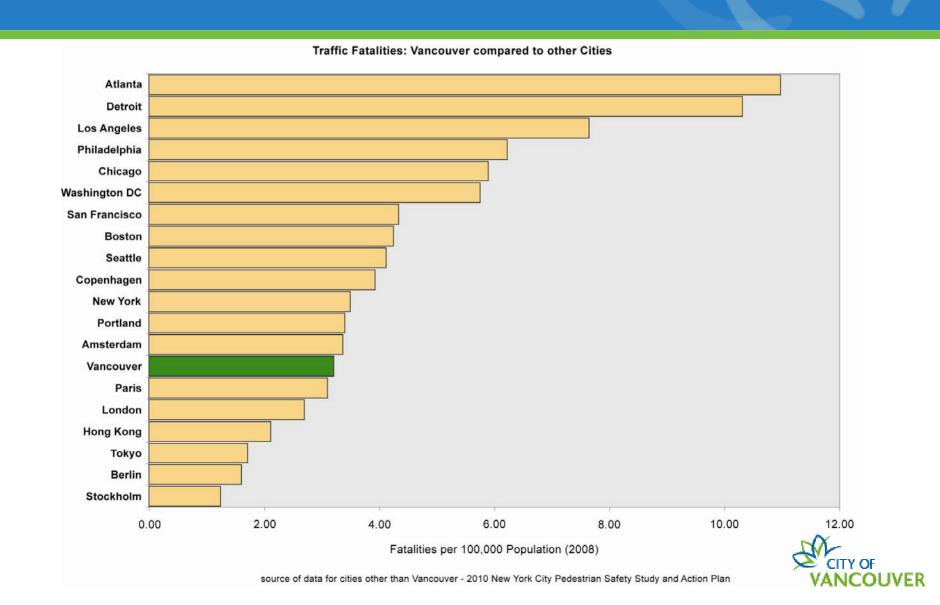
Immediate actions

Medium and long term actions

Strategies for improving pedestrian input into the transportation plan

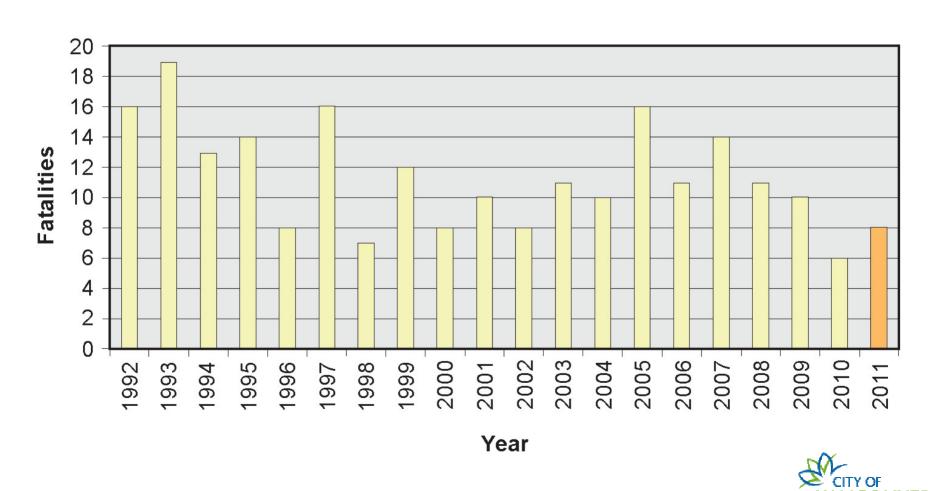


Total Traffic Fatalities Comparison



Pedestrian Fatalities in Vancouver

1992-2011 Pedestrian Fatalities (VPD Data Source)



Top 10 Pedestrian Collision Locations




Top 10 Pedestrian Collision Locations

| | TOP 10 PEDES COLLISION LOC 2005-200 | CATIONS | III Jackson Waller |
|----------------|---|------------------------------------|--------------------|
| | Rank | Location | Number |
| | 1 | Main and Hastings | 32 |
| (| 2 | Broadway and Commercial | 22 |
| 1 | 3 | Burrard and Davie | 20 |
| | 4 | Kingsway and Joyce | 19 |
| Downt Inset | 5 | Kingsway and Victoria | 17 |
| | 6 | Grandview Highway South and Rupert | 17 |
| | 7 | Broadway and Fraser | 15 |
| [®] Q | 8 | Burrard and Georgia | 14 |
| | 9 | Main and Terminal | 14 |
| | 10 | Broadway and Clark | 14 |
| SOME N | | | - Pens |



Immediate actions undertaken by Engineering to improve pedestrian safety and accessibility





Intersection safety cameras

- 45 locations
- 32 cameras installed
- 7 of top 10 pedestrian collision locations






Pedestrian countdown timers

- top 10 pedestrian collision locations this year
- on new signals beginning next year





Speed reader boards

- Oak and 33rd
- near Main and Hastings
- False Creek bridges





Downtown Eastside pedestrian safety study

- pedestrian countdown timers
 - Main and Hastings
 - Pender and Carrall
- speed reader boards
 - Main and Hastings
- increased walk time





Road safety awareness program

- pedestrians cyclists motorists
- education enforcement
- City ICBC VPD
- autumn 2011

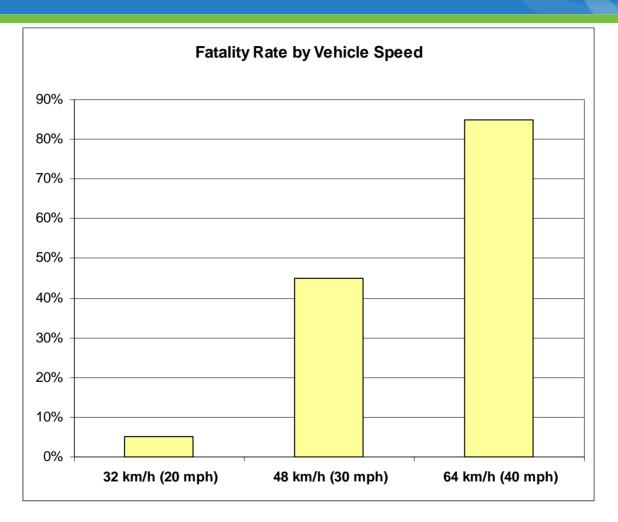




30km/h pedestrian safety zone

- Hastings Abbott to Jackson
- reduces fatalities
- VANDU recommendation
- not supported by VPD





Source: VANDU 2010 Report We're All Pedestrians cited UK Dept of Transportation Report 1997, Killing Speed and Saving Lives






Active transportation advisory committee

Subcommittees include:

- pedestrian
- bicycle
- education/promotion



Medium and Long Term Actions



Pedestrian safety study and action plan

Pedestrian scramble review


Pedestrian conflict analysis model

Accessible pedestrian signals consultation

TransLink MRN sub-regional review



Pedestrian Input Into the Transportation Plan



Event locations

- high foot traffic
- good pedestrian, bicycle and transit access
- advertised in nearby commercial areas



Pedestrian Input Into the Transportation Plan




Foster partnerships

- centre for hip health and mobility
- ubc facebook focus group
- ubc metroquest
- vancouver board of trade



Pedestrian Input Into the Transportation Plan



Engage advisory committees

- persons with disabilities
- seniors
- womens
- stakeholders (50+ members)





IMPROVING PEDESTRIAN SAFETY AND ACCESSIBILITY

