

# CD-1 Rezoning: 618 West 32nd Avenue



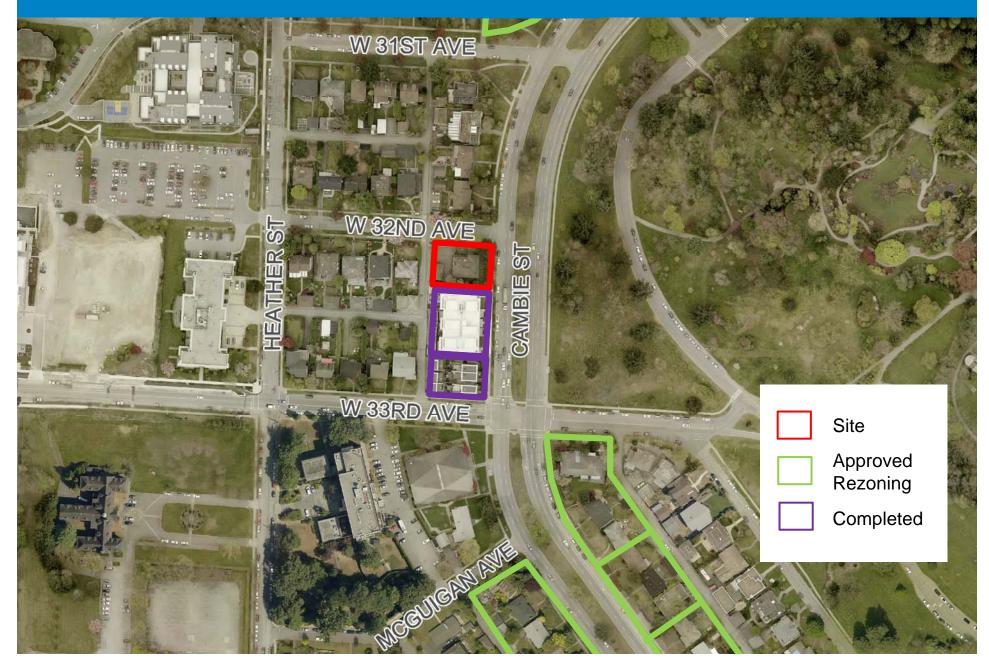
### Site and Context





### Cambie Street / 32nd Avenue – Rezonings





## Proposal





#### 15 Residential Units

- 2 one-bedroom units
- 10 two-bedroom units
- 2 three-bedroom units
- 1 four-bedroom unit

### Parking

- 29 vehicles
- 20 bicycles

### Height

lgnt

#### Density: 2.45 FSR


- 6 storeys
- 21.7 m (71 ft.)

## Policy Context



# Sambie Corridor Plan

- ▶ Approved by Council in 2011
- "Queen Elizabeth" Neighbourhood
- Residential buildings up to 6 storeys
- Suggested density range estimate 1.5 - 2.0 FSR
- ↘ FSR determined by design performance

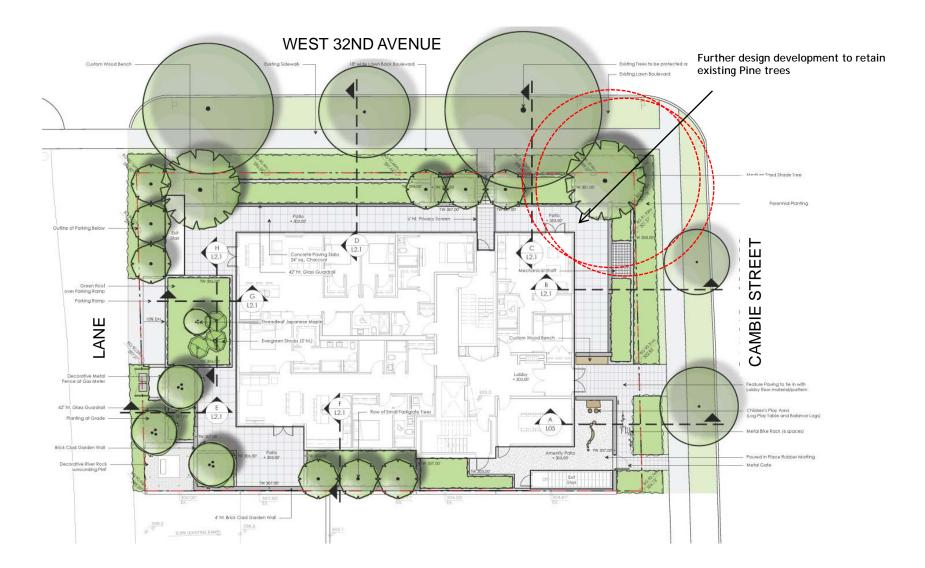




- - ↘ 403 notifications were distributed
  - ↘ 20 people attended the open house
  - ↘ 3 written responses received
- ▶ Feedback from 3 written responses
  - Concern regarding proposed height and density, impaired views and construction noise; Preference for more density and more units, with less car parking spaces; Desire for tree retention

### Landscape Plan





# Conclusion





Aerial view from 32<sup>nd</sup> Avenue looking southeast