Next Community Plans

Terms of Reference

- + Grandview-Woodland
- + West End

+ Marpole

PLANNING TRANSPORTATION & ENVIRONMENT COMMITTEE MEETING

March 28, 2012

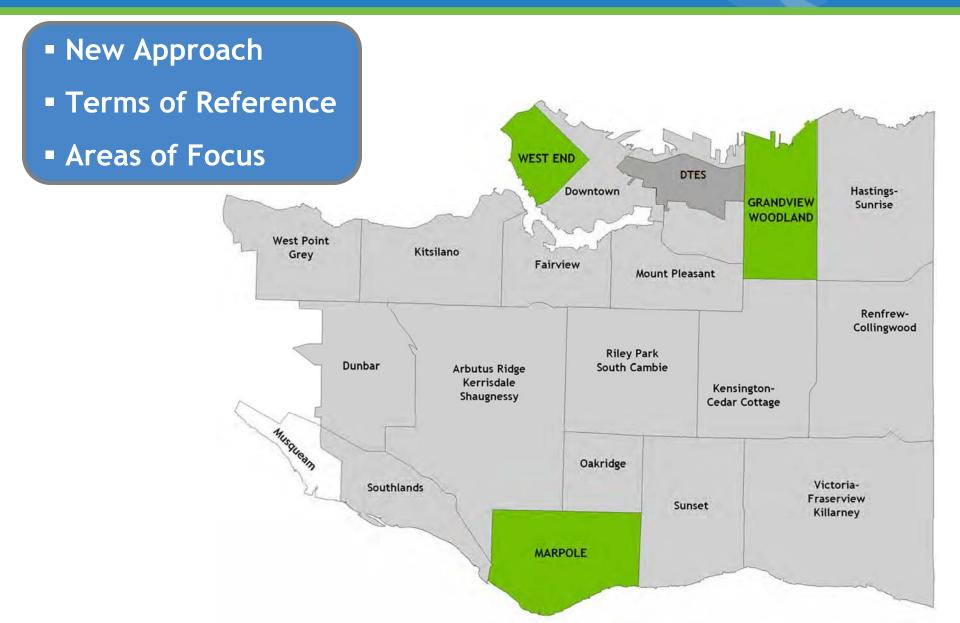








Next Community Plans







Addressing Global, Regional & City-wide challenges

- Neighbourhood responsibility to help address challenges
- Alignment with regional and citywide policies
- Unique responses city of diverse neighbourhoods



Shaping development and setting public amenity priorities

 Clear but flexible guidance to shape future development

2

- Focus on geographical areas of change
- Rigorous assessment of amenity needs
- Prioritized amenity provision based on funding availability, City mandate

Enhancing and diversifying public engagement

- New tools and technologies e.g. online forums - social media, smartphone platforms
- More 'engaging' events e.g. UBC 'Sim-City' interactive modelling
- Strong partnerships academics, nonprofits, government agencies
- Focused outreach to underrepresented populations - e.g. youth, Urban Aboriginals, newcomers

Quicker, more flexible processes

- Maintain broad scope but vary depth focus on key issues in each community
- Timeline reduced from 36 months to 18-21 months
- Action while Planning e.g. streets-toparks, social enterprise, food security



What's in the Terms of Reference?

General

- + Guiding Principles
- + Products
- + Timeline
- + Participant Roles
- + Measures of Success

Neighbourhoodspecific

- + Community snapshot
- + Key aspects of focus
- + Sub-areas
- + Neighbourhoodspecific engagement



Grandview-Woodland - Snapshot



Diverse, independent, engaged community

 1991-2011 - population declined 2.7% (citywide growth 27.9%)

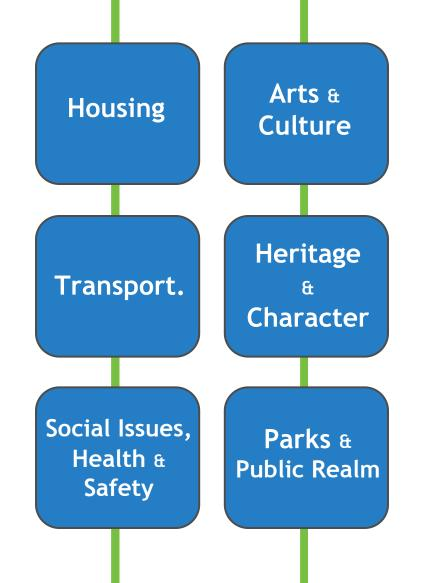
 10% Aboriginal (citywide 2%)

 57% Buildings constructed pre-1946

35% Low-income



Grandview-Woodland - Areas of Focus









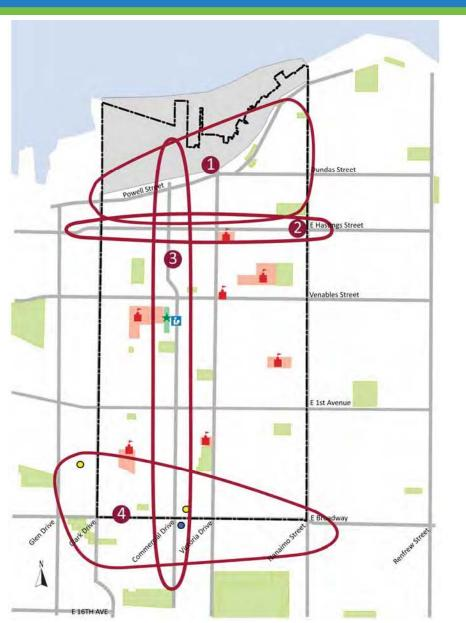








Grandview-Woodland - Sub-Areas







Hastings Street



Commercial Drive





Marpole - Snapshot

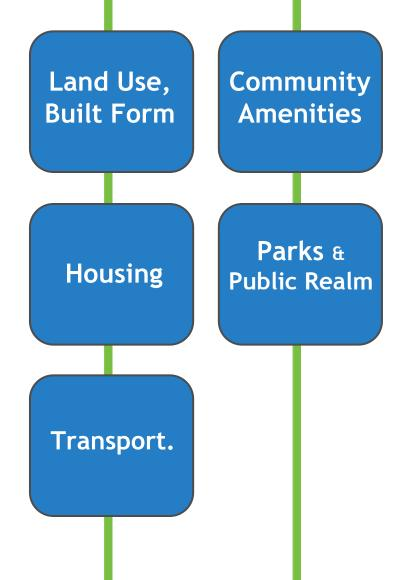


Established community facing new development pressures


- 1991-2011: 22%
 population increase
- 1300 Residential units approved since 2011
- 41% Chinese mother tongue (city-wide 25%)
- 13% Recent immigrant (<5 years) (city-wide 7.5%)



Marpole - Areas of Focus







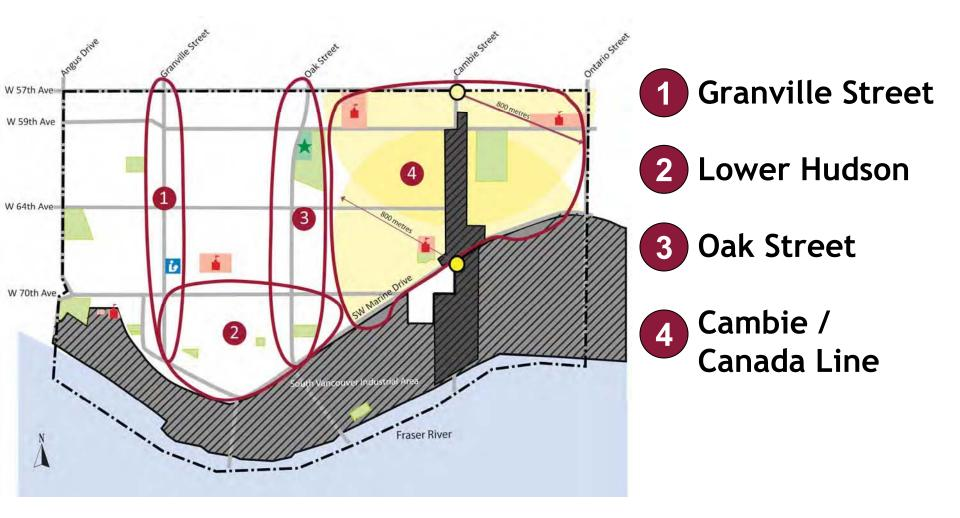








Marpole - Sub-Areas





West End - Snapshot

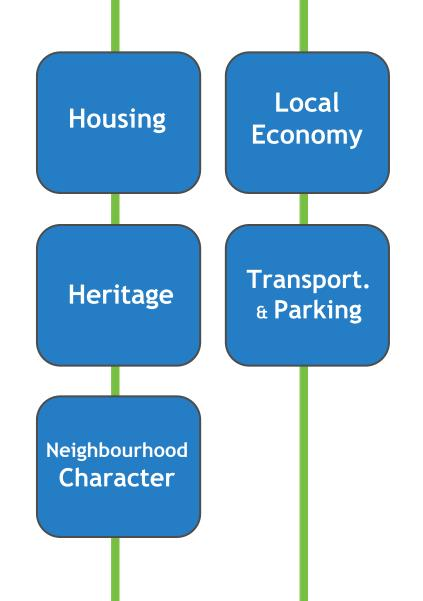


Vibrant, denselypopulated community

- 49% Young adults (city-wide 34%)
- 81% Dwellings are rental (city-wide 52%)
- 40% Residents walk to work (city-wide 12%)



West End - Areas of Focus







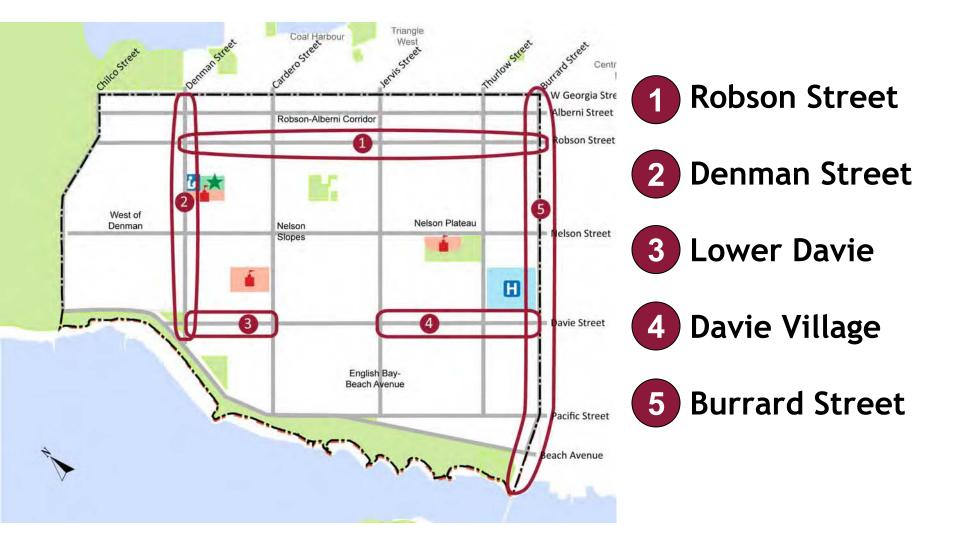








West End - Sub-Areas





thank you.